2018 - 2023 CFP and TIP PC Public Hearing Page 1 of 137



## **Planning & Development Services**

1800 Continental Place • Mount Vernon, Washington 98273 office 360-416-1320 • pds@co.skagit.wa.us • www.skagitcounty.net/planning

## **Staff Report**

From:	Stacie Pratschner, AICP
	Senior Planner
Re:	2018-2023 Capital Facilities Plan and Transportation Improvement Program
Date:	August 31, 2017

### Contents

Summary	1
Background	1
Proposal	2
Analysis and Consistency	2
Findings and Conclusions	3
Recommendation	3
Process	3-4

### Summary

The proposal updates the Capital Facilities Plan (CFP) and related documents (**Attachment 1**), which the County typically updates every year. Older versions of the plan are available on the proposal website. The proposal incorporates by reference the County's updated Transportation Improvement Program (TIP), which is being proposed simultaneously as part of the same process (**Attachment 2**). The TIP helps fulfill the County's GMA requirement for transportation planning.

### Background

Goal 12 of the Washington State Growth Management Act (GMA) provides that the County must "ensure that those public facilities and services necessary to support development shall be adequate to serve the development at the time the development is available for occupancy and use without decreasing current service levels below locally established minimum standards." That goal is implemented in Skagit County planning documents in a variety of ways, including Skagit County Code Chapter 14.28, Concurrency, and through this proposal, an update of the Capital Facilities Plan.

The introductory chapter of the proposal provides background information on what the GMA requires of the County for capital facilities planning, and how it is implemented in the Comprehensive Plan. The CFP

document has two main parts: (1) county-owned or operated capital facilities, and (2) special purpose district capital facilities.

**County-owned or operated capital facilities.** The County's plan combines both an inventory of the County's existing capital facilities and the required six-year financing plan for fulfilling unmet needs. The County's transportation financing plan is a separate document called the Transportation Improvement Program (TIP), which is incorporated into the CFP by reference.

**Special purpose district capital facilities.** The second half of the proposal includes the aggregated information from the various special purpose districts throughout the County that provide services necessary for development (fire, water, sewer, etc.). The County does not have authority to manage or approve those inventories or plans, but the GMA requires that the County, in its role as a regional government, both acquire and present that information for use by the various special purpose districts in coordinating their own planning.

### Proposal

### **Plan Updates**

The Department has provided a track-changes version of the new plan on the webpage for comparison to last year's plan. The changes are largely updates to the projects and values contained in last year's plan.

### **Analysis and Consistency**

The statute requires a jurisdiction's Capital Facilities Plan to include the following elements: (a) an inventory of existing capital facilities; (b) a forecast of future needs for those facilities [including] (c) the proposed locations and capacities of expanded or new capital facilities; (d) at least a six-year financing plan using projected funding capacities and clearly identified sources of public money; and (e) a requirement to reassess the land use element.<sup>1</sup> The introductory text of the plan itself, starting on page 5, explains the statutory requirements in significant depth and explains how the plan fulfills those requirements.

The proposal amends the Comprehensive Plan to update both the required capital facilities inventory and the six-year financing plan. The capital facilities planning policies in Comprehensive Plan Chapter 10 remain the same. This year's updated document helps continue the County's compliance with the Growth Management Act for capital facilities planning.

<sup>&</sup>lt;sup>1</sup> RCW 36.70A.070(3).

### **Findings of Fact**

- 1. Compliance with the State Environmental Policy Act (Chapter 97-11 WAC and SCC Title 16):
  - Staff prepared an environmental checklist for the proposed CFP and TIP revisions, dated August 22, 2017.
  - The SEPA official issued a threshold Determination of Non-Significance (DNS) on August 31, 2017.
  - No agency or public comments have been received as of the writing of this report. Any comments received prior to the close of the comment period will be presented to the Planning Commission at the scheduled public hearing.

## Conclusions – The proposed code amendment will meet local and State SEPA requirements at the conclusion of the comment period on September 21, 2017.

- 2. Procedural Compliance with the Growth Management Act (RCW 36.70A.106):
  - The County requested review from the Department of Commerce on August 31, 2017.
  - The County must obtain approval from the Department of Commerce prior to adoption by the Board of County Commissioners.
  - Staff will file the ordinance with the Department of Commerce within 10 days of the County Commission's action.

## Conclusions – The proposed code amendment will meet the Growth Management Act requirements.

- 3. Public Notice and Comments
  - The County will publish a Notice of Application, Public Comment, and SEPA threshold determination in the Skagit Valley Herald on September 2, 2017.
  - The County posted the staff report, public notice, and threshold determination on the County website on August 31, 2017.
  - No agency or public comments have been received as of the writing of this staff report. Any comments received prior to the close of the comment period will be presented to the Planning Commission at the scheduled public hearing.

#### *Conclusions – The County has met the public noticing requirements per SCC 14.08.070.*

#### Recommendation

The Department recommends that the Planning Commission issues a recommendation to adopt this updated Capital Facilities Plan and the Transportation Improvement Program, and that the Board of County Commissioners adopts the plan and program.

#### **Public Comment**

The proposal will receive at least one public hearing and written comment period before the Planning Commission, consistent with the process for adoption of plans and land use regulations in SCC Chapter

2018 - 2023 CFP and TIP PC Public Hearing Page 4 of 137

14.08. The Board of County Commissioners must approve the final adoption. Information on how to comment is contained in the Notice of Availability document on the project website.

#### **For More Information**

Please visit the project website at www.skagitcounty.net/cfp.

#### Attachment List:

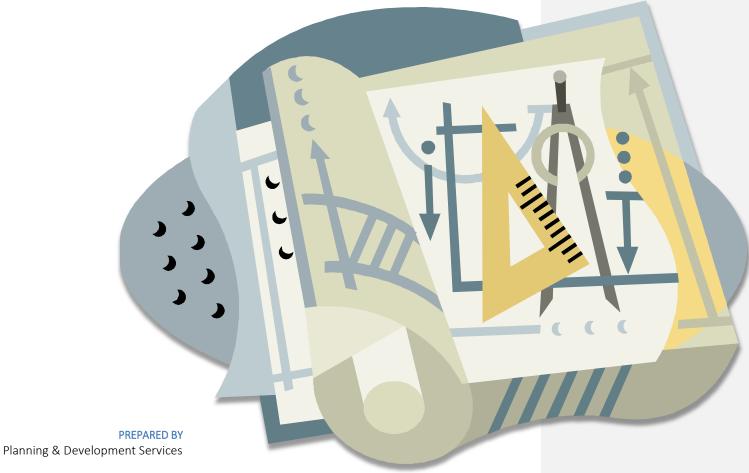
- 1. Draft 2018 to 2023 Capital Facilities Plan
- 2. Draft 2018 to 2023 Transportation Improvement Plan



# 20172018-20222023 Capital Facilities Plan

## ATTACHMENT 1

a technical appendix of the Comprehensive Plan



ADOPTED \_\_/\_/2017 BY THE Board of County Commissioners through Ordinance O2017\_\_\_\_

> AVAILABLE ON THE WEB AT www.skagitcounty.net/cfp



About this Document

- Contents
- <u>County-Operated</u>
   <u>Capital</u>
   <u>FacilitiesCounty Operated Capital</u>
   <u>FacilitiesCounty Operated Capital</u>
   <u>Facilities</u>
- Non-County Capital Facilities
- Dike and Drainage Districts
- Fire Districts
- Error! Not a valid result for table.Error! <u>Not a valid result for</u> table.School Districts
- Miscellaneous Services
- Public Sewer Providers
- Public Water Providers
- Bayview Ridge UGA
- <u>Revenue & Capacity</u>
   <u>AnalysisRevenue &</u>
   <u>Capacity</u>
   <u>Analysis</u>Revenue &
   <u>Capacity Analysis</u>

## Contents

About this Document	
Geographic Scope	<u>3</u> 5
Goals and Policies	<u>3</u> 5
County-Operated Capital Facilities	
Contents	<u>5</u> 7
Overview	<u>6</u> 8
General Government	<u>7</u> 9
Parks, Trails, and Recreation	. <u>25</u> 19
Sewer System	<u>22</u>
Solid Waste	<b>21</b> 25
Stormwater Management	
Transportation	
	. <u>41</u> 52
Non-County Capital Facilities Overview	4636
Dike and Drainage Districts	
Fire Districts	
School Districts	
Miscellaneous Services	
Public Sewer Providers	
Public Water Providers	
	. <u>71</u> 56
Bayview Ridge UGA Overview	7360
County-Operated Capital Facilities	
Non-County Capital Facilities	
	. <u>75</u> 02
Revenue & Capacity Analysis Overview	<b>85</b> 70
Assumptions	
Conclusion	. <u>86</u> 73

### Tables

Table 1. Selected County functions and their service areas
Table 2. County employment counts (July)
Table 3. District and Superior Courts statistics
Table 4. Summary of school district capacities and needs
Table 5. Public water providers <u>72</u> 59
Table 6. Water demand standards <u>78</u> 65
Table 7. Wastewater flow standards <u>80</u> 67
Table 8. Wastewater flow projections <u>80</u> 67



About this Document

Contents

<u>County-Operated</u>
 <u>Capital</u>
 <u>FacilitiesCounty Operated Capital</u>
 <u>FacilitiesCounty Operated Capital
 Facilities
 </u>

- Non-County Capital Facilities
- Dike and Drainage Districts
- Fire Districts
- <u>Error! Not a valid</u>
   <u>result for table.Error!</u>
   <u>Not a valid result for</u>
   <u>table.School Districts</u>
- Miscellaneous Services
- Public Sewer Providers
- Public Water Providers
- Bayview Ridge UGA
- <u>Revenue & Capacity</u>
   <u>AnalysisRevenue &</u>
   <u>Capacity</u>
   <u>Analysis</u>Revenue &
   <u>Capacity</u> Analysis

## About this Document

This document is a technical appendix to the Skagit County Comprehensive Plan. The Comprehensive Plan's Capital Facilities Element (Chapter 10) contains narrative explanations of capital facilities planning and the County's capital facilities planning goals and policies. Much of that text was moved from this annually updated document into the main body of the Comprehensive Plan <u>during</u> <u>the</u> 2016 Update.

Upon final adoption, this document will be reformatted to integrate with the Comprehensive Plan.

### Geographic Scope

This CFP addresses capital facilities planning within unincorporated areas of the County, but outside of the cities' Urban Growth Areas (UGAs). Pat Dugan, a writer for MRSC's Planning Advisor column, suggests the following:

Ideally, there should be one CFP plan for both a city and its affiliated urban growth areas. Since the GMA encourages cities to absorb adjacent UGAs, this CFP should be part of the city's comprehensive plan. This city CFP should include transportation, with the UGA portion of the transportation system planned in close consultation with the county public works department, who would remain responsible for roads and streets in the UGA until it is incorporated. Fortunately, there are many jurisdictions that have recognized the need for consistent CFP planning between a city and its UGA, and agreements have been made between cities and counties to allow the cities to prepare the CFPs for UGAs in consultation with the county. This should be considered the "best practice."<sup>1</sup>

Because Bayview Ridge is a non-municipal UGA, the County is solely responsible for <u>its</u> land use and capital facilities planning.

### Goals and Policies

Chapter 10 of the Skagit County Comprehensive Plan includes capital facilities planning goals and policies. The County usually does not update these policies in each CFP update.



About this Document

- Contents
- <u>County-Operated</u>
   <u>Capital</u>
   <u>FacilitiesCounty Operated Capital</u>
   <u>FacilitiesCounty Operated Capital</u>
   <u>Facilities</u>
- Non-County Capital Facilities
- Dike and Drainage Districts
- Fire Districts
- Error! Not a valid result for table.Error! <u>Not a valid result for</u> <u>table.School Districts</u>
- Miscellaneous Services
- Public Sewer Providers
- Public Water Providers
- Bayview Ridge UGA
- <u>Revenue & Capacity</u>
   <u>AnalysisRevenue &</u>
   <u>Capacity</u>
   <u>Analysis</u>Revenue &
   <u>Capacity Analysis</u>

### Relationship Between the CFP and TIP

Because the County's Transportation Technical Appendix includes an inventory, and the six-year Transportation Improvement Program ("TIP"), incorporated by reference, includes a financing plan, roads and non-motorized transportation (trail) projects that are included in those plans need not appear in the text of this CFP. Accordingly, trail projects other than those contained wholly within a park must be included in the TIP.

### LOS and Facilities Necessary for Development

GMA provides that a CFP must include each of the following:

- Explicit statements about which of the included public facilities are determined necessary for development. A facility *should* be identified as necessary for development if the need for the new facility is related to the impacts of development. A facility *must* be identified as necessary for development if the county imposes an impact fee as a funding strategy.<sup>2</sup>
- Clearly identified minimum Level of Service standards (not just guidelines or criteria) for all facilities determined necessary for development. Counties and cities are not required to set level of service standards for facilities that are not necessary for development.<sup>3</sup>
- For each of the facilities designated as necessary to support development, either a 'concurrency mechanism' or an 'adequacy mechanism' to trigger appropriate reassessment if service falls below the baseline minimum standard. Transportation facilities are the only facilities required to have a concurrency mechanism, although a local government may choose to adopt a concurrency mechanism for other facilities.<sup>4</sup>

#### NOTES

- <sup>1</sup> Pat Dugan, "Third Promise of GMA Revisited: the New Urban Growth Area Guidebook," MRSC *Planning Advisor*, August 2013.
- <sup>2</sup> WAC 365-196-415(5)(a).
- <sup>3</sup> WAC 365-196-415(2)(b)(ii)(C).
- <sup>4</sup> Jody L. McVittie v. Snohomish County, CPSGMHB Case No. 01-3-0002), Final Decision and Order, July 25, 2001.



County-Operated Capital Facilities

- 🏷 Contents
- Contents
- <u>County-Operated</u>
   <u>Capital</u>
   <u>FacilitiesCounty <u>Operated Capital</u>
   <u>FacilitiesCounty Operated Capital</u>
   Facilities
  </u>
- Non-County Capital Facilities
- Dike and Drainage Districts
- Fire Districts
- Error! Not a valid result for table.Error! <u>Not a valid result for</u> <u>table.School Districts</u>
- Miscellaneous Services
- Public Sewer Providers
- Public Water Providers
- Bayview Ridge UGA
- <u>Revenue & Capacity</u>
   <u>AnalysisRevenue &</u>
   <u>Capacity</u>
   <u>Analysis</u>Revenue &
   <u>Capacity Analysis</u>

# **County-Operated Capital Facilities**

### Contents

In this section, the County's own capital facilities are organized into the following groups:

- General Government
- Community Services
- Law and Justice
- Parks, Trails, and Recreation (including Fairgrounds)
- <u>Sewer System</u>
- Solid Waste
- Stormwater Management
- Transportation

Many services for residents of unincorporated Skagit County are provided by special purpose districts. Capital facilities owned by those service providers are discussed in the next section, <u>Non-County Capital Facilities</u>.

Formatted: Hyperlink

Formatted: Hyperlink



County-Operated Capital Facilities

🏷 Overview

- Contents
- <u>County-Operated</u>
   <u>Capital</u>
   <u>FacilitiesCounty Operated Capital</u>
   <u>FacilitiesCounty Operated Capital</u>
   Facilities
- Non-County Capital Facilities
- Dike and Drainage Districts
- Fire Districts
- Error! Not a valid result for table.Error! Not a valid result for table.School Districts
- Miscellaneous Services
- Public Sewer Providers
- Public Water Providers
- Bayview Ridge UGA
- <u>Revenue & Capacity</u>
   <u>AnalysisRevenue &</u>
   <u>Capacity</u>
   <u>Analysis</u>Revenue &
   <u>Capacity Analysis</u>

### Overview

Nearly all of Skagit County's functions serve both <u>the</u> incorporated or unincorporated populations of Skagit County in one way or another. Accordingly, the capital facilities that support those functions serve the County as a whole. For example, County Public Works builds and maintains roads only in unincorporated areas, but those roads are used by residents of both incorporated and unincorporated areas.

#### Table 1. Selected County functions and their service areas

County Function	Service Area			
Auditor, Assessor, Treasurer	Countywide			
Community Services	Countywide			
Law Enforcement (Sheriff)	Unincorporated areas			
Jail	Countywide			
Prosecutor & Public Defense	Split (some functions countywide)			
District Courts	Unincorporated plus some cities			
Superior Courts	Countywide			
Parks, Trails, Recreation	Countywide			
Permitting	Unincorporated areas			
Land Use Planning	Split (some functions countywide)			
Solid Waste	Countywide			
Surface Water Management	Drainage Utility service area			
Transportation (Roads and Ferry)	Unincorporated areas			



County-Operated Capital Facilities & General Government

- Contents
- <u>County-Operated</u>
   <u>Capital</u>
   <u>FacilitiesCounty-</u>
   <u>Operated Capital</u>
   <u>Facilities</u>County <u>Operated Capital</u>
   Facilities
- Non-County Capital Facilities
- Dike and Drainage Districts
- Fire Districts
- <u>Error! Not a valid</u> <u>result for table.Error!</u> <u>Not a valid result for</u> <u>table.School Districts</u>
- Miscellaneous Services
- Public Sewer Providers
- Public Water Providers
- Bayview Ridge UGA
- <u>Revenue & Capacity</u>
   <u>AnalysisRevenue &</u>
   <u>Capacity</u>
   <u>Analysis</u>Revenue &
   <u>Capacity Analysis</u>

## General Government

This section consists largely of office buildings that are reconfigurable to serve a variety of needs, and support buildings like the data center. This office space is mostly fungible in order to and can be traded or reallocated among departments as necessary to accomplish necessary tasks. Single function facilities, like the solid waste stations or road shop, are included in later sections.

<u>HKP Architects</u><u>The Department of Facilities Managements completed a</u> reviewed <u>of</u> all general government County facilities <u>in 2016 for a</u> to complete an update to the April 2006 facilities needs analysis with a focus on development of the law and justice campus in downtown Mount Vernon. The County has incorporated the results of that analysis in this update of the CFP.

The charts that follow this section have been modified slightly from previous CFPs. The Facilities Inventory Chart is nearly identical, although nowChart now identifies the next six years of known maintenance needs in the last column. The Proposed Projects & Financing Chart has been was-replaced by the Master Planning Chart, and which includes now includes projects and needs under consideration. No property sales are planned in the near future.

### Space Planning Goals

Skagit County has two central goals for general government space planning:

#### Goal 1: Eliminate Leased Office Space

With eExpansion of 1800 Continental Place, purchase of 1700 College Way, and the subsequent economic downturn and reduction in force, Skagit-County offices to buildings on Continental Place and College Way has almost completely eliminated the need for leased office space. Construction of the Community Justice Center and planned repurposing of the old jail has also promulgated will provide additional space needed space for this goal.

#### Goal 2: Consolidate Operations into Two Campuses

A larger facilities goal is to consolidate general government operations into two campuses: the downtown (Law and Justice) campus and the Continental Place campus. The downtown campus is intended for offices and activities that support law and justice functions. The Continental Place / College Way campus is easily accessible to the public and provides greater flexibility for future County requirements.



County-Operated Capital Facilities

- Contents
- <u>County-Operated</u>
   <u>Capital</u>
   <u>FacilitiesCounty-</u>
   <u>Operated Capital</u>
   <u>FacilitiesCounty-</u>
   Operated Capital
   Facilities
- Non-County Capital Facilities
- Dike and Drainage Districts
- Fire Districts
- <u>Error! Not a valid</u>
   <u>result for table.Error!</u>
   <u>Not a valid result for</u>
   <u>table.School Districts</u>
- Miscellaneous Services
- Public Sewer Providers
- Public Water Providers
- Bayview Ridge UGA
- <u>Revenue & Capacity</u>
   <u>AnalysisRevenue &</u>
   <u>Capacity</u>
   <u>Analysis</u>Revenue &
   <u>Capacity Analysis</u>

Further opportunities to implement these goals will arise when the new jail is constructed.

### Energy Use Analysis Efficiency

Over the past several years, Skagit County has analyzed electricity and fuel use at almost all county facilities. Skagit County was a participant in, and sponsor of, the nine member shared Resource Conservation Manager Program through the Skagit Council of Governments from 2009–2011. After the program's conclusion, Skagit County started its own Resource Conservation Manager program with the Port of Skagit as a partner. The RCM program yielded Facility Action Plans with proposed energy efficiency measures for seven county buildings. Those efficiency measures are generally low cost or no cost measures that do not qualify as capital facilities or improvements. Skagit County completed a fourth phase of energy use and comfort enhancements in 2017 with the addition of a variable refrigerant flow (VRF) system in the Administration Building, which previously had no air conditioning. The County is now monitoring operation and performance of four building HVAC systems, with plans to phase out stand-alone HVAC controllers in the larger energy consuming buildings.<sup>7</sup> This will enable<del>enabling</del> more efficient control and identification of building environmental <del>anomalies.</del>

### Facilities Facilities Inventory

OO = a building the County owns and occupies; LH = a building the County leases; OL = a building the County owns but leases to others.

							Needed Capital Improvements (through 2026)
Ada Bean Building	<del>1730 Continental</del> <del>Place, Mount Vernon</del>	<del>00</del>	<del>1984</del>	4 <del>26,250</del>	<del>2,525</del>	Parks and Recreation	
Administration Building	700 S. 2nd Street, Mount Vernon	00	<del>1977</del>	<del>13,335,300</del>	<del>57,240</del>	Auditor, Assessor, Facilities Management, Prosecuting Attorney, Public Health, Records Management, Treasurer	Cooling and outside air
Technology Center	<del>1700 E. College Way,</del> <del>Mount Vernon</del>	00	<del>1992</del>	<del>1,610,600</del>	<del>10,554</del>	Information Services and GIS	None
Commissioners Administrative Building	<del>1800 Continental</del> <del>Place, Mount Vernon</del>	00	<del>1983</del>	<del>6,767,825</del>	<del>46,491</del>	Commissioners, Facilities Management, Fire Marshal, HR/Risk, Planning, Public Works,	None
Salvation Army Building	<del>1101 E. College Way,</del> Mount Vernon	00	<del>1985</del>	<del>770,375</del>	<del>12,978</del>	Records Management Storage, Surplus Storage	None

# 2018 - 2023 CFP and TIP COPC Public Hearing Rege 13 of 137

SKA has

Solution and the solution of t	Common Name	Location	<del>Own</del>	<del>Built</del>	<del>Value (\$)</del>	<del>Sq Ft</del>	Uses	Needed Capital Improvements (through 2026)
WASHINGTOT	Support Facilities							
Capital Facilities Plan	<del>Parks Maintenance</del> <del>Building</del>	<del>690 County Shop Ln,</del> <del>Burlington</del>	<del>00</del>	<del>1998</del>	4 <del>32,000</del>	<del>5,119</del>	Parks Maintenance	None
2018-2023	<del>Data Center</del>	<del>2911 E College Way,</del> <del>Mount Vernon</del>	<del>00</del>	<del>2008</del>	<del>1,256,400</del>	<del>2,184</del>	Information Services Data Center	None
County-Operated Capital Facilities	Records Management Storage	<del>11768 Westar Lane</del> Unit B, Burlington	<del>LH</del>	NA	NA	<del>1,837</del>	Records Management Storage	Records management is scheduled for consolidation
🏷 General Government	Skagit 911 Center	<del>2911 E. College Way,</del> <del>Mount Vernon</del>	<del>00</del>	<del>1998</del>	<del>1,282,310</del>	<del>9,824</del>	Split between DEM/EOC and leased to Skagit 911	None
Contents	Community Services					θ		
<ul> <li><u>County-Operated</u></li> <li>Capital</li> </ul>	<del>Behavioral Crisis Triage</del> <del>Center</del>	<del>201 Lila Lane,</del> <del>Burlington</del>	<del>OL</del>	<del>1988</del>	<del>895,700</del>	4 <u>,820</u>	<del>16-bed facility for detox and stabilization</del>	None
Facilities <del>County_</del> Operated Capital FacilitiesCounty- Operated Capital	<del>Ted W. Anderson East</del> <del>County Resource</del> <del>Center</del>	<del>45770 Main Street,</del> <del>Concrete</del>	<del>00/</del> <del>OL</del>	<del>2003</del>	<del>572,000</del>	4,421	Community Services and lease to Community Action, Chamber of Commerce, and Upper Skagit Library District	None
Facilities Non-County Capital	Concrete Senior Center	4 <del>5821 Railroad Ave,</del> <del>Concrete</del>	<del>00</del>	<del>1974</del>	<del>435,500</del>	<del>2,339</del>	Skagit County Community Services	None
Facilities	Mount Vernon Senior	1401 Cleveland Street,	00		<del>201,230</del>	<del>8,275</del>	Skagit County Community	None
<ul> <li>Dike and Drainage Districts</li> </ul>	Center Law-&-Justice	Mount Vernon				θ	<del>Services</del>	
Fire Districts	Courthouse Annex	<del>605 S. 3<sup>rd</sup> Street,</del> <del>Mount Vernon</del>	<del>00</del>	<del>1965</del>	<del>2,309,300</del>	<del>13,612</del>	Juvenile Detention, Prosecuting Attorney Criminal Division	None
<ul> <li>Error! Not a valid result for table.Error! Not a valid result for table.School Districts</li> </ul>	Courthouse	<del>205 Kincaid, Mount</del> <del>Vernon</del>	00	<del>1923</del>	<del>9,109,600</del>	<del>35,758</del>	Superior Court, Clerk, Assigned Counsel, Probation, Juvenile Public Defender, Law Library	Additional Courtroom needed
<ul> <li>Miscellaneous</li> <li>Services</li> </ul>	Coroner's Office	<del>116 South 11th Street,</del> <del>Mount Vernon</del>	<del>LH</del>	NA	NA	<del>1,058</del>	Coroner's Office	None
<ul> <li>Public Sewer</li> <li>Providers</li> </ul>	Office of Juvenile Court	<del>611 S. 2nd St, Mount</del> <del>Vernon</del>	£Η	NA	NA	<del>5,150</del>	Offices of Juvenile Probation and Court Services (609, 611, 613)	None
<ul> <li>Public Water</li> </ul>	Prosecutor Family Support Division	<del>208 E. Blackburn, Ste</del> # <del>203, Mount Vernon</del>	<del>LH</del>	NA	NA	<del>1,660</del>	Prosecutor Family Support Division	None
Providers Bayview Ridge UGA	Larry E. Moller Public Safety Building	<del>600 S. 3rd Street,</del> <del>Mount Vernon</del>	<del>00</del>	<del>1983</del>	<del>25,018,600</del>	<del>68,871</del>	Jail, Sheriff, and District Court	Repurpose jail after operations relocate to new facility in summer
<ul> <li><u>Revenue &amp; Capacity</u></li> <li><u>AnalysisRevenue &amp;</u></li> <li><u>Capacity</u></li> <li><u>Analysis</u>Revenue &amp;</li> </ul>								of 2017; portion of existing jail to be repurposed for expansion of Sheriff, District Court, and other departments
Capacity Analysis	Public Defender	<del>121 Broadway, Mount</del> <del>Vernon</del>	00	<del>1978</del>	<del>529,200</del>	4,128	Public Defender	New building

2018 - 2023 CFP and TIP



# Capital Facilities Plan 2018-2023

County-Operated Capital Facilities

- 🏷 General Government
- Contents
- <u>County-Operated</u>
   <u>Capital</u>
   <u>FacilitiesCounty-</u>
   <u>Operated Capital</u>
   <u>FacilitiesCounty-</u>
   <u>Operated Capital</u>
   <u>Facilities</u>
- Non-County Capital Facilities
  - Dike and Drainage Districts
  - Fire Districts
- Error! Not a valid
   result for table.Error!
   Not a valid result for
   table.School Districts
- Miscellaneous Services
- Public Sewer Providers
- Public Water Providers
- Bayview Ridge UGA
- <u>Revenue & Capacity</u>
   <u>AnalysisRevenue &</u>
   <u>Capacity</u>
   <u>Analysis</u>Revenue &
   <u>Capacity Analysis</u>

Common Name	Location	Own	<del>Built</del>	<del>Value (\$)</del>	<del>Sq Ft</del>	Uses	Needed Capital Improvements (through 2026)
Search & Rescue Building	<del>11525 Knudson Road,</del> <del>Burlington</del>	00	<del>1992</del>	4 <del>72,903</del>	<del>3,985</del>	Search And Rescue/Sheriff West Detachment; County owns bldg.; Port owns land	None
<del>Sheriff East</del> <del>Detachment</del>	4 <del>5672 Main Street,</del> <del>Concrete</del>	<del>LH</del>	NA	NA	<del>2,760</del>	Sheriff East Detachment	None
<del>Sheriff La Conner</del> <del>Detachment</del>	<del>204 S. Douglas Street,</del> <del>La Conner</del>	<u>LH</u>	NA	NA	<del>1,250</del>	Sheriff La Conner Detachment	None
Regional Food Distribution Center	<del>220 Michael Street,</del> <del>Sedro Woolley</del>	OL	<del>1989</del>	<del>903,800</del>	<del>6,000</del>	Leased to Skagit County Community Action	None
Concrete Food Bank	4 <del>5942 Main Street,</del> <del>Concrete</del>	<del>OL</del>	<del>1925</del>	<del>58,573</del>	<del>1,250</del>	Skagit County Community Action	None; building to be sold
WSU Cooperative Extension	11768 Westar Lane Unit A, Burlington	LH	NA	NA	4 <u>,591</u>	WSU Cooperative Extension	None
Bayview Storage Shed	<del>11332 Second Street,</del> Mount Vernon	OL	<del>1960</del>	<del>61,662</del>	<del>3828</del>	Leased to Skagit County Historical Society for storage	None
Skagit County Humane Society	<del>18911 Kelleher Rd,</del> Burlington	<del>OL</del>	<del>2007</del>	NA	<del>11,600</del>	Leased to Skagit County Humane Society	None
WSU Cooperative Extension	11768 Westar Lane Unit A, Burlington	<u>LH</u>	NA	NA	<del>2,843</del>	WSU Cooperative Extension	None

Common Name	Location	Own	Built	<u>Value (\$)</u>	Sq Ft	Uses	6 Yr Capital Facility Needs					
Reconfigurable Office Spaces												
<u>Ada Beane</u> Building	<u>1730 Continental Place,</u> Mount Vernon	<u>00</u>	<u>1984</u>	<u>426,250</u>	<u>2,525</u>	Parks and Recreation	<u>None</u>					
<u>Administration</u> <u>Building</u>	700 S. 2nd Street, Mount Vernon	<u>00</u>	<u>1977</u>	<u>13,335,300</u>	<u>57,240</u>	Auditor, Assessor, Facilities Management, Prosecuting Attorney, Public Health, Records Management, Treasurer	Exterior trim and handrail p Bathroom improvements					
<u>Commissioners</u> <u>Administrative</u> <u>Building</u>	<u>1800 Continental Place,</u> <u>Mount Vernon</u>	<u>00</u>	<u>1983</u>	<u>6,767,825</u>	<u>46,491</u>	Commissioners, Facilities Management, Fire Marshall, HR/Risk, Planning, Public Works,	Bathroom improvements					
Sagers Building	<u>1700 Continental Place,</u> Mount Vernon	00	<u>1984</u>	<u>920,000</u>	<u>4,196</u>	Coroner's Office, Records Management Storage	<u>Re-roof (2019)</u>					
<u>Technology</u> <u>Center</u>	<u>1700 E. College Way,</u> Mount Vernon	<u>00</u>	<u>1992</u>	<u>1,610,600</u>	<u>10,554</u>	Information Service, Geographic Information Services	Re-roof, HVAC (2019), Bath improvements (2022)					
Law & Justice	-	-	-	-	-	-	-					
<u>Community</u> Justice Center	<u>201 Suzanne Lane,</u> Mount Vernon	<u>00</u>	<u>2017</u>	<u>43,000,000</u>	<u>100,754</u>	Jail with a court room	None					

2018 - 2023 CFP and TIP COPC Public Hearing Fage 15 of 137

al COP	Ç Pub
T R	age 1
Y Com	A
U Contraction	$\prec$
Serving With Pride	
HASHINGTON	7
SHING	

# Capital Facilities Plan 2018-2023

County-Operated Capital Facilities

- 🏷 General Government
- Contents
- <u>County-Operated</u>
   <u>Capital</u>
   <u>FacilitiesCounty Operated Capital</u>
   <u>Facilities</u>County Operated Capital
   Facilities
- Non-County Capital Facilities
- Dike and Drainage Districts
- Fire Districts
- Error! Not a valid result for table.Error! <u>Not a valid result for</u> table.School Districts
- Miscellaneous Services
- Public Sewer Providers
- Public Water Providers
- Bayview Ridge UGA
- <u>Revenue & Capacity</u>
   <u>AnalysisRevenue &</u>
   <u>Capacity</u>
   <u>Analysis</u>Revenue &
   <u>Capacity Analysis</u>

<u>Courthouse</u>	<u>205 W. Kincaid, Mount</u> <u>Vernon</u>	<u>00</u>	<u>1923</u>	<u>9,109,600</u>	<u>35,758</u>	Superior Court, Clerk, Assigned Counsel, Probation, Juvenile Public Defender, Law Library	Exterior windows glazing and Bathroom improvements
<u>Courthouse</u> <u>Annex</u>	<u>605 Myrtle Street,</u> <u>Mount Vernon</u>	00	<u>1965</u>	<u>2,309,300</u>	<u>13,612</u>	Juvenile Detention, Prosecuting Attorney Criminal Division	HVAC - controls and package Bathroom improvements (20 Interior - wall finishes (2020)
<u>Larry E. Moller</u> <u>Public Safety</u> <u>Building</u>	<u>600 S. 3rd Street,</u> <u>Mount Vernon</u>	00	<u>1983</u>	<u>25,018,600</u>	<u>68,871</u>	Sheriff, and District Court	<u>A&amp;E Services</u>
Office of Juvenile Court	<u>611 S. 2nd St,</u> Mount Vernon	<u>LH</u>	<u>NA</u>	<u>NA</u>	<u>5,150</u>	Offices of Juvenile Probation and Court Services (609, 611, 613)	<u>None</u>
<u>Prosecutor</u> Family Support Division	208 E. Blackburn, Ste #203, Mount Vernon	<u>LH</u>	<u>NA</u>	<u>NA</u>	<u>1,660</u>	Prosecutor Family Support Division	<u>None</u>
Public Defender	<u>121 Broadway,</u> Mount Vernon	00	<u>1978</u>	<u>529,200</u>	<u>4,128</u>	Public Defender	<u>HVAC (2019)</u>
<u>Search &amp; Rescue</u> <u>Building</u>	<u>11525 Knudson Road,</u> <u>Burlington</u>	<u>00</u>	<u>1992</u>	<u>472,903</u>	<u>3,985</u>	Search And Rescue/Sheriff West Detachment; County owns bldg.; Port owns land	<u>Re-roof (2019)</u>
<u>Sheriff East</u> Detachment	<u>45672 Main Street,</u> <u>Concrete</u>	<u>LH</u>	<u>NA</u>	<u>NA</u>	<u>2,760</u>	Sheriff East Detachment	<u>None</u>
<u>Sheriff La Conner</u> <u>Detachment</u>	<u>204 S. Douglas Street,</u> <u>La Conner</u>	<u>LH</u>	<u>NA</u>	<u>NA</u>	<u>1,250</u>	Sheriff La Conner Detachment	None

<u>Community Services</u>	-	-	-	-	-	-	-
	<u>201 Lila Lane,</u> <u>Burlington</u>	<u>OL</u>	<u>1988</u>	<u>895,700</u>	<u>4,820</u>	16-bed facility for detox and stabilization	Exterior paint (partial)
	<u>45821 Railroad Ave,</u> <u>Concrete</u>	00	<u>1974</u>	<u>435,500</u>	<u>2,339</u>	Skagit County Community Services	Bathroom improvements, Inte Re-roof, Exterior doorspaint (2 Exterior windows
	<u>2911 E. College Way,</u> Mount Vernon	<u>00</u>	<u>1998</u>	<u>1,282,310</u>		<u>Shared between Department of</u> Emergency Management and Skagit 911	HVAC (2020), Re-roof (2020), improvements (2022)
	1401 Cleveland Street, Mount Vernon	<u>00</u>	<u>1937</u>	<u>201,230</u>	<u>8,275</u>	Skagit County Community Services	<u>None</u>
<u>Regional Food</u> Distribution Center	220 Michael Street, Sedro Woolley	<u>OL</u>	<u>1989</u>	<u>903,800</u>	<u>6,000</u>	Leased to Skagit County Community Action	Roof - single-ply membrane (
	<u>18911 Kelleher Rd,</u> <u>Burlington</u>	<u>ol</u>	<u>2007</u>	<u>NA</u>	<u>11,600</u>	Leased to Skagit County Humane Society	<u>None</u>

## 2018 - 2023 CFP and TIP COPC Public Hearing Rege 16 of 137

AND THING OF	<u>Ted W. Anderson</u> <u>East County</u> <u>Resource Center</u>	<u>45770 Main Street,</u> <u>Concrete</u>	<u>00/0L</u>	<u>2003</u>	<u>572,000</u>		<u>Community Services via Community</u> Action, Chamber of Commerce, and Upper <u>Skagit Library District</u>	<u>HVAC (2020)</u>
Capital Facilities Plan	WSU Cooperative	11768 Westar Lane Unit A,	<u>LH</u>	<u>NA</u>	<u>NA</u>	<u>2,843</u>	WSU Cooperative Extension	<u>None</u>
2018-2023	<u>Extension</u>	<u>Burlington</u>						
	Support Facilities	-	-	-	-	-	-	-
County-Operated Capital								
Facilities	Data Center	2915 E College Way,	<u>00</u>	<u>2008</u>	<u>1,256,400</u>	<u>2,184</u>	Information Services Data Center	HVAC - controls, HVAC - packag
🏷 General Government		Mount Vernon						<u>(2023)</u>
	Records	11768 Westar Lane Unit B,	<u>LH</u>	<u>NA</u>	NA	<u>1,837</u>	Records Management Storage	<u>None</u>
<ul> <li>Contents</li> </ul>	<u>Records</u> Management	11768 Westar Lane Unit B, Burlington	<u>LH</u>	<u>NA</u>	<u></u> <u>NA</u>	<u>1,837</u>	Records Management Storage	<u>None</u>
<ul> <li>Contents</li> <li><u>County-Operated</u></li> </ul>		· · · · · · · · · · · · · · · · · · ·	<u>LH</u>	<u>NA</u>	<u></u> <u>NA</u>	<u>1,837</u>	Records Management Storage	None
	Management	· · · · · · · · · · · · · · · · · · ·	<u>LH</u>	<u>NA</u>	<u>NA</u>	<u>1,837</u>	Records Management Storage	None

Districts • Fire Districts

FacilitiesCounty-Operated Capital Facilities

Non-County Capital Facilities

Dike and Drainage

- Error! Not a valid result for table.Error! Not a valid result for table.School Districts
- Miscellaneous Services
- Public Sewer Providers
- Public Water Providers
- Bayview Ridge UGA
- Revenue & Capacity AnalysisRevenue & Capacity AnalysisRevenue & Capacity Analysis



County-Operated Capital Facilities & General Government

- Contents
- <u>County-Operated</u>
   <u>Capital</u>
   <u>FacilitiesCounty Operated Capital</u>
   <u>FacilitiesCounty Operated Capital</u>
   Facilities
- Non-County Capital Facilities
- Dike and Drainage Districts
- Fire Districts
- Error! Not a valid result for table.Error! Not a valid result for table.School Districts
- Miscellaneous Services
- Public Sewer Providers
- Public Water Providers
- Bayview Ridge UGA
- <u>Revenue & Capacity</u>
   <u>AnalysisRevenue &</u>
   <u>Capacity</u>
   <u>Analysis</u>Revenue &
   <u>Capacity</u> Analysis

### Proposed Projects & Financing Facility Needs

### **Financing**

Amounts Costs shown are in thousands of dollars...

Project	Funding/Cost	<del>FY2018</del>	<del>FY2019</del>	<del>FY2020</del>	<del>FY2021</del>	<del>FY2022</del>	<del>FY2023</del>	Total	Notes/Description
New Jail	Expenditures	<del>0</del>	θ	0	0	θ	θ		
Ada Bean (Parks and Rec) Remodel	REET	θ	θ	θ	θ	θ	θ		
Administration Building Cooling and Outside Air	General Fund	θ	θ	Ð	θ	θ	θ		
Administration Bldg, 3 <sup>rd</sup> Floor Prosecuting Attorney's Office	General Fund	375	θ	<del>Q</del>	θ	θ	θ		
Administration Bldg, 1 <sup>st</sup> Floor Office of Assigned Counsel	General Fund	<del>20</del>	<del>60</del>	Ð	θ	θ	θ		
Administration Bldg, 1 <sup>st</sup> Floor Clerk's Office Entry	Gneral Fund	<del>Q</del> .	<del>500</del>	<del>1,500</del>	<del>Q</del>	θ	θ		
Administration Bldg 1 <sup>st</sup> Floor District Court Probation	General Fund	<del>Q</del>	<del>17</del>	55	θ	θ	θ		
Administration Bldg 2 <sup>nd</sup> -Floor Facilities Management	General Fund	θ.	θ	35	<del>110</del>	θ	θ		
County Parking Lot 100 Broadway, MV	REET	<del>125</del>	θ	θ	θ.	θ	θ		
Courthouse Annex Re-roof/Daylight	Reet	θ	θ	θ	θ	θ	θ		
Courthouse Annex 1 <sup>st</sup> Floor Remodel Office of Juvenile Court	General Fund	<del>45</del>	<del>160</del>	θ	θ	θ	θ		
<del>Courthouse 1<sup>st</sup> Floor Remodel</del> <del>Superior Court Courtroom</del>	General Fund	θ.	<del>260</del>	<del>800</del>	θ.	θ	θ		
Public Health New Facility	General Fund	<del>4,500</del>	θ	θ	θ	θ	θ		
Public Safety Building Repurposing for expansion of District Court	General Fund	θ.	375	<del>1,200</del>	φ.	θ	θ		
Public Safety Building Repurpose for expansion of Sheriff's Dept	General Fund	θ	θ	<del>310</del>	<del>1,000</del>	θ	θ		
Public Safety Building Repurpose for Records Dept Consolidation	General Fund	θ	θ	<del>Q</del> .	<del>220</del>	700	<del>700</del>		
Public Defender and office of Assigned Counsel New Building	General Fund	Ð.	<del>Q</del>	<del>960</del>	<del>3,000</del>	θ	θ		
Superior Courtroom Addition	General Fund	θ		<del>260</del>	<del>800</del>	θ	θ		
Total		<del>5,065</del>	<del>1.372</del>	<del>5,120</del>	<del>5,130</del>	-700	-700		

2018 - 2023 CFP and TIP COPC Public Hearing Fige 18 of 137

Rade 18 of 13		Building	Project	Eunding/Cost							
44ASHINGTON				Funding/Cost	<u>FY2018</u>	<u>F12019</u>	Form	atted Tab	le		
		Administration Building	Paint exterior windows trim and handrails	General Fund	<u>80.4</u>	-	-	-	-	-	<u>80.4</u>
Capital Facilities Plan			Bathroom Improvements	General Fund	<u>38.9</u>	-	-	-	-	-	<u>38.9</u>
2018-2023		Commissioners Administrative Building	Bathroom Improvements	<u>General Fund</u>	-	<u>15.0</u>	-	-	-	-	<u>15.0</u>
County-Operated Capital		Concrete Community Center	Bathroom Improvements	General Fund	<u>12.2</u>	-	_	-	-	_	<u>12.2</u>
Facilities		Center	Interior Finishes	General Fund	<u>15.6</u>	_	-	-	-	-	<u>15.6</u>
🏷 General Government	Т		Re-roof- standing seam	General Fund	<u>60.5</u>	-	-	-	-	-	<u>60.5</u>
			Exterior doors	General Fund	-	-	<u>6.3</u>	-	-	-	<u>6.3</u>
Contents			Exterior windows	General Fund	-	-	-	_	<u>12.9</u>	-	<u>12.9</u>
<ul> <li><u>County-Operated</u></li> <li>Capital</li> </ul>		Consolidated Communications	HVAC - Terminal and package units	General Fund	-	-	<u>340.0</u>	-	-	-	<u>340.0</u>
Facilities County-		Center	Bathroom Improvements	General Fund	-	_	_	_	<u>10.0</u>	_	<u>10.0</u>
<del>Operated Capital</del> FacilitiesCounty-			<u>Re-roof - Shingles</u>	General Fund	-	-	<u>49.5</u>	-	-	-	<u>49.5</u>
Operated Capital		Courthouse	Window glazing and paint	General Fund	<u>13.8</u>	-	-	_	_	-	<u>13.8</u>
Facilities		-	Bathroom Improvements	General Fund	<u>22.0</u>	-	-	-	-	-	<u>22.0</u>
<ul> <li>Non-County Capital Facilities</li> </ul>		Courthouse Annex	HVAC - Controls & instrumentation	General Fund	<u>65.0</u>	_	_	_	_	_	<u>65.0</u>
<ul> <li>Dike and Drainage</li> </ul>		-	HVAC - Terminal and package units	General Fund	<u>340.0</u>	-	-	-	-	-	<u>340.0</u>
Districts		-	Interior - Wall finishes	<u>General Fund</u>	-	-	<u>32.5</u>	-	-	-	<u>32.5</u>
Fire Districts		-	Bathroom Improvements	General Fund	-	<u>13.0</u>	-	-	-	-	<u>13.0</u>
Error! Not a valid		Data Center	HVAC - Terminal and package units	<u>General Fund</u>	-	-	-	-	-	<u>66.9</u>	<u>66.9</u>
result for table. Error!		-	HVAC - Controls & instrumentation	<u>General Fund</u>	<u>10.9</u>	-	-	-	-	-	<u>10.9</u>
<del>Not a valid result for</del> tableSchool Districts		Larry E. Moller Public Safety Bldg	A&E Services for repurposing	<u>General Fund</u>	<u>650.0</u>	-	-	-	-	-	<u>650.0</u>
<ul> <li>Miscellaneous Services</li> </ul>	ĺ	Public Defender Building	HVAC - Terminal and package units	<u>General Fund</u>	-	<u>35.0</u>	-	-	-	-	<u>35.0</u>
Public Sewer		Sagers Building	Re-roof - Shingles & membrane	<u>General Fund</u>	-	<u>35.0</u>	-	_	_	-	<u>35.0</u>
Providers Public Water		Search and Rescue Building	<u>Re-roof - Shingles</u>	<u>General Fund</u>	-	<u>20.0</u>	_	-	-	_	<u>20.0</u>
Providers Bayview Ridge UGA		Regional Food Distribution Center	Re-roof - Single-ply membrane	General Fund	-	_	<u>44.6</u>	-	-	-	<u>44.6</u>
<ul> <li>Bayview Ruge OGA</li> <li>Revenue &amp; Capacity</li> </ul>		Technology Center	Re-roof - Shingles	General Fund	<u>20.8</u>						<u>20.8</u>
Analysis <del>Revenue &amp;</del>			Re-roof - Single-ply membrane	General Fund	<u>50.9</u>	_	_	_	_	_	<u>50.9</u>
<u>Capacity</u> <u>Analysis</u> Revenue &			HVAC - Terminal and package units	<u>General Fund</u>	_	<u>275.0</u>	_	-	-	_	<u>275.0</u>
Capacity Analysis			Bathroom Improvements	General Fund	_	-	_	-	<u>12.2</u>	_	<u>12.2</u>

#### 2018 - 2023 CFP and TIP CPC Public Hearing rige 19 of 137 Ted W. County Center

Ted W. Anderson East County Resource Center	HVAC - Terminal and package units	<u>General Fund</u>	-	-	<u>70.0</u>	-	-	-	<u>70.0</u>
-	-	<u>Total</u>	<u>1,380.9</u>	<u>393.0</u>	<u>543.0</u>	<u>0.0</u>	<u>35.1</u>	<u>66.9</u>	<u>2,418.8</u>

Capital Facilities Plan

County-Operated Capital Facilities

🏷 General Government

- Contents
- <u>County-Operated</u>
   <u>Capital</u>
   <u>FacilitiesCounty Operated Capital</u>
   <u>FacilitiesCounty Operated Capital</u>
   Facilities
- Non-County Capital Facilities
- Dike and Drainage Districts
- Fire Districts
- Error! Not a valid
   result for table.Error!
   Not a valid result for
   table.School Districts
- Miscellaneous
   Services
- Public Sewer Providers
- Public Water Providers
- Bayview Ridge UGA
- <u>Revenue & Capacity</u>
   <u>AnalysisRevenue &</u>
   <u>Capacity</u>
   <u>Analysis</u>Revenue &
   <u>Capacity Analysis</u>

|--|

							Needed Capital Improvements (through 2026)
Ada Bean Building	<del>1730 Continental</del> <del>Place, Mount Vernon</del>	00	<del>1984</del>	4 <del>26,250</del>	<del>2,525</del>	Parks and Recreation	
Administration Building	<del>700 S. 2nd Street,</del> <del>Mount Vernon</del>	00	<del>1977</del>	<del>13,335,300</del>	<del>57,240</del>	Auditor, Assessor, Facilities Management, Prosecuting Attorney, Public Health, Records Management, Treasurer	Cooling and outside air
Technology Center	<del>1700 E. College Way,</del> Mount Vernon	00	<del>1992</del>	<del>1,610,600</del>	<del>10,554</del>	Information Services and GIS	None
Commissioners Administrative Building	<del>1800 Continental</del> <del>Place, Mount Vernon</del>	00	<del>1983</del>	<del>6,767,825</del>	<del>46,491</del>	Commissioners, Facilities Management, Fire Marshal, HR/Risk, Planning, Public Works,	None
Salvation Army Building	<del>1101 E. College Way,</del> Mount Vernon	<del>00</del>	<del>1985</del>	<del>770,375</del>	<del>12,978</del>	Records Management Storage, Surplus Storage	None
Parks Maintenance Building	<del>690 County Shop Ln,</del> <del>Burlington</del>	<del>00</del>	<del>1998</del>	<del>432,000</del>	<del>5,119</del>	Parks Maintenance	None
Data Center	<del>2911 E College Way,</del> Mount Vernon	00	<del>2008</del>	<del>1,256,400</del>	<del>2,184</del>	Information Services Data Center	None
Records Management Storage	11768 Westar Lane Unit B, Burlington	LHI .	NA	NA	<del>1,837</del>	Records Management Storage	Records management is schedu for consolidation
Skagit 911 Center	<del>2911 E. College Way,</del> Mount Vernon	00	<del>1998</del>	<del>1,282,310</del>	<del>9,824</del>	Split between DEM/EOC and leased to Skagit 911	None
Community Services					Ð	·	
<del>Behavioral Crisis Triage</del> <del>Center</del>	<del>201 Lila Lane,</del> <del>Burlington</del>	OL	<del>1988</del>	<del>895,700</del>	4 <del>,820</del>	<del>16 bed facility for detox and stabilization</del>	None
<del>Ted W. Anderson East</del> <del>County Resource</del> <del>Center</del>	4 <del>5770 Main Street,</del> <del>Concrete</del>	<del>00/</del> 0L	<del>2003</del>	<del>572,000</del>	4,421	Community Services and lease to Community Action, Chamber of Commerce, and Upper Skagit Library District	None

2018 - 2023 CFP and TIP COPC Public Hearing Fige 20 of 137

Repe 20 of 137	Common Name	Location	<del>Own</del>	<del>Built</del>	<del>Value (\$)</del>	<del>Sq Ft</del>	Uses	Needed Capital Improvements (through 2026)
*MISHINGTOT	Concrete Senior Center	4 <del>5821 Railroad Ave,</del> <del>Concrete</del>	<del>00</del>	<del>1974</del>	<del>435,500</del>	<del>2,339</del>	Skagit County Community Services	None
Capital Facilities Plan	<del>Mount Vernon Senior</del> <del>Center</del>	<del>1401 Cleveland Street,</del> <del>Mount Vernon</del>	<del>00</del>		<del>201,230</del>	<del>8,275</del>	<del>Skagit County Community</del> <del>Services</del>	None
	Law & Justice					0		
County-Operated Capital Facilities	Courthouse Annex	<del>605 S. 3<sup>rd</sup> Street,</del> Mount Vernon	<del>00</del>	<del>1965</del>	<del>2,309,300</del>	<del>13,612</del>	Juvenile Detention, Prosecuting Attorney Criminal Division	None
🏷 General Government	<del>Courthouse</del>	<del>205 Kincaid, Mount</del> <del>Vernon</del>	00	<del>1923</del>	<del>9,109,600</del>	<del>35,758</del>	Superior Court, Clerk, Assigned Counsel, Probation, Juvenile Public Defender, Law Library	Additional Courtroom needed
<ul> <li>Contents</li> <li><u>County-Operated</u></li> </ul>	Coroner's Office	<del>116 South 11th Street,</del> <del>Mount Vernon</del>	<del>LH</del>	NA	NA	<del>1,058</del>	Coroner's Office	None
<u>Capital</u> <u>Facilities<del>County_</del> Operated Capital</u>	Office of Juvenile Court	<del>611 S. 2nd St, Mount</del> <del>Vernon</del>	LH	NA	NA	<del>5,150</del>	Offices of Juvenile Probation and Court Services (609, 611, 613)	None
<u>Facilities</u> County- Operated Capital	Prosecutor Family Support Division	<del>208 E. Blackburn, Ste</del> # <del>203, Mount Vernon</del>	LH	NA	NA	<del>1,660</del>	Prosecutor Family Support Division	None
Facilities Non-County Capital Facilities	Larry E. Moller Public Safety Building	<del>600 S. 3rd Street,</del> Mount Vernon	00	<del>1983</del>	<del>25,018,600</del>	<del>68,871</del>	Jail, Sheriff, and District Court	Repurpose jail after operations relocate to new facility in summer of 2017; portion of existing jail to be
<ul> <li>Dike and Drainage Districts</li> </ul>								repurposed for expansion of Sheriff, District Court, and other departments
<ul> <li>Fire Districts</li> </ul>	Public Defender	<del>121 Broadway, Mount Vernon</del>	<del>00</del>	<del>1978</del>	<del>529,200</del>	<del>4,128</del>	Public Defender	New building
<ul> <li>Error! Not a valid result for table.Error! Not a valid result for table.School Districts</li> </ul>	Search & Rescue Building	<del>11525 Knudson Road,</del> <del>Burlington</del>	00	<del>1992</del>	472,903	<del>3,985</del>	Search And Rescue/Sheriff West Detachment; County owns bldg.; Port owns land	None
<ul> <li>Miscellaneous Services</li> </ul>	<del>Sheriff East</del> <del>Detachment</del>	4 <del>5672 Main Street,</del> <del>Concrete</del>	<del>LH</del>	NA	АИ	<del>2,760</del>	Sheriff East Detachment	None
<ul> <li>Public Sewer</li> <li>Providers</li> </ul>	Sheriff La Conner Detachment	<del>204 S. Douglas Street,</del> <del>La Conner</del>	LΗ	NA	NА	<del>1,250</del>	Sheriff La Conner Detachment	None
Public Water	Other Facilities							
Providers Bayview Ridge UGA	Regional Food Distribution Center	<del>220 Michael Street,</del> <del>Sedro Woolley</del>	<del>OL</del>	<del>1989</del>	<del>903,800</del>	<del>6,000</del>	Leased to Skagit County Community Action	None
Revenue & Capacity	Concrete Food Bank	45942 Main Street, <del>Concrete</del>	<del>OL</del>	<del>1925</del>	<del>58,573</del>	<del>1,250</del>	Skagit County Community Action	None; building to be sold
<u>AnalysisRevenue &amp;</u> <u>Capacity</u> <u>Analysis</u> Revenue &	WSU Cooperative Extension	11768 Westar Lane Unit A, Burlington	LH	NA	NA	<del>4,591</del>	WSU Cooperative Extension	None
Capacity Analysis	Bayview Storage Shed	<del>11332 Second Street,</del> Mount Vernon	OL	<del>1960</del>	<del>61,662</del>	<del>3828</del>	Leased to Skagit County Historical Society for storage	None

2018 - 2023 CFP and TIP COPC Public Hearing For 21 of 137



### Capital Facilities Plan 2018-2023

County-Operated Capital								
Facilities								
🏷 General Government								

- Contents
- County-O Capital **Facilities**€ Operated FacilitiesC Operated **Facilities**
- Non-Coun Facilities
- Dike and Districts
- Fire Dist
- Error! N result fo Not a va table.Se
- Miscella Services
- Public Set Provider
- Public V Provider
- Bayview R
- Revenue 8 AnalysisRe **Capacity** AnalysisRe Capacity /

	Common N	ame	Location	<del>Own</del>	Built	<del>Value (\$)</del>	<del>Sq Ft</del>	Uses	Needed Capital Improvements (through 2026)
	Skagit Cour Society	ity Humane	<del>18911 Kelleher Rd,</del> <del>Burlington</del>	<del>OL</del>	<del>2007</del>	NA	<del>11,600</del>	Leased to Skagit County Humane Society	None
3	WSU Coop Extension	erative	<del>11768 Westar Lane</del> Unit A, Burlington	LH	AA	NA	<del>2,843</del>	WSU Cooperative Extension	None

Common Name	Location	Built	Sq Ft	Projects & Moves Under Consideration
Reconfigurable Office Spaces				
Ada Beane Building	<u>1730 Continental Place, Mount</u> <u>Vernon</u>	<u>1984</u>	<u>2,525</u>	None
Administration Building	<u>700 S. 2nd Street,</u> <u>Mount Vernon</u>	<u>1977</u>	<u>57,240</u>	Relocate Public Health to a TBD space/building Renovate 3rd floor for Prosecuting Attorney's Office consolidation Enclose and remodel 1st floor for Clerk's Office, District Court Probation, & Assigned Counsel Remodel 2nd floor for Facilities Management relocation
Commissioners Administrative Building	<u>1800 Continental Place, Mount</u> Vernon	<u>1983</u>	<u>46,491</u>	None
Sagers Building	1700 Continental Place, Mount Vernon	<u>1984</u>	<u>4,196</u>	None
Technology Center	1700 E. College Way, Mount Vernon	<u>1992</u>	<u>10,554</u>	None
Law & Justice		_	<u>0</u>	
Community Justice Center	201 Suzanne Lane, Mount Vernon	2017	100,754	None
<u>Courthouse</u>	205 W. Kincaid, Mount Vernon	<u>1923</u>	<u>35,758</u>	Relocate Clerk's Office to Administration Building Additional Superior Courtroom and Judge's Chambers is needed
Courthouse Annex	605 Myrtle Street, Mount Vernon	<u>1965</u>	<u>13,612</u>	Relocate Prosecuting Attorney to Administration Building Remodel First Floor for Office of Juvenile Court
Larry E. Moller Public Safety Building	600 S. 3rd Street, Mount Vernon	<u>1983</u>	<u>68,871</u>	Repurpose former jail spaces for expansion of Sheriff, District Court, and ot departments
Public Defender	<u>121 Broadway,</u> Mount Vernon	<u>1978</u>	<u>4,128</u>	Relocate Public Defender for department consolidation in a TBD space or building Co-locate with Office of Assigned Counsel
Search & Rescue Building	11525 Knudson Road, Burlington	<u>1992</u>	<u>3,985</u>	None
Community Services		_	<u>0</u>	
<u>Behavioral Crisis Triage</u> <u>Center</u>	201 Lila Lane, Burlington	<u>1988</u>	<u>4,820</u>	None
Concrete Community Center	45821 Railroad Ave, Concrete	<u>1974</u>	<u>2,339</u>	None
Consolidated Communications Center	<u>2911 E. College Way, Mount</u> Vernon	<u>1998</u>	<u>9,824</u>	None
Mount Vernon Community Center	1401 Cleveland Street, Mount Vernon	<u>1937</u>	<u>8,275</u>	Relocate Community Center to a City-owned facility
Regional Food Distribution Center	220 Michael Street, Sedro Woolley	<u>1989</u>	<u>6,000</u>	None
Ted W. Anderson East County Resource Center	45770 Main Street, Concrete	<u>2003</u>	<u>4,421</u>	None

Sin Cope Put

Capital Facilities Plan
2018-2023

County-Operated Capital Facilities

🏷 General Government

Contents

<u>County-Operated</u>
 <u>Capital</u>
 <u>FacilitiesCounty Operated Capital</u>
 <u>FacilitiesCounty Operated Capital</u>
 Facilities

- Non-County Capital Facilities
- Dike and Drainage Districts
- Fire Districts
- Error! Not a valid
   result for table.Error!
   Not a valid result for
   table.School Districts
- Miscellaneous Services
- Public Sewer Providers
- Public Water Providers
- Bayview Ridge UGA
- <u>Revenue & Capacity</u>
   <u>AnalysisRevenue &</u>
   <u>Capacity</u>
   <u>Analysis</u>Revenue &
   <u>Capacity Analysis</u>

137	Support Facilities	1	_	<u>0</u>			
	Data Center	<u>2915 E College Way,</u>	<u>2008</u>	<u>2,184</u>	Energy Efficiency Upgrades		
		Mount Vernon					
	Records Management	<u>11768 Westar Lane Unit B,</u>	NA	<u>1,837</u>	Records Management Storage Consolidation		
	<u>Storage</u>	<u>Burlington</u>					

### Planned Property Sales

The County has no plans to dispose of the following County-owned facilities that

are currently vacant or leased.at this time.

Facility Name	Location	<del>Built</del>	<del>Value (\$)</del>	<del>Sq Ft</del>	Notes
Concrete Food Bank	45942 Main Street, Concrete	<del>1925</del>	<del>10,000</del>	<del>1,250</del>	currently leased to Community Action
<del>Total</del>				<del>1,250</del>	



County-Operated Capital Facilities

- Contents
- <u>County-Operated</u>
   <u>Capital</u>
   <u>FacilitiesCounty-</u>
   <u>Operated Capital</u>
   <u>FacilitiesCounty-</u>
   <u>Operated Capital</u>
   Facilities
- Non-County Capital Facilities
- Dike and Drainage Districts
- Fire Districts
- <u>Error! Not a valid</u> <u>result for table.Error!</u> <u>Not a valid result for</u> <u>table.School Districts</u>
- Miscellaneous Services
- Public Sewer Providers
- Public Water Providers
- Bayview Ridge UGA
- <u>Revenue & Capacity</u>
   <u>AnalysisRevenue &</u>
   <u>Capacity</u>
   <u>Analysis</u>Revenue &
   <u>Capacity Analysis</u>

### Capacity Analysis

Despite its growing residential population, Skagit County Law and Justice Services needs additional space in the downtown campus. Relocating the Public Health
Department to another location and repurposing the recently vacated jail space are two planned solutions. does not have a significant need for new square footage other than the new jail. Thanks to recent construction at 1800
Continental Place and acquisition of the Ada Beane and College Way buildings,
Vacating jail space in the Public Safety Building following construction of the Community Justice Center provides progress toward obtaining extra space;
however, significant alterations are required to maximize this spaces these spaces potential.
Skagit County is using available technologies such as video court arraignments and

electronic records storage to establish process and staff efficiencies, and will continually assess the impact of new technologies and practices on space requirements for all departments.

Skagit County has sufficient office space to serve its current and expected employee counts, although some reconfiguration, sales, and purchases may be expected to accommodate consolidated departments. The table below shows near-current employee counts. For comparison, Skagit County had an average of 514 full-time employees in 1995.

#### Table 2. County employment counts (July)

Classification	2015	2016	<u>2017</u>
A:-Full-Time, Benefited	574	586	<u>605</u>
B:Regular Part-Time, Pro-Rated Benefits	37	37	<u>37</u>
C: Part-Time, On Call, No Benefits	<del>183</del>	<del>198</del>	
<del>D:</del> Temporary <del>P/T-F/T Part-Time/On Call</del> , No Benefits	9 <u>192</u>	<del>11</del> 209	<u>189</u>
E:-Elected Officials	16	17	<u>17</u>
Total	819	<del>848<u>849</u></del>	848



County-Operated Capital Facilities

🏷 General Government

- Contents
- <u>County-Operated</u>
   <u>Capital</u>
   <u>FacilitiesCounty-</u>
   <u>Operated Capital</u>
   <u>FacilitiesCounty-</u>
   <u>Operated Capital</u>
   Facilities
- Non-County Capital Facilities
- Dike and Drainage Districts
- Fire Districts
- <u>Error! Not a valid</u> <u>result for table.Error!</u> <u>Not a valid result for</u> <u>table.School Districts</u>
- Miscellaneous Services
- Public Sewer Providers
- Public Water Providers
- Bayview Ridge UGA
- <u>Revenue & Capacity</u>
   <u>AnalysisRevenue &</u>
   <u>Capacity</u>
   <u>Analysis</u>Revenue &
   <u>Capacity Analysis</u>

#### Public Health

The Department of Public Health is located primarily in Mount Vernon at 700 South Second Street, third floor. Public Health includes the division of Human Services, which oversees activities at two county owned sites:

- Concrete <u>Community</u> Center at 45821 Railroad Street, Concrete
- Mount Vernon <u>Senior Community</u> Center at 1401 Cleveland Avenue, Mount Vernon

This lease is no longer part of our department. It is managed by administration/facilities These buildings are managed by the Facilities Management Department.

The County also owns the Ted W. Anderson East County Resource Center at 45770 Main Street in Concrete. The County leases the building to Community Action of Skagit County, the Chamber of Commerce, and the Upper Skagit Library District. Public Health manages the contract for professional services delivered by Community Action in this building and the Community Centers.

#### PROPOSED CAPITAL PROJECTS THROUGH 2022

As <u>describedmentioned</u> above, Public Health is located at 700 South Second Street. This space is recognized as <u>insufficient\_incompatible</u> for the type and level of services provided. <u>Staff work in offices which were previously labs, clinic areas,</u> <u>conference rooms, and storage areas, and these spaces are not functionally</u> <u>congruent to the work performed.</u> Skagit County Administration, Facilities Management, and the Director of Public Health are considering options for a facility that provides space that is adequate for departmental functions.

FORECAST OF FUTURE CAPITAL FACILITIES NEEDS THROUGH 2036 Public Health will be focusing efforts on continuing to develop, manage and contract for local, state and federal-funded programs and no additional building capacity is necessary to meet the population's needs through 2037. The lone exception involves location of all the department's services at a facility with the requisite space. Such a facility would not increase Public Health's capacity needs, but will change the locations on the inventory tablePublic Health will be focusing efforts on continuing to develop, manage and contract for local, state and federal supportive service programs (community based care) and no additional building capacity is necessary to meet the population's needs through 2036. The lone exception involves location of all the department's services at a facility with the requisite space. Such a facility would not increase Public Health's capacity needs, but will change the location of all the department's services at a facility with the requisite space. Such a facility would not increase Public Health's capacity needs, but will change the locations on the inventory table. Comment [RW1]: Deleted just to make updates simpler



County-Operated Capital Facilities

🏷 General Government

- Contents
- <u>County-Operated</u>
   <u>Capital</u>
   <u>FacilitiesCounty Operated Capital</u>
   <u>FacilitiesCounty Operated Capital
   Facilities</u>
- Non-County Capital Facilities
- Dike and Drainage Districts
- Fire Districts
- Error! Not a valid
   result for table.Error!
   Not a valid result for
   table.School Districts
- Miscellaneous Services
- Public Sewer Providers
- Public Water Providers
- Bayview Ridge UGA
- <u>Revenue & Capacity</u>
   <u>AnalysisRevenue &</u>
   <u>Capacity</u>
   <u>Analysis</u>Revenue &
   <u>Capacity Analysis</u>

#### Sheriff's Office

The Sheriff's Department provides a full range of law enforcement services, including jail services, to Skagit County. The Department consists of 61 sworn
deputies. According to County Facilities Management, 35 Sheriff/Jail employees require office space on a daily basis to perform their duties.



County-Operated Capital Facilities & General Government

- Contents
- <u>County-Operated</u>
   <u>Capital</u>
   <u>FacilitiesCounty Operated Capital</u>
   <u>FacilitiesCounty Operated Capital</u>
   Facilities
- Non-County Capital Facilities
- Dike and Drainage Districts
- Fire Districts
- <u>Error! Not a valid</u> <u>result for table.Error!</u> <u>Not a valid result for</u> <u>table.School Districts</u>
- Miscellaneous Services
- Public Sewer Providers
- Public Water Providers
- Bayview Ridge UGA
- <u>Revenue & Capacity</u>
   <u>AnalysisRevenue &</u>
   <u>Capacity</u>
   <u>Analysis</u>Revenue &
   <u>Capacity Analysis</u>

#### Jail Facilities

All law and justice facilities are listed in the general government facilities inventory table above.

EXISTING JAIL FACILITY (LARRY E. MOLLER PUBLIC SAFETY BUILDING) Cities in Skagit County do not operate municipal jails, in keeping with a 1980 agreement mandated before granting \$6.4 million in state funds to build the existing Skagit County Jail. By law, Skagit County is required to accept into the county jail all accused/convicted felons whose cases originate in local municipalities. Skagit County negotiated a long-term interlocal agreement with the cities of Anacortes, Burlington, Mount Vernon, and Sedro-Woolley to use the proceeds of a countywide -three-tenths percent sales and use tax, as authorized under RCW 82.14.450. to fund construction of the new Community Justice Center. Voters approved the sales tax measure in August 2013. The current jail was planned in the early 1980s when Washington State funded a significant amount of jail construction through the now defunct Washington State Jail Standards Commission. That funding stream was subject to a number of constraints; the most significant for this facility was the requirement that planning for the facility size, including core spaces such as kitchen and laundry, be restricted to the constructed capacity. That requirement caused a number of the problems the facility faces today.

The current jail was built in 1984 to house 83 inmates with \$6.4 million in state funds and \$800,000 in county funds. It was expanded in 1991 to 160 beds and again in 2002 to 180 beds. The daily average population today of on site inmates is 200, a fact that translates to serious staffing challenges and safety issues both inside and outside the jail.

#### NEW JAIL FACILITY COMMUNITY JUSTICE CENTER

The newly constructed jailCommunity Justice Center began housing inmates in , now under construction with a planned opening inSeptember 2017, with will accommodate 400 inmate beds, administrative facilities, medical facilities to treat and house inmates with minor medical issues, inmate rehabilitation programs, and a courtroom. The new facility is located at the Truck City/Suzanne Lane site, located east of Old Highway 99 South Road, between 201 Suzanne Lane, Mount Vernon, and was designed -and McFarland Lane. The new jail was designed, and the site has space available, to accommodate a future 400-bed expansion if necessary.

Skagit County negotiated a long term interlocal agreement with the cities of Anacortes, Burlington, Mount Vernon, and Sedro Woolley to use the proceeds of





County-Operated Capital Facilities & General Government

- Contents
- <u>County-Operated</u>
   <u>Capital</u>
   <u>FacilitiesCounty Operated Capital</u>
   <u>FacilitiesCounty Operated Capital</u>
   <del>Facilities</del>
- Non-County Capital Facilities
- Dike and Drainage Districts
- Fire Districts
- <u>Error! Not a valid</u> <u>result for table.Error!</u> <u>Not a valid result for</u> <u>table.School Districts</u>
- Miscellaneous Services
- Public Sewer Providers
- Public Water Providers
- Bayview Ridge UGA

<u>Revenue & Capacity</u>
 <u>AnalysisRevenue &</u>
 <u>Capacity</u>
 <u>Analysis</u>Revenue &
 <u>Capacity Analysis</u>

a countywide three tenths percent sales and use tax, as authorized under RCW 82.14.450, to fund construction of the new jail. Voters approved the sales tax measure in August 2013.

#### SUMMARY

After construction of the new jail, Skagit County will be meeting its law and justice capital facility needs throughout the planning period.

#### District and Superior Courts

District Court is held in three-two courtrooms in the Larry Moller Public Safety Building. Skagit County Superior Court is held in four courtrooms in the County Courthouse. The numbers of cases and proceedings (trials and hearings) in Superior Court have declined since 2006, while the number of courtrooms and judges has remained constant. The Community Justice Center adds another courtroom to the County's inventory and video court arraignment capabilities for both courts to use.

Table 3. District and Superior Courts statistics

	Distric	t Court	Superior Court		
Year	Cases	Trials & Hearings	Cases	Trials & Hearings	
2006	27,734	31,124	6,852	21,108	
2007	32,701	31,831	7,743	23,672	
2008	31,294	32,826	7,531	22,247	
2009	30,221	32,886	7,069	19,324	
2010	29,286	31,000	6,993	13,719	
2011	29,133	28,740	7,056	13,716	
2012	27,216	26,493	6,575	14,288	
2013	30,036	24,720	6,272	14,313	
2014	29,053	23,965	5,806	13,154	
2015	25,128	21,875	5,806	13,255	
2016 <u>*</u>	<del>23,458<u>21,924</u></del>	<del>30,845<u>36,653</u></del>	unknown <u>5,787</u>	unknown <u>14,688</u>	
<u>2017*</u>	<u>24,888</u>	<u>34,748</u>	<u>6,138</u>	<u>14,690</u>	

\* projected

#### Juvenile Justice

The Office of Juvenile Court is composed of two departments at two sites:

• Offices of Juvenile Probation and Court Services are located at 611 S. Second Street Mount Vernon (5,000 square feet). This is a rented space.



County-Operated Capital Facilities

🏷 General Government

- Contents
- <u>County-Operated</u>
   <u>Capital</u>
   <u>FacilitiesCounty Operated Capital</u>
   <u>FacilitiesCounty Operated Capital</u>
   Facilities
- Non-County Capital Facilities
- Dike and Drainage Districts
- Fire Districts
- <u>Error! Not a valid</u> <u>result for table.Error!</u> <u>Not a valid result for</u> <u>table.School Districts</u>
- Miscellaneous Services
- Public Sewer Providers
- Public Water Providers
- Bayview Ridge UGA

<u>Revenue & Capacity</u>
 <u>AnalysisRevenue &</u>
 <u>Capacity</u>
 <u>AnalysisRevenue &</u>
 <u>Capacity Analysis</u>

 The Juvenile Detention Center is located on the second floor of the Admin Courthouse Annex at 605 S. 3rd St, Mount Vernon (6,902 square feet and 19 beds).

The projected capital facilities level of service for the Office of Juvenile Court is represented by the current inventory of juvenile detention beds (19) divided by the projected 2012 countywide population (123,263). The projected level of service for 2017 based on current use patterns will not require additional capital facility expansion for the Juvenile Detention Center.

It would be important to consider housing<u>The Master Planning effort considers</u> <u>co-locating</u> the Office of Juvenile Court<u>, their</u> programs<u>, and the Juvenile</u> <u>Detention Center in the Courthouse Annex Building-in one area and to locate the</u> <u>programs</u> in close proximity to the <u>existing</u> Courthouse <u>or-in the</u> new<u>downtown</u> law and justice <u>centercampus</u>.

The Skagit County Juvenile Detention Center, built in 1966 and remodeled in 1994 1995 is one of the oldest Detention Centers in the State of Washington. The facility is not conducive to the health and well-being of youthful offenders. It lacks natural light, outdoor recreation, and programming space. There is no secure, safe sally port for law enforcement to escort youth into the facility. Officers must ensure youth are compliant and able to walk up a flight of stairs and into the facility. Once in the facility, there is no intake area, only a hallway for Officers to complete the necessary intake paperwork. For Court appearances, youth must be escorted down the stairs and across a public parking lot into the Court House. There is no safe, padded room for youth experiencing mental health cris<u>e</u>is. Youth are placed in a cement cell with a camera – or placed in a restraint chair until they are no longer a threat to themselves or others. <u>Currently f</u>Eood and laundry services are provided via the County <u>J</u>ail. <u>Skagit County increased natural light by</u> adding skylights above the Dayroom in 2017, and additional improvements to the current facility will be considered.

Improvements to the current facility or exploration of alternatives should be considered in the near future.

#### Comment [KJ2]: Projected?

#### **Comment [SP3]:** From the Comp Plan

Facility

\_

Rogers Park

Samish Beach Access

Samish Island Park

Sauk Campground

School House Park

Rail Corridor-Misc

Allen Community Park

## Parks, Trails, and Recreation

Acres

45

10

1

2

30

4

Location

SR 20 and vicinity

17 9101 Avon Allen Rd, Bow

County-Owned

\_

no

yes

yes

yes

yes

yes

Notes/Needs

### Parks & Trails Inventory

2010-2023
County-Operated Capital

SHIN

**Capital Facilities Plan** 

2018-2023

Facilities

- Recreation
- Contents
- <u>County-Operated</u>
   <u>Capital</u>
   <u>FacilitiesCounty Operated Capital</u>
   <u>Facilities</u>County Operated Capital
   Facilities
- Non-County Capital Facilities
- Dike and Drainage Districts
- Fire Districts
- Error! Not a valid result for table.Error! Not a valid result for table.School Districts
- Miscellaneous Services
- Public Sewer Providers
- Public Water Providers
- Bayview Ridge UGA
- <u>Revenue & Capacity</u>
   <u>AnalysisRevenue &</u>
   <u>Capacity</u>
   <u>Analysis</u>Revenue &
   <u>Capacity Analysis</u>

Allen Community Park	1/	JIOI AVOITAIIEITKU, BOW	110	
Campbell Lake Boat Launch	3	5834 Campbell Lake Rd, Anacortes	no	
Lake Erie Boat Launch	1	13380 Rosario Rd, Anacortes	no	
Anne Wolford Park	33	8508 Robinson Rd, Sedro-Woolley	yes	
Big Rock Park	13	15050 SR 9, Mount Vernon	yes	
Burlington-Sedro Woolley Trail	7	Between Burlington & SW	yes	
Cascade River Park	41	Cascade River Rd, Marblemount	yes	
Cascade Trail	292	24700 SR 20, Sedro Woolley	yes	
Centennial Trail	77	S. Lake McMurray off Hwy 9	yes	
Clear Lake Beach	1	12925 S. Front Street, Clear Lake	yes	
Conway Park	4	18445 Spruce St, Conway	yes	
Conway Park Boat Launch	3	Below South Fork Bridge, Conway	yes	
Cleveland Park	1	1401 Cleveland Ave, Mount Vernon	yes	
Donovan Park	3	3494 Friday Creek Rd, Burlington	yes	
Frailey Mountain Park	400	Adjacent DNR Forest Lands/SE Skagit Co.	yes	
Grandy Lake Campground	22	43200 Bake Lake Rd, Concrete	yes	
Hansen Creek Park	3	Hansen Creek, Sedro Woolley	yes	
Howard Miller Steelhead Park	110.5	52804 Rockport Park Rd, Rockport	yes	
Marblemount Community Club	2	SR 20, Marblemount	yes	
Nichol's Bar Park	34	Robinson Rd, Sedro Woolley	yes	
Northern State Recreation Area	726	Helmick Rd, Sedro Woolley	yes	
Padilla Bay Shore Trail	6	11404 BayView-Edison Rd, Mount Vernon	yes	
Pilchuck Forest	81	Near Centennial Trail, South Skagit Co.	yes	
Pomona Grange Park & Interpretive Trail	15	5625 Old Hwy 99 N. Rd, Burlington	yes	
Pressentin Park	78	60060 SR 20, Marblemount	yes	
Rexville Park	0.5	Between Mt. Vernon & La Conner	yes	

E. College Way, West of 911 Center

10836 Halloran Rd, Samish Island, Bow

54569 Concrete-Sauk Valley Rd, Concrete

5554 Edens Rd, Guemes Island, Anacortes

4645 Wharf St, Bow

### 2018 - 2023 CFP and TIP



# Capital Facilities Plan

County-Operated Capital Facilities

- Parks, Trails, and Recreation
- Contents
- <u>County-Operated</u>
   <u>Capital</u>
   <u>FacilitiesCounty Operated Capital</u>
   <u>FacilitiesCounty Operated Capital</u>
   <u>Facilities</u>
- Non-County Capital Facilities
- Dike and Drainage Districts
- Fire Districts
- Error! Not a valid result for table.Error! <u>Not a valid result for</u> table.School Districts
- Miscellaneous Services
- Public Sewer Providers
- Public Water Providers
- Bayview Ridge UGA
- <u>Revenue & Capacity</u>
   <u>AnalysisRevenue &</u>
   <u>Capacity</u>
   <u>Analysis</u>Revenue &
   <u>Capacity</u> Analysis

Facility	Acres	Location	County-Owned	Notes/Needs
Sharpe Park-Montgomery Duban Headlands	112	14692 Rosario Rd, Anacortes	yes	
Skagit Valley Playfields	30	2700 Martin Rd, Mount Vernon	yes	
Squires Lake Park & Trail	8	Old Hwy 99 N Rd (between Alger and S. Lake Samish Rd)	yes	
Swinomish Channel Boat Launch	3	SR 20 (under Berentson Bridge) Mt. Vernon	yes	
Tursi Trail Easement	<u>2.5</u>	South Fidalgo Island	<u>no</u>	
Young's Park	13	4243 Guemes Island Rd, Guemes Island, Anacortes	yes	
Total	<u>2234.5</u> 2232			



County-Operated Capital Facilities

- Parks, Trails, and Recreation
- Contents
- <u>County-Operated</u>
   <u>Capital</u>
   <u>FacilitiesCounty Operated Capital</u>
   <u>FacilitiesCounty Operated Capital</u>
   Facilities
- Non-County Capital Facilities
- Dike and Drainage Districts
- Fire Districts
- Error! Not a valid result for table.Error! Not a valid result for table.School Districts
- Miscellaneous Services
- Public Sewer Providers
- Public Water Providers
- Bayview Ridge UGA
- Revenue & Capacity
   AnalysisRevenue &
   Capacity
   AnalysisRevenue &
   Capacity Analysis

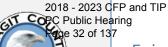
### Parks and Trails: Proposed Projects & Financing

All amounts are in thousands of dollars. See also Non-Motorized Transportation

ProjectsNon Motorized Transportation Projects on page 33. Amounts are in

thousands of dollars.

Project	Funding Source	FY2018	FY2019	FY2020	FY2021	FY2022	FY2023	Total
Indoor Recreation Facilities (capacity)	Real Estate Excise Tax	<del>5</del> 0	5	5	5	5	<u>5</u>	<del>30<u>25</u></del>
	Private Donations <u>Grant</u> Funding	0 <u>5</u>	0	0	0	0	<u>0</u>	0 <u>5</u>
Outdoor Recreation Facilities (capacity)	Real Estate Excise Tax <mark>Grant</mark> <u>Funding</u>	5	5	5	5	5	<u>5</u>	30
Skagit Valley Playfields	Real Estate Excise Tax	<del>10<u>150</u></del>	10	10	10	10	<u>10</u>	<del>120</del> 200
	Grant Funding	0	0	0	0	0	<u>0</u>	<del>700<u>0</u></del>
Clear Lake Beach	Real Estate Excise Tax	<del>25<u>10</u></del>	25	25	25	25	<u>25</u>	135
	Special Pathways	0	0	0	0	0	<u>0</u>	<u>100</u>
Howard Miller Steelhead Park	Real Estate Excise Tax	100	100	100	100	100	<u>100</u>	540 <mark>600</mark>
	Special Pathways	25	25	25	25	25	<u>25</u>	150
Northern State Recreation Area	Real Estate Excise Tax	<del>50</del> 250	50	50	50	50	<u>50</u>	<del>350<mark>500</mark></del>
	Special Pathways	25	25	25	25	25	<u>25</u>	150
	Grant Funding	500	<u>0</u>	<u>0</u>	<u>0</u>	<u>0</u>	<u>0</u>	500
System-wide Park Amenities & Infrastructure	Real Estate Excise Tax	<del>75<u>85</u></del>	75	75	75	75	<u>75</u>	<del>455<u>460</u></del>
	Special Pathways	25	25	25	25	25	<u>25</u>	<del>145<u>150</u></del>
Cascade Trail	Special Pathways	75	75	75	75	75	<u>75</u>	450
Padilla Bay Shore Trail	Special Pathways	25	25	25	25	25	<u>25</u>	150
Centennial Trail	Special Pathways	50	50	50	50	50	<u>50</u>	<del>350</del> 300
Highway 20 Trail	Special pathways	10	10	10	10	10	<u>10</u>	60
Pressentin Park	Real Estate Excise Tax	<del>10</del> <u>300</u>	10	10	10	10	<u>10</u>	<del>300<u>350</u></del>
	Grant Funding	300	<u>0</u>	<u>0</u>	<u>0</u>	<u>0</u>	<u>0</u>	<u>300</u>
Fair	Real Estate Excise Tax	<del>75<u>125</u></del>	75	75	75	75	<u>75</u>	450 <u>500</u>
Bayview Ridge	Special Pathways	0	0	0	0	0	<u>0</u>	<u>50</u>
	Impact Fees	5 <u>0</u>	5	5	5	5	<u>5</u>	<u>35<mark>25</mark></u>
Total		2065	595	595	595	595	595	50404



County-Operated Capital Facilities

Parks, Trails, and Recreation

- Contents
- <u>County-Operated</u>
   <u>Capital</u>
   <u>FacilitiesCounty Operated Capital</u>
   <u>Facilities</u>County Operated Capital
   Facilities
- Non-County Capital Facilities
- Dike and Drainage Districts
- Fire Districts
- Error! Not a valid result for table.Error! Not a valid result for table.School Districts
- Miscellaneous Services
- Public Sewer Providers
- Public Water Providers
- Bayview Ridge UGA

Revenue & Capacity
 <u>AnalysisRevenue &
 Capacity
 AnalysisRevenue &
 Capacity Analysis
</u>

### Fairgrounds: Facilities Inventory

The County Fairgrounds, at 1410 Virginia Street in Mount Vernon, consists of 14 acres of various building types and sizes totaling almost 47,000 square feet.

Facility	Sq Ft	Notes/Needs
Building A	2100	
Building B	2345	
Building C	4800	
Building D	8400	
Building E	5400	
Building F	5400	
Building G	2700	
Pavilion/Arena	6000	
2 Pavilion Attachments	9400	
ADA Restrooms	220	
Restrooms	450	
Horse Barn 1	5700	
Horse Barn 2	5700	
Exotics Building	900	Needs structural integrity evaluation
Arena/Grandstands	48180	
Stage	1345	
Tent Buildings	5760	
Feline Barn	450	
Ticket Booths	400	
Walter Street House	1212	
Total	116,862	All: inspect siding; check for structural issues

### Fairgrounds: Proposed Projects

#### Fairgrounds

There are no new buildings anticipated for the fairground through 2020-2021 unless a building is in need of replacement. Maintenance projects are anticipated to be budgeted at \$75,000 per annum. A long period of deferred maintenance has led to a lot of necessary work to keep the fair buildings and fairgrounds infrastructure operational. Roofs are being replaced, sewer lines are being repaired, water lines are being fixed, electrical poles are being exchanged, structural improvements are being made, and a variety of other projects are being 2018 - 2023 CFP and TIP CPC Public Hearing



## Capital Facilities Plan

County-Operated Capital Facilities

Parks, Trails, and Recreation

- Contents
- <u>County-Operated</u>
   <u>Capital</u>
   <u>FacilitiesCounty Operated Capital</u>
   <u>FacilitiesCounty Operated Capital</u>
   Facilities
- Non-County Capital Facilities
- Dike and Drainage Districts
- Fire Districts
- Error! Not a valid result for table.Error! <u>Not a valid result for</u> table.School Districts
- Miscellaneous Services
- Public Sewer Providers
- Public Water Providers
- Bayview Ridge UGA
- Revenue & Capacity
   AnalysisRevenue &
   Capacity
   AnalysisRevenue &
   Capacity Analysis

implemented. This funding is coming from cash reserve accounts for the fairgrounds. Many of the Park improvements will come from a combination of real estate excise tax funds, cash reserve funds, and grants. None is anticipated from general funds.

### Capacity Analysis

#### Parks

The practice of quantifying local levels of service to a national standard has not proven to be beneficial or justifiable by the National Recreation and Park Agency. Each city, county, or state's resources and needs are unique. Planning for parks services must arise from the abilities and goals of each individual jurisdiction. Because of this, the National Recreation and Park Agency has recently ceased publishing their level of service standards. There are many other-<u>dynamic</u> factors contributing to priorities/need in Skagit County. The Skagit County need assessments are found extrapolatedare extrapolated using public input, survey results, and staff knowledge of "use patterns", as well as level of service comparisons of other Washington State Counties. A combination of these contributory-factors are weighed and ultimately ranked as to their overall degree of need. These results, along with current and forecasted population numbers, are used to determine existing capacity and future needs. See the <u>2013</u><del>2012</del> Comprehensive Parks and Recreation Plan for a more thorough discussion of park and recreation facility needs assessments.

Most projects on the capital list could be construed more as "maintenance" projects. Most of <u>the</u> Park projects taken up in the past few years are based on building and infrastructural failure. For instance, a failing cinder block building was removed from Clear Lake and will be replaced in late 2017. Water and wastewater upgrades, electrical improvements, trail/roadway resurfacing, and other projects are generally prioritized by safety and health concerns. Other projects are occasionally prioritized by available resources, such as outside contributions of labor and/or funds. Projects can have a variety of funding sources, including real estate excise tax funds, special pathway funds, cash reserves, grants, partnership funds, volunteer labor, and other. We are in the process of exploring opportunities expanding our partnership with the Skagit Valley College to <u>meetobtain</u> some of our needs, including the construction of shared facilities. These facilities may include maintenance and office buildings and playfields. <u>- and other.</u>

The existing park inventory, proposed capacity and non-capacity projects identified in the CFP will allow for improved park utilization and provide adequate total park capacity for the next six years.



County-Operated Capital Facilities

Parks, Trails, and Recreation

- Contents
- <u>County-Operated</u>
   <u>Capital</u>
   <u>FacilitiesCounty Operated Capital</u>
   <u>FacilitiesCounty Operated Capital</u>
   Facilities
- Non-County Capital Facilities
- Dike and Drainage Districts
- Fire Districts
- Error! Not a valid result for table.Error! Not a valid result for table.School Districts
- Miscellaneous Services
- Public Sewer Providers
- Public Water Providers
- Bayview Ridge UGA

<u>Revenue & Capacity</u>
 <u>AnalysisRevenue &</u>
 <u>Capacity</u>
 <u>Analysis</u>Revenue &
 <u>Capacity</u>
 <u>Analysis</u>Revenue &
 <u>Capacity Analysis</u>

#### Fairgrounds

There are no standard national or regional levels of service recommended for fairgrounds. There are no additional facilities for the fairgrounds required through 20202021, although the exotics building may need to be evaluated for structural integrity and considered for replacement. Parks staff will be peeling back siding and checking all buildings for structural issues.



County-Operated Capital Facilities

Parks, Trails, and Recreation

- Contents
- <u>County-Operated</u>
   <u>Capital</u>
   <u>FacilitiesCounty-Operated Capital</u>
   <u>Facilities</u>County-Operated Capital
   Facilities
- Non-County Capital Facilities
- Dike and Drainage Districts
- Fire Districts
- Error! Not a valid result for table.Error! <u>Not a valid result for</u> table.School Districts
- Miscellaneous Services
- Public Sewer Providers
- Public Water Providers
- Bayview Ridge UGA

Revenue & Capacity
 AnalysisRevenue &
 Capacity
 AnalysisRevenue &
 Capacity Analysis

### Edison Clean Water District (Edison Sewer System)

Skagit County formed this district in 1995 under RCW 90.72 to improve the quality of the nearshore shellfish growing areas by providing wastewater treatment to the unincorporated Town of Edison. The District utilizes two pump stations to transport waste.

Formatted: Normal

	<u>E/FN</u>	Location	ltem	<u>Value (\$)</u>	Description
I	E	Pump Station 1	<u>Pump #1</u>	<u>10,000</u>	
	E	Pump Station 1	<u>Pump #2</u>	<u>10,000</u>	
	<u>FN</u>	Pump Station 1	<u>Pump #1</u>	<u>15,000</u>	Replace by 2023
	<u>FN</u>	Pump Station 1	<u>Pump #2</u>	<u>15,000</u>	Replace by 2027
	E	<u> Treatment Plant – Pump 2</u>	<u>Pump #1</u>	<u>5,000</u>	
	E	<u> Treatment Plant – Pump 2</u>	<u>Pump #2</u>	<u>5,000</u>	
	E	<u>Treatment Plant – Pump 2</u>	<u>Pump #3</u>	<u>5,000</u>	
	E	<u> Treatment Plant – Pump 2</u>	<u>Pump #4</u>	<u>5,000</u>	
	E	<u>Treatment Plant – Pump 2</u>	<u>Pump #5</u>	<u>5,000</u>	
	E	<u>Treatment Plant – Pump 2</u>	<u>Pump #6</u>	<u>5,000</u>	
	<u>FN</u>	<u>Treatment Plant – Pump 2</u>	<u>Pump #3</u>	<u>5,000</u>	Replace by 2020
	<u>FN</u>	<u> Treatment Plant – Pump 2</u>	<u>Pump #4</u>	<u>5,000</u>	Replace by 2023
	<u>FN</u>	<u>Treatment Plant – Pump 2</u>	<u>Pump #5</u>	<u>5,000</u>	Replace by 2027
	<u>FN</u>	<u>Treatment Plant – Pump 2</u>	<u>Pump #6</u>	<u>5,000</u>	Replace by 2027
	E	<u>Treatment Plant – Pump 2</u>	Computerized monitoring system	<u>50,000</u>	Replaced in 2016
	E	Gravel Filter Area	Tarp covering device	<u>5,000</u>	Installed in 2017
<u>rl</u>	<u>FN</u>	Gravel Filter Area	Tarp covering device	<u>5,000</u>	Replace in 2022

### System Description and Capital Facility Needs

Skagit County formed the Edison Clean Water District in 1995 under RCW 90.72 to improve the quality of the nearshore shellfish growing areas by providing wastewater treatment to the unincorporated Town of Edison. To this end, a Large On-Site Septic System (LOSS) was constructed. The District is a closedcontribution system consisting of a total of no more than 73 approved connections including six commercial sites, the Edison Elementary School, 10 future residential connections, and the remainder being active single family home connections.

(	Formatted: Font: 16 pt
-{	Formatted: Font: +Headings (Calibri Light), 16 pt
(	Formatted: Font: 16 pt
(	Formatted: Left
-{	Formatted: Font: 10 pt

2018 - 2023 CFP and TIP CPC Public Hearing Rege 36 of 137



## Capital Facilities Plan

County-Operated Capital Facilities

Parks, Trails, and Recreation

- Contents
- <u>County-Operated</u>
   <u>Capital</u>
   <u>FacilitiesCounty Operated Capital</u>
   <u>FacilitiesCounty Operated Capital</u>
   Facilities
- Non-County Capital Facilities
- Dike and Drainage Districts
- Fire Districts
- Error! Not a valid result for table.Error! Not a valid result for table.School Districts
- Miscellaneous Services
- Public Sewer Providers
- Public Water Providers
- Bayview Ridge UGA
- <u>Revenue & Capacity</u>
   <u>AnalysisRevenue &</u>
   <u>Capacity</u>
   <u>Analysis</u>Revenue &
   <u>Capacity Analysis</u>Revenue &
   <u>Capacity Analysis</u>

Each site has a 1,500 Septic Tank Effluent Pump (STEP) tank located on their lot and the commercial sites also have a 1,500 Grease Tank located on-site. Waste is pumped to the treatment facility consisting of a screening device, ultraviolet disinfectant bay, gravel filter and a seven-acre drainfield.

The system is monitored and controlled by a computerized system with performance data and alarm sensoring information sent electronically to the Burlington School District Maintenance Facility. Both District administration and system maintenance is performed by private firms under contract with Skagit County. Personnel from Skagit County Planning and Permitting provide coordination between the Clean Water Board and the County Commissioners.

All the STEP Tanks are owned and maintained by the District and except for routine maintenance and periodic replacement of the pumps located within the tanks, none of these assets are considered capital facilities for the County's Capital Facilities Plan. This also applies to the collection system (piping) that brings the waste from the sites to the treatment plant.

The District utilizes two pump stations to transport waste. The pumps within these stations are expected to be replaced within the next 10 years at a cost of approximately \$15,000 each.

There are six (6) pumps located at the treatment plant that moves the treated waste from the gravel filter to the drainfield. Two of these pumps have been recently replaced (2015) and the other four (4) will need to be replaced within the next 10 years. Each pump will cost approximately \$5,000 to replace, bringing the total replacement cost to \$20,000.

The computerized monitoring and reporting system was replaced in 2016 at a cost of \$50,000 and is expected to last approximately 10 years.

In 2017, a tarp covering device was installed over the gravel filter area to reduce the inflow of rainwater into the system. This covering will need to be replaced approximately every five (5) years at a cost of \$5,000 bringing the 10-year cost of replacement to \$10,000.



County-Operated Capital Facilities

#### Contents

- <u>County-Operated</u>
   <u>Capital</u>
   <u>FacilitiesCounty Operated Capital</u>
   <u>FacilitiesCounty Operated Capital</u>
   <del>Facilities</del>
- Non-County Capital Facilities
- Dike and Drainage Districts
- Fire Districts
- <u>Error! Not a valid</u> <u>result for table.Error!</u> <u>Not a valid result for</u> <u>table.School Districts</u>
- Miscellaneous Services
- Public Sewer Providers
- Public Water Providers
- Bayview Ridge UGA

 <u>Revenue & Capacity</u> <u>AnalysisRevenue &</u> <u>Capacity</u> <u>Analysis</u>Revenue & <u>Capacity Analysis</u>

### Solid Waste

Skagit County provides municipal and household solid waste disposal for citizens of Skagit County and its cities. Solid waste or garbage is hauled by rail to Roosevelt Regional Landfill in Klickitat County, Washington. Recycled materials are collected separately and then transported to a variety of local companies for further processing. Household Hazardous Waste and moderate risk waste (from local businesses) is collected at the Skagit County Recycling and Transfer Station where it is packed and shipped for recycling or storage in a hazardous waste landfill.

### Facilities Inventory

Facility Type		Sq Ft	Location	Capacity	Value
Sauk Transfer Station Solid Waste Facility			50796 Sauk Landfill Road, Concrete	4.5 lbs solid waste per person per day	
Clear Lake Compactor Site Solid Waste Facility			23202 Howey Road, Clear Lake	4.5 lbs solid waste per person per day	
Recycling and Transfer Station	Solid Waste Facility	23,000	14104 Ovenell Road, Mount Vernon	4.5 lbs solid waste per person per day	

#### Proposed Projects & Financing

Upgrades to the Ovenell Transfer Station completed in 2012 are expected to meet community needs for the next twenty years. Sweeper/Vactor waste facility construction was completed in 2015. The Sauk Transfer Station Paving Project was completed in 2015. Other existing facilities meet community needs for the planning period.

Upgrades to the Ovenell Transfer Station completed in 2012 are expected to meet community needs for the next twenty years. Sweeper/Vactor waste facility construction completed in 2015. Sauk Transfer Station Paving Project is due to be complete in summer 2015; paving approximately 5,000 square feet that is utilized for recycling area. Other existing facilities meet community needs for the planning period. Amounts are in thousands of dollars.

Project	Funding Source	FY2016	FY2017	FY2018	FY2019	FY2020	FY2021	Total	Notes/Description
None								0	



County-Operated Capital Facilities

✤ Stormwater Management

- Contents
- <u>County-Operated</u>
   <u>Capital</u>
   <u>Facilities<del>County-</del>
   Operated Capital</u>
   <u>Facilities</u>County Operated Capital
   Facilities
- Non-County Capital Facilities
- Dike and Drainage Districts
- Fire Districts
- Error! Not a valid result for table.Error! Not a valid result for table.School Districts
- Miscellaneous Services
   Public Sewer
- Providers
- Public Water Providers
- Bayview Ridge UGA
- <u>Revenue & Capacity</u>
   <u>AnalysisRevenue &</u>
   <u>Capacity</u>
   <u>Analysis</u>Revenue &
   <u>Capacity Analysis</u>

### Stormwater Management

Skagit County's drainage problems are interrelated and ongoing. Often, the source of a drainage problem is from surface water or runoff that has traveled from other parts of the County.

#### About the Drainage Utility

The Skagit County Drainage Utility funds, constructs, operates, and maintains many water-related projects including construction of pump stations, piping, tide gates, and ditching systems.

Managing the County's drainage problems can be very expensive, particularly if it involves capital improvements. Long-term solutions are often too costly for individual Drainage Districts or property owners to bear alone, and are unfair, many say, because surface water from other parts of the County can contribute to localized problems. In addition, one problem can't always be solved without creating or affecting other drainage concerns—nearby or many miles away. The Drainage Utility is a solution that addresses everyone's needs and shares the costs in an equitable manner.

#### What areas does the Drainage Utility serve?

The Drainage Utility encompasses all areas within Skagit County except for existing drainage districts, incorporated cities and towns, and federal and reservation lands.

#### What kinds of projects does the Drainage Utility fund?

Many water-related projects, ranging from construction of pump stations and piping to tide gates and ditching systems are eligible for Drainage Utility funding. Other eligible projects may deal with increased stormwater runoff from developed areas and the impacts of the increased runoff. While the Drainage Utility can address only drainage concerns, water quality issues related to stormwater might be corrected by a Drainage Utility project. Excessive sedimentation resulting from stormwater runoff could be corrected by a project that includes river and stream bank restoration to improve soil stability and reduce erosion and sediment transport.

## Will the Drainage Utility address all drainage problems in the County?

When drainage or stormwater problems are identified or reported, all are evaluated and prioritized to ensure that the most urgent needs are dealt with in an expedient manner. Criteria to evaluate and prioritize projects will include such things as public safety, liability, cost, actual or potential property damage, number of people affected, wildlife habitat impacts, and environmental considerations. Given the large number of problems identified, and the fixed financial resources, correction of some of the lower priority problems may not be undertaken, but the County reviews and assesses every problem reported.

#### Drainage Planning

The Drainage Utility plans projects to mitigate for increased stormwater runoff from areas of anticipated future development. The Drainage Utility also evaluates areas of frequent drainage concerns to develop regional solutions. Basin Watershed Management Plans are developed for these areas, which result in proposed capital facility projects with adequate capacity to handle stormwater for full future build-out, to ensure adequate capacity exists. CFP projects are reviewed during engineering and design for consistency with these drainage studies and plans.



# Capital Facilities Plan 2018-2023

County-Operated Capital Facilities

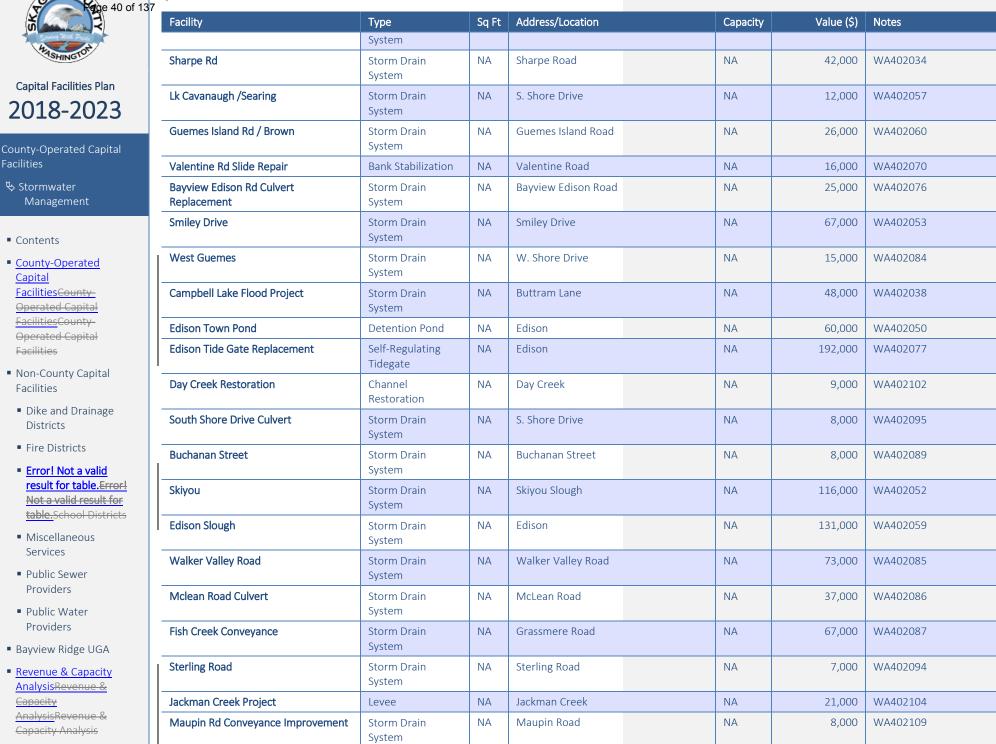
Stormwater Management

- Contents
- <u>County-Operated</u>
   <u>Capital</u>
   <u>FacilitiesCounty Operated Capital</u>
   <u>FacilitiesCounty Operated Capital</u>
   Facilities
- Non-County Capital Facilities
- Dike and Drainage Districts
- Fire Districts
- Error! Not a valid result for table.Error! <u>Not a valid result for</u> table.School Districts
- Miscellaneous Services
- Public Sewer Providers
- Public Water Providers
- Bayview Ridge UGA
- Revenue & Capacity
   <u>AnalysisRevenue &</u>
   <u>Capacity
   Analysis</u>Revenue &
   <u>Capacity Analysis</u>

### Drainage Utility Facilities Inventory

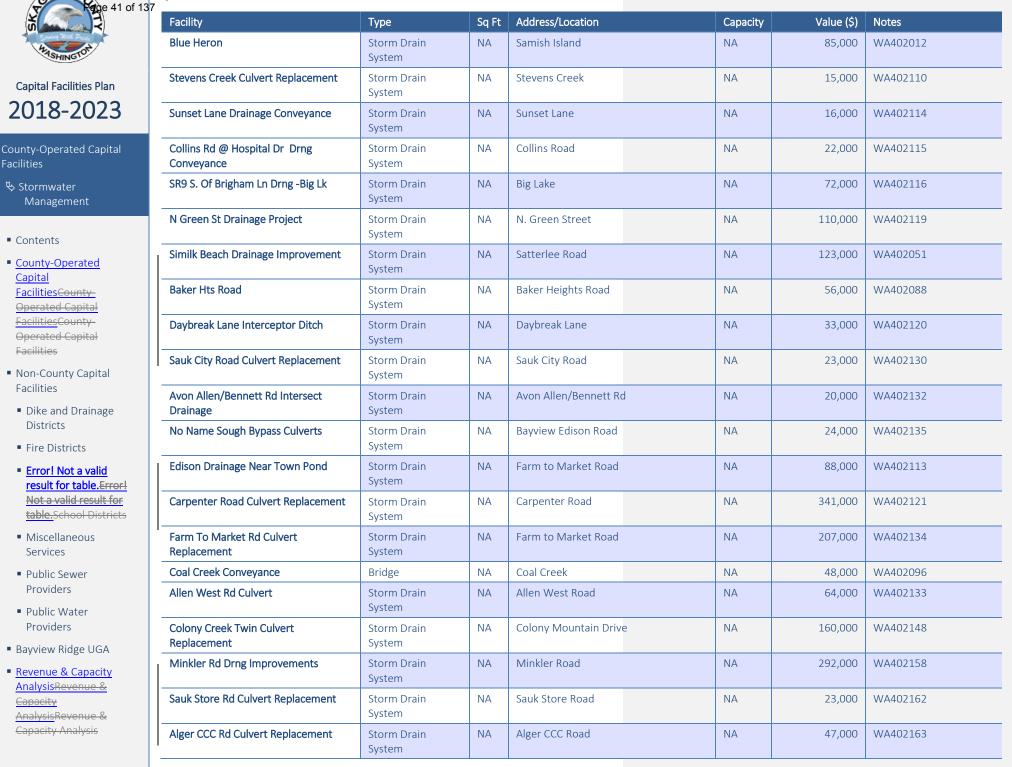
Facility	Туре	Sq Ft	Address/Location	Capacity	Value (\$)	Notes
South Burrows Bay Drainage Improvement	Storm Drain System	NA	Biz Point Rd, Rosario Rd, Madrona Drive	NA	1,366,000	WAC7101 / WA40201-C
Edison Slough Drainage Improvement	Storm Drain System	NA	Edison	NA	333,000	WAC7102 / WA40202-C
Whitecap Lane Drainage Improvement	Storm Drain System	NA	Whitecap Lane	NA	196,000	WA402006
Yokeko Drive Drainage Improvement	Storm Drain System	NA	Yokeko Drive	NA	13,000	WA402018
Hope Island/Snee-Oosh Drainage	Storm Drain System	NA	Hope Island Road	NA	448,000	WA402017
Pringle Street Drainage Improvement	Storm Drain System	NA	Pringle Street	NA	36,000	WA402023
Woodcrest Lane Drainage Improvement	Storm Drain System	NA	Woodcrest Lane	NA	8,000	WA402026
Big Lake Outfall Drainage Project	Storm Drain System	NA	N. Westview Road	NA	25,000	WA402035
Samish Island Drainage Project	Storm Drain System	NA	Samish Island Road	NA	22,000	WA402020
Fredrickson Road Drainage Improvement	Storm Drain System	NA	Fredrickson Road	NA	15,000	WA402027
Baker Lake Store Drainage Improvement	Storm Drain System	NA	SR 20	NA	20,000	WA402044
Edison II	Box Culvert	NA	W. Bow Hill Road	NA	268,000	WA402004
Guemes Island Road Drainage Improvement	Storm Drain System	NA	Guemes Island Road	NA	9,000	WA402036
Lk Cavanaugh/Hawkins Drainage Improvement	Storm Drain System	NA	S. Shore Drive	NA	6,000	WA402047
Edison Street Drainage Improvement	Storm Drain System	NA	Edison	NA	199,000	WA402028
Quaker Cove	Storm Drain System	NA	Gibralter Road	NA	45,000	WA402033
South Shore Culvert Improvement	Storm Drain System	NA	S. Shore Drive	NA	11,000	WA402065
Thunder Creek	Bank Stabilization	NA	SR 9	NA	18,000	WA402067
Eagle Street	Storm Drain System	NA	Eagle Street	NA	10,000	WA402007
Emmanuel Lane	Storm Drain System	NA	Emmanuel Lane	NA	177,000	WA402016
Fruitdale Rd	Storm Drain	NA	Fruitdale Road	NA	224,000	WA402008

T COPC Public Hearing



COPC Public Hearing

Facilities





# Capital Facilities Plan 2018-2023

County-Operated Capital Facilities

Stormwater Management

- Contents
- <u>County-Operated</u>
   <u>Capital</u>
   <u>FacilitiesCounty Operated Capital</u>
   <u>Facilities</u>County Operated Capital
   Facilities
- Non-County Capital Facilities
- Dike and Drainage Districts
- Fire Districts
- Error! Not a valid
   result for table.Error!
   Not a valid result for
   table.School Districts
- Miscellaneous Services
- Public Sewer Providers
- Public Water Providers
- Bayview Ridge UGA
- Revenue & Capacity
   AnalysisRevenue &
   Capacity
   AnalysisRevenue &
   Capacity Analysis

Facility	Туре	Sq Ft	Address/Location	Capacity	Value (\$)	Notes	
Gribble Creek Drainage Conveyance & Fish Passage	Storm Drain System	NA	SR 9	NA	30,400	WA402171	
S. Lyman Ferry Road Culvert	Storm Drain System	NA	S. Lyman Ferry Road	NA	23,500	WA402176	
Mill Town Culvert Replacement	Storm Drain NA System		Mill Town Road	NA	22,000	WA402177	
Wear Creek Conveyance Improvements	Storm Drain System	NA	Prairie Road	NA	26,000	WA402179	
Gibralter Road MP2.1 Cross-Culvert Connection	Storm Drain System	NA	Gibralter Road	NA	8,000	WA402184	
Edison Slough Culvert Replacements	Storm Drain System	NA	Bow Cemetery Road and Worline road	NA	510,000	WA402149	
North Similk Pump Replacement	nent Pump NA S		SR 20 near Christianson Road	NA	55,000	WA402174	
Dairy Tributary Culvert Replacement	Storm Drain System	NA	Northern State Recreation Area	NA	67,000	WA402173	
Hansen Creek Bridge Replacement	Bridge	NA	Northen State Recreation Area	NA	457,000	WA402131	
Childs Creek Conveyance and Acquisition	Property	NA	Childs Creek and SR20	NA	<del>135,000<u>157,000</u></del>	Est. cost, 2016 completionWA402211	
Britt Slough Pump Replacement	Pump	NA	Dike Road and Britt Road	NA	72,000	WA402206	
Helmick Road Culvert Replacement	Storm Drain System	NA	Helmick Road	NA	27,000	WA402205	
Bay Hill Detention Pond Fence Replacement	Pond	NA	Bay Hill Road	NA	16,000	WA402190	
		S. Skyridge Drive/Sahale Drive	NA	<del>200,000</del>	Est. cost, 2017 compl		
Total					7,776,900		



### County-Operated Capital Facilities

- Stormwater Management
- Contents
- <u>County-Operated</u>
   <u>Capital</u>
   <u>FacilitiesCounty Operated Capital</u>
   <u>FacilitiesCounty Operated Capital</u>
   Facilities
- Non-County Capital Facilities
- Dike and Drainage Districts
- Fire Districts
- Error! Not a valid result for table.Error! <u>Not a valid result for</u> table.School Districts
- Miscellaneous Services
- Public Sewer Providers
- Public Water Providers
- Bayview Ridge UGA
- <u>Revenue & Capacity</u>
   <u>AnalysisRevenue &</u>
   <u>Capacity</u>
   <u>Analysis</u>Revenue &
   <u>Capacity Analysis</u>

Drainage	Utility	Proposed	Projects	&	Financing
	o entrey			~	

The Drainage Utility is funded by a drainage assessment levied on properties outside of drainage districts. Amounts are in thousands of dollars.

	Project	Funding Source	FY2018	FY2019	FY2020	FY2021	FY2022	FY2023	Total	Notes/Description
	Salmon Beach Stormwater Infiltration Reduction	Drainage Utility	50	50	50	50	50	50	<del>250<u>300</u></del>	South Fidalgo
	Biz Point Conveyance and Detention Improvements	Drainage Utility	0	50	100	100	100	0	350	South Fidalgo
	North Del Mar Drive Conveyance Improvements	Drainage Utility	0	120	0	0	0	0	120	South Fidalgo
	Edison Slough Culvert Replacement – future	Drainage Utility	100	0	0	0	0	0	100	Edison Slough
	Bow Drainage Improvements	Drainage Utility	50	0	0	0	0	0	50	Bow
	Gardiner Pump Outfall Line Relocation	Drainage Utility	0	0	20	100	0	0	120	Gardner Rd
	Anderson Creek Property Acquisition	Drainage Utility	<u>150</u>	<u>0</u>	<u>0</u>	<u>0</u>	<u>0</u>	<u>0</u>	<u>150</u>	South Skagit Hwy
	Total		<del>200<u>350</u></del>	220	170	250	150	<u>150<mark>50</mark></u>	<del>990<u>1190</u></del>	



### Treatment and Flow Control Inventory

Text here

# Capital Facilities Plan

County-Operated Capital Facilities

Stormwater Management

Contents

<u>County-Operated</u>
 <u>Capital</u>
 <u>FacilitiesCounty Operated Capital</u>
 <u>Facilities</u>County Operated Capital
 Facilities

- Non-County Capital Facilities
- Dike and Drainage Districts
- Fire Districts
- Error! Not a valid result for table.Error! <u>Not a valid result for</u> table.School Districts
- Miscellaneous Services
- Public Sewer Providers
- Public Water Providers
- Bayview Ridge UGA

<u>Revenue & Capacity</u>
 <u>AnalysisRevenue &</u>
 <u>Capacity</u>
 <u>Analysis</u>Revenue &
 <u>Capacity Analysis</u>Revenue &
 <u>Capacity Analysis</u>

Parcel	Plat/Facility Name	Developer	Section Township Range	Address	Plans	Scheduled Maintenance
<u>Tract A</u>	<u>Bay Hill Village</u> Division I	Nolan Development	<u>02-34-03</u>	Peterson Rd/Bay Hill Rd, Mount Vernon	<u>YES</u>	<u>Annually</u>
<u>P83392</u>	<u>Seaview</u> Division I	McCorkle, George	<u>15-35-01</u>	Seaview Way/Rosario Rd, Anacortes	<u>No</u>	<u>Annually</u>
<u>P38211</u>	Burlington Road Shop Pond	Skagit County	<u>32-35-04</u>	550 County Shop Lane, Burlington	<u>Yes</u>	<u>Annually</u>
P21274	Transfer Station	Skagit County	<u>09-34-03</u>	14158 Ovenell Rd, Mount Vernon		<u>Annually</u>
P36851/P36852	Humane Society	Humane Society/Skagit County	<u>18-35-04</u>	18841 Kelleher Rd, Burlington	<u>Yes</u>	<u>None</u>
<u>P124613</u>	<u>Edison Town</u> <u>Pond</u>	Skagit County	<u>32-36-03</u>	<u>No address (adjacent to 5852 Farm to</u> Market Rd, Bow <u>)</u>	<u>Yes</u>	<u>Annually</u>
<u>P70969/P70970</u>	Concrete Shop	Skagit County	<u>09-35-08</u>	44510 Concrete Sauk Valley Rd, Concrete	<u>Yes</u>	<u>None</u>
<u>P25955</u>	<u>Continental</u> <u>Site/Rain</u> <u>Garden</u>	Skagit County	<u>17-34-04</u>	1800 Continental Pl, Mount Vernon	No	<u>Annually</u>
<u>P127553</u>	<u>Ferry</u>	<u>Skagit County</u>	<u>13-35-01</u>	500 Ave I, Anacortes	<u>Yes</u>	<u>Unknown</u>
<u>P38211</u>	Parks Op	<u>Skagit County</u>	<u>32-35-04</u>	500 County Shop Lane, Burlington	<u>Yes</u>	<u>None</u>
<u>P38211</u>	<u>Skagit Transit</u>	<u>Skagit County</u>	<u>32-35-04</u>	500 County Shop Lane, Burlington	<u>Yes</u>	<u>None</u>
<u>P37436</u>	<u>Skagit Food</u> <u>Distribution</u> <u>Center</u>	Skagit County	<u>25-35-04</u>	220 Michael St, Sedro-Woolley	<u>Yes</u>	<u>None</u>
<u>P99274</u>	Cascade Ridge	Johnson, Keith & Alison	<u>34-04-04</u>		<u>Yes</u>	<u>Annually</u>

Comment [RW4]: Add description of what these items are



County-Operated Capital Facilities

- Contents
- <u>County-Operated</u>
   <u>Capital</u>
   <u>FacilitiesCounty Operated Capital</u>
   <u>FacilitiesCounty Operated Capital</u>
   <u>Facilities</u>
- Non-County Capital Facilities
- Dike and Drainage Districts
- Fire Districts
- Error! Not a valid result for table.Error! Not a valid result for table.School Districts
- Miscellaneous Services
- Public Sewer Providers
- Public Water Providers
- Bayview Ridge UGA
- <u>Revenue & Capacity</u>
   <u>AnalysisRevenue &</u>
   <u>Capacity</u>
   <u>Analysis</u>Revenue &
   <u>Capacity</u> Analysis

### Transportation

#### Facilities Inventory

In addition to the facilities described below, this Plan incorporates by reference <u>the 2013-2017</u> Fourteen-Year Ferry Capital Improvement Plan, which contains an inventory of ferries, ferry terminals, docks, parking, and other ferry facilities.

Facility	Туре	Sq Ft	Address/Location Formatted T	able	
Road Support Facilities (Burlington Comple	ex)				
West Truck Shed/Fuel Island/Main Office	Operations	7,800	201 E. Avon, Burlington	Administration, fueling station, truck storage	586,1
East Truck Shed	Storage	5,000	201 E. Avon, Burlington	Truck storage	13,1
Old Shop Building	Shop	6,720	201 E. Avon, Burlington	County surplus supply storage	3,6
New Wash Rack	Shop	900	201 E. Avon, Burlington	Vehicle wash area	50,0
Ferry Building	Storage	2,880	201 E. Avon, Burlington	Storage	250,0
Sign Shop	Shop	3,400	201 E. Avon, Burlington	Sign construction and storage	243,4
Mechanic Shop ER&R	Maintenance	12,450	201 E. Avon, Burlington	Vehicle maintenance and rental equipment	1,762,0
Sand and Salt Bunker	Storage	3,500	201 E Avon, Burlington	Storage	90,0
TOTAL					<u>2,998,</u>
Concrete Shop Facility (Concrete Shop)					
Shop and Truck Shed Building	<u>Shop / Storage</u>	<u>3,072</u>	44510 Concrete-Sauk Valley Rd, Concrete	Equipment maintenance and storage	<u>105,</u>
Sand and Salt Bunker	<u>Storae</u>	<u>2,800</u>	44510 Concrete-Sauk Valley Rd, Concrete	Storage of sand and salt	<u>86,</u>
Ferry Facilities					
M/V Guemes Vessel	Ferry	NA	NA	124′, built 1979, 99 Passengers, 21 Cars	3,412,
Anacortes Landing	Dock	NA	500 I Avenue, Anacortes	NA	1,368,
	Transfer Span/Machinery	NA	500 I Avenue, Anacortes	NA	1,317,0
	Breakwater	NA	500 I Avenue, Anacortes	NA	200,
	Dolphins/Wingwalls	NA	500 I Avenue, Anacortes	NA	1,100,
	Head Frame and Towers	NA	500 I Avenue, Anacortes	NA	100,
	Terminal Buildings(s)	2,800	500 I Avenue, Anacortes	Passenger waiting room, office, mechanic shop	778,
	Parking Lots	48,913	500 I Avenue, Anacortes	74 parking spaces	1,067,
	Walkway	NA	500 I Avenue, Anacortes	NA	68,
Guemes Island Landing	Dock	NA	Guemes Island Road	NA	1,424,
	Transfer Span/Machinery	NA	Guemes Island Road	NA	1,317,
	Dolphins/Wingwalls	NA	Guemes Island Road	NA	954,

ade 46 of 137

	Facility	Туре	Sq Ft	Address/Location Formatted T	able	
Service 20100 Prove		Head Frame and Towers	NA	Guemes Island Road	NA	100,000
HASHINGTON		Passenger Shelter	50	Guemes Island Road	NA	1,000
Capital Facilities Plan		Parking Lot	37,500	Guemes Island Road	100 parking spaces	150,100
2018-2023	Total					<del>16,550,059</del>

County-Operated Capital Facilities

♥ Transportation

Contents

- County-Operated Capital FacilitiesCounty-**Operated Capital** FacilitiesCounty-**Operated Capital** Facilities
- Non-County Capital Facilities
- Dike and Drainage Districts
- Fire Districts
- Error! Not a valid result for table.Error! Not a valid result for table.School Districts
- Miscellaneous Services
- Public Sewer Providers
- Public Water Providers
- Bayview Ridge UGA
- Revenue & Capacity AnalysisRevenue & Capacity AnalysisRevenue & Capacity Analysis

### **Proposed Projects & Financing**

#### **Road Projects**

In addition to the projects described below, this Capital Facilities Plan incorporates by reference the Skagit County 20186-20231 Transportation Improvement Program ("TIP") proposed as part of the CFP update, required by RCW 36.81.121 and WAC 136-15. The Road Fund is funded primarily by the road levy and also includes grants, motor vehicle fuel tax, tax from timber sales, and other formulaically distributed revenues. Amounts are in thousands of dollars.

Project	Funding Source	FY2018	FY2019	FY2020	FY2021	FY2022	2 FY2023 Total		Notes/Description
Burlington Complex	Road Fund	0	<del>200<u>0</u></del>	0 <u>200</u>	0	0	<u>0</u>	200	Add equipment storage pole building
Concrete Shop Building	Road Fund	<u>0</u>	0	0	<del>250<u>0</u></del>	<del>0</del> 250	<u>0</u>	250	Remove shop building, build pole building
Concrete Shop Parking Lot	Road Fund	<del>100<u>0</u></del>	0 <u>150</u>	0	0	0	<u>0</u>	<del>100<u>150</u></del>	Pave 32,160 sq ft parking lot
Marblemount Shop Complex	Road Fund	<u>20</u>	0	<u>150</u>	0	0	<u>0</u>	<del>15<u>20</u></del>	Fence property
Total		<del>100<u>20</u></del>	<del>200<u>150</u></del>	<del>015</del> 200	<del>250<u>0</u></del>	0 <u>250</u>	<u>0</u>	<del>565<u>620</u></del>	

#### Non-Motorized Transportation Projects

RCW 36.81.121 requires the TIP "include proposed road and bridge construction work...deemed appropriate," but also "include any new or enhanced bicycle or pedestrian facilities identified pursuant to" the Comprehensive Plan transportation element, "or other applicable changes that promote nonmotorized transit."

Moreover, RCW 36.81.121(2) requires that the TIP include "information as to how a county will expend its moneys, including funds...for nonmotorized transportation purposes" and subsection (3) requires that the TIP "contain information as to how a county shall act to preserve railroad right-of-way in the event the railroad ceases to operate in the county's jurisdiction."

The Board of County Commissioners has directed through Skagit County Comprehensive Plan Transportation Element policy 8A-6.3 that the TIP fully comply with the statute by including any capital project anticipated in the next six



County-Operated Capital Facilities

Transportation

Contents

- <u>County-Operated</u>
   <u>Capital</u>
   <u>FacilitiesCounty-</u>
   <u>Operated Capital</u>
   <u>FacilitiesCounty-</u>
   Operated Capital
   Facilities
- Non-County Capital Facilities
- Dike and Drainage Districts
- Fire Districts
- Error! Not a valid result for table.Error! <u>Not a valid result for</u> <u>table.School Districts</u>
- Miscellaneous Services
- Public Sewer Providers
- Public Water Providers
- Bayview Ridge UGA
- <u>Revenue & Capacity</u>
   <u>AnalysisRevenue &</u>
   <u>Capacity</u>
   <u>Analysis</u>Revenue &
   <u>Capacity Analysis</u>

years that is for a trail intended for non-motorized transportation. Parks and Recreation Department capital projects for trails, other than those wholly within a park, must be included in the TIP.

#### Anacortes-Guemes Ferry

Skagit County performs capital planning for the ferry between Anacortes and Guemes Island through the Fourteen-Year Ferry Capital Improvement Plan required by RCW 36.54.015 and already incorporated into this Capital Facilities Plan by reference. Improvements to the ferry system are also included in the Transportation Improvement Program.

-{	Comment [KJ5]: Yes link is current
-{	Comment [RW6]: Is this link current?
	Field Code Changed

	Project	Funding Source	FY2018	<u>FY2019</u>	<u>FY2020</u>	<u>FY2021</u>	<u>FY2022</u>	<u>FY2023</u>	<u>Total</u>	Notes/Description
	Guemes Ferry Replacement Project #ESMVGUEMES	<u>Ferry Boat</u> Discretionary & Local Funds	<u>1,825,000</u>							<u>Design</u>
	Guemes Ferry Replacement Project #ESMVGUEMES	TBD – Federal Allocations/Federa I or State Grants & Local Funds		<u>10,200,000</u>						<u>Construction</u>
	M/V GUEMES Re-Power	<u>TBD – Federal</u> <u>Allocations/Federa</u> <u>I or State Grants &amp;</u> <u>Local Funds</u>					<u>3,500,000</u>			Re-Power Engine/Outdrive Packages if Ferry Replacement Project is not viable and funded.
<mark>rl</mark> F	<u>Transfer Span/Machinery –</u> Guemes Island Landing	<u>TBD – Federal</u> <u>Allocations/Federa</u> <u>I or State Grants &amp;</u> <u>Local Funds</u>						<u>2,000,000</u>		Replace Transfer Span Tower & Associated Machinery at Guemes Island Landing
	<u>Total</u>	-	<u>1,825,000</u>	<u>10,200,000</u>			<u>3,500,000</u>	<u>2,000,000</u>	<u>17,525,000</u>	



**County-Operated Capital** Facilities

♥ Transportation

- Contents
- County-Operated Capital FacilitiesCounty-**Operated Capital** FacilitiesCounty-**Operated Capital** Facilities
- Non-County Capital Facilities
- Dike and Drainage Districts
- Fire Districts
- Error! Not a valid result for table.Error! Not a valid result for table.School Districts
- Miscellaneous Services
- Public Sewer Providers
- Public Water Providers
- Bayview Ridge UGA
- Revenue & Capacity AnalysisRevenue & Capacity AnalysisRevenue & **Capacity Analysis**

### **Capacity Analysis**

#### Roadways

The Growth Management Act requires level of service ("LOS") standards for both highways and transit services. The GMA requires that each jurisdiction's LOS standards be coordinated within the region and be supported by local ordinance, but the standards and the methods used are up to the local jurisdictions.

The Skagit County Transportation Systems Plan includes a methodology and set of standards for determining project priority. These standards represent a compilation of criteria derived from the following sources:

- Highway Capacity Manual .
- Categories of Traffic Flow .
- Road Segments .
- Intersections .

The standards will help determine concurrency (i.e., balance) between transportation and land use elements of the County's Comprehensive Plan, as required by GMA. The County has four choices if it finds the standards cannot be met:

- Modify the land use plan, placing tighter controls on the amount and ٠ type of development to minimize traffic.
- Construct additional transportation facilities to support increased travel demand from new development.
- Implement Transportation Demand Management measures. ٠
- Relax the level of service standards. The County can accept lower levels . of service to encourage further growth and minimize the need for additional transportation facilities.

GMA requires the County to use level of service standards to prioritize transportation projects. The general focus of levels of service is on traffic problems and the alleviation of congestion. This is different from the traditional focus of the county's priority Array, which emphasizes safety and the physical characteristics of the roadway. Because of the two legal requirements, Skagit County now uses both a LOS methodology and a priority Array methodology for road project programming. The use of these two types of methodologies provides a balanced approach.



County-Operated Capital Facilities

♥ Transportation

- Contents
- <u>County-Operated</u>
   <u>Capital</u>
   <u>FacilitiesCounty Operated Capital</u>
   <u>FacilitiesCounty Operated Capital</u>
   <del>Facilities</del>
- Non-County Capital Facilities
- Dike and Drainage Districts
- Fire Districts
- Error! Not a valid result for table.Error! <u>Not a valid result for</u> table.School Districts
- Miscellaneous Services
- Public Sewer Providers
- Public Water Providers
- Bayview Ridge UGA
- <u>Revenue & Capacity</u>
   <u>AnalysisRevenue &</u>
   <u>Capacity</u>
   <u>Analysis</u>Revenue &
   <u>Capacity Analysis</u>

#### Anacortes-Guemes Ferry

The Guemes Island Ferry level of service standards are based on vessel carrying capacity criteria, which are described in the County's 2003 TSP.

#### Conclusion

Skagit County Code 14.28.110 requires the County Engineer to annually produce a concurrency report for County roads. That report is made available at <a href="https://www.skagitcounty.net/cfp">www.skagitcounty.net/cfp</a> <a href="https://www.skagitcounty.net/Departments/PublicWorksEngineering/programsm">https://www.skagitcounty.net/Departments/PublicWorksEngineering/programsm</a> <a href="https://www.skagitcounty.net/Departments/PublicWorksEngineering/programsm">https://www.skagitcounty.net/Cfp</a> <a href="https://www.skagitcounty.net/Departments/PublicWorksEngineering/programsm">https://www.skagitcounty.net/Departments/PublicWorksEngineering/programsm</a> <a href="https://www.skagitcounty.net/Departments/PublicWorksEngineering/programsm">www.skagitcounty.net/Departments/PublicWorksEngineering/programsm</a> <a href="https://www.skagitcounty.net/Departments/PublicWorksEngineering/programsm">https://www.skagitcounty.net/Departments/PublicWorksEngineering/programsm</a> <a href="https://www.skagitcounty.net/Departments/PublicWorksEngineering/programsm">https://www.skagitcounty.net/Departments/PublicWorksEngineering/programsm</a> <a href="https://www.skagitcounty.net/Departments/PublicWorksEngineering/programsm">https://www.skagitcounty.net/Departments/PublicWorksEngineering/programsm</a> <a href="https://www.skagitcounty.net/Departments/PublicWorksEngineering/programsm">https://www.skagitcounty.net/Departments/PublicWorksEngineering/programsm</a> <a href="https://www.skagitcounty.net/Departments/PublicWorksEngineering/programsm">https://www.skagitcounty.net/Departments/PublicWorksEngineering/programsm</a> <a href="https://www.skagitcounty.net/Departments/PublicWorksEngineering/programsm">https://www.skagitcounty.net/Departments/PublicWorksEngineering/programsm</a> <a href="https://www.skagitcounty.net/Departments/PublicWorksEngineering/PublicWorksEngineering/PublicWorksEngineering/PublicWorksEngineering/PublicWorksEngineering/PublicWorksEngineering/PublicWorksEnging/PublicWorksEngineering/PublicWorksEngineering/P

The current County road inventory and CFP projects will enable the County road system to continue meeting the requirements for road standards found in <u>SCC</u> <u>14.28.060</u>, Transportation Concurrency.

Comment [SP7]: No further updates.

2018 - 2023 CFP and TIP PC Public Hearing Page 50 of 137



## Capital Facilities Plan

Non-County Capital Facilities

Contents

<u>County-Operated</u>
 <u>Capital</u>
 <u>FacilitiesCounty Operated Capital</u>
 <u>FacilitiesCounty Operated Capital</u>
 <del>Facilities</del>

- Non-County Capital Facilities
- Dike and Drainage Districts
- Fire Districts
- Error! Not a valid
   result for table.Error!
   Not a valid result for
   table.School Districts
- Miscellaneous Services
- Public Sewer Providers
- Public Water Providers
- Bayview Ridge UGA
- <u>Revenue & Capacity</u>
   <u>AnalysisRevenue &</u>
   <u>Capacity</u>
   <u>Analysis</u>Revenue &
   <u>Capacity Analysis</u>

## Non-County Capital Facilities

#### Overview

Adequate infrastructure, whether owned and controlled by Skagit County, or by non-County service providers, helps to promote economic development, support a high quality of life, and attract business investment.

Capital facilities and service levels for cities, towns, and the provision of water service, fire service, schools, sewer service, dikes, drainage facilities, hospitals, libraries, and port property development are the responsibility of other agencies that are outside the ownership and beyond the control of Skagit County. Even though the County does not own these facilities, it must include them in its Capital Facilities Plan.<sup>5</sup> (The County does not need to include those facilities owned by the cities.<sup>6</sup>)

Inclusion of non-County capital improvement projects in the County's Capital Facilities Plan helps provide:

- a regional context for the provision of capital facilities, and
- continuing coordination and cooperation among the many service providers in the county.

#### However, inclusion **does not imply**:

- County approval or disapproval of the plans or the levels of service, or
- County responsibility for providing these non-County capital facilities.

GMA requires the County to consider these other facility providers' plans and to recognize their facilities and service needs when adopting the County's Comprehensive Plan. If the County did not include those capital facilities owned by other public entities in its inventory, the County would be without the information necessary to assess whether the capital facilities are adequate.

Skagit County adopts many of the plans developed by special-purpose districts by reference. To complete this inventory, a county must do more than simply incorporate the capital facilities plans of all those publicly owned entities.<sup>7</sup> The County must "review the entire program in a coordinated manner to ensure consistency and achieve the goals and requirements of the Act."<sup>8</sup> When system plans or master plans from other service providers are adopted by reference, WAC 365-196-415(4) requires the county to do the following:



Non-County Capital Facilities

- Contents
- <u>County-Operated</u>
   <u>Capital</u>
   <u>FacilitiesCounty-</u>
   <u>Operated Capital</u>
   <u>FacilitiesCounty-</u>
   Operated Capital
   <del>Facilities</del>
- Non-County Capital Facilities
- Dike and Drainage Districts
- Fire Districts
- <u>Error! Not a valid</u> <u>result for table.Error!</u> <u>Not a valid result for</u> <u>table.School Districts</u>
- Miscellaneous Services
- Public Sewer Providers
- Public Water Providers
- Bayview Ridge UGA
- <u>Revenue & Capacity</u>
   <u>AnalysisRevenue &</u>
   <u>Capacity</u>
   <u>AnalysisRevenue &</u>
   <u>Capacity Analysis</u>

(a) Summarize the information within the capital facilities element;

(b) Synthesize the information from the various providers to show that the actions, taken together, provide adequate public facilities; and

(c) Conclude that the capital facilities element shows how the area will be provided with adequate public facilities.

The County is **not** required to include location and funding plans for expansions of capital facilities that it does not own, but is required to include an inventory and assessment of future needs.<sup>9</sup>

Inclusion of certain capital improvement projects in the County's Capital Facilities Plan, or Overall Economic Development Plan is also a requirement of RCW 82.14.370, which authorizes a distressed county sales and use tax. The specific use of these funds must be capital in nature and should encourage economic development.

#### Districts Not Included

Some notable special purpose districts are not included in this section of the CFP because they do not provide services necessary for development, e.g.:

- Port of Anacortes
- Port of Skagit
- Cemetery districts

### Cities and Towns

The following Capital Facilities Plans are incorporated by reference into this CFP as required for the County's collection of impact fees for development within municipal urban growth areas:

- <u>City of Burlington 20137-201822</u> Capital Improvement Program
- City of Mount Vernon 2018-2023 Capital Improvement Plan
- <u>City of Sedro-Woolley 2016 Comprehensive Plan Parks and Recreation Element</u>
- <u>City of Sedro-Woolley 20187-20232 Six Year Transportation Improvement</u>
   <u>Program</u>

### Documents Available on Website

The documents from external agencies incorporated by reference into this CFP are available on the County's CFP website at www.skagitcounty.net/cfp. $^{10}$ 



Non-County Capital Facilities

♥ Overview

- Contents
- County-Operated Capital FacilitiesCounty-**Operated Capital** FacilitiesCounty-**Operated Capital** Facilities
- Non-County Capital Facilities
- Dike and Drainage Districts
- Fire Districts
- Error! Not a valid result for table.Error! Not a valid result for table.School Districts
- Miscellaneous Services
- Public Sewer Providers
- Public Water Providers
- Bayview Ridge UGA
- Revenue & Capacity AnalysisRevenue & Capacity AnalysisRevenue & Capacity Analysis

### Maps

Maps in this plan were provided by the Skagit County Geographic Information Systems department. More maps are available online from the GIS Map Gallery.

### Timing

Many public entities update their capital facility plans during the same time of the year as the County, concurrent with their own annual budget processes. This means that, often, updated non-County capital facilities plans are in draft form and not be available as final documents until after the County has released its own Capital Facilities Plan for public review, or after adoption of the plan. The County does what it can to coordinate the timing of capital facilities planning among these many public entities, but may not always be able to include the most up-todate information available.

#### NOTES

- RCW 36.70A.070(3)(a); Achen v. Clark County, WWGMHB 95-2-0067 (Final Decision and Order, Sept. 20, 1995); Durland v. San Juan County, WWGMHB 00-2-0062 (Final Decision and Order, May 7, 2001).
- 6 If the city's facilities are included in a different comprehensive plan. Achen. 95-2-0067. 7
- Achen, 95-2-0067 (FDO 9/20/05).
- <sup>8</sup> Id. See also Achen v. Clark County, WWGMHB 95-2-0067 (Compliance Order Dec. 17, 1997).
- Sky Valley, 95-3-0068c (FDO 3/12/96); Wenatchee Valley Mall Partnership, 96-1-0009 (FDO 12/10/96). See also Durland, 00-2-0062 (FDO 5/7/01).
- <sup>10</sup> A "comprehensive plan should either contain the relevant information from non-county owned capital facilities or reference the information clearly so that it is accessible to the public." Skagit County Growthwatch v. Skagit County, Case No. 07-2-0002, FDO at 20 (Aug. 6, 2007)



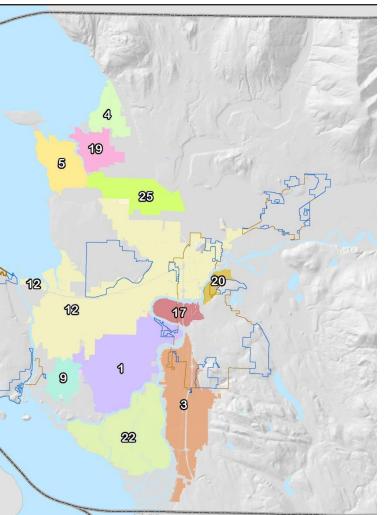
Non-County Capital Facilities

- Dike and Drainage Districts
- Contents
- <u>County-Operated</u>
   <u>Capital</u>
   <u>FacilitiesCounty-</u>
   <u>Operated Capital</u>
   <del>FacilitiesCounty-</del>
   <del>Operated Capital</del>
   <del>Facilities</del>
- Non-County Capital Facilities
- Dike and Drainage Districts
- Fire Districts
- Error! Not a valid result for table.Error! <u>Not a valid result for</u> table.School Districts
- Miscellaneous Services
- Public Sewer Providers
- Public Water Providers
- Bayview Ridge UGA
- <u>Revenue & Capacity</u>
   <u>AnalysisRevenue &</u>
   <u>Capacity</u>
   <u>Analysis</u>Revenue &
   <u>Capacity Analysis</u>

### Dike and Drainage Districts

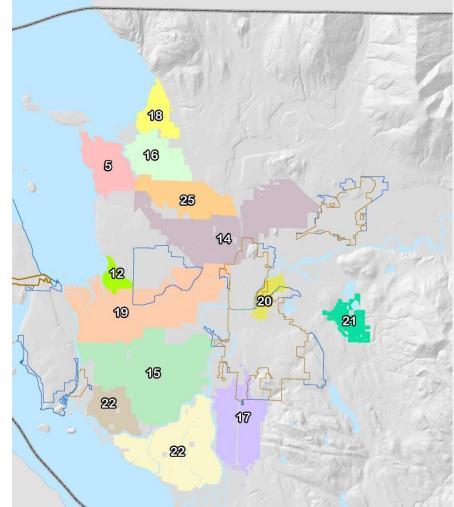
Skagit County is served by a mix of special purpose districts that build and maintain dikes and drainage systems. Some districts overlap, or some perform both functions. On the map below, districts generally referred to as "drainage districts" appear on the left, and "dike districts" on the right.

### Skagit County Dike District Assessment Areas



Comment [RW8]: You may need to ask GIS if these maps are current. Comment [KJ9]: Maps have been updated

## Skagit County Drainage District Assessment Areas





Nc

#### Facilities Inventory

Dike District 8 and Drainage District 8 were both consolidated into Dike District 12 in November 2003 by County Resolution R20030385. Dike District 25 has the same footprint as Drainage District 25. NA=data not available

In the second column, E=existing facility and FN=future need.

on-County Capital		District	E/FN	Facility	Location	Value (\$)	Description	
acilities		Dike District 01	E	Dike System	8.26 miles along the west bank of Skagit River from Avon to the North Fork	<del>215,000,000<u>214,995,500</u></del>	Currently operating at capacity for a 35-50 year flood event	
Districts			E	Dike Building	Behrens Millet Rd	125,000	Pole building	
Contents			E	Flood Fighting Equipment	Behrens Miller Rd	125,000	Inside dike building	
<u>County-Operated</u> Capital			E	Building	Kamb Rd (Ken Browns)	20,000	Pole building	
<u>FacilitiesCounty</u> Operated Capital			<u>FN</u>	Seepage Berm	South end of Beavermarsh	<u>35,000</u>	Project will strengthen dike. Estimated completion 2018	
<u>Facilities</u> County- Operated Capital Facilities			<u>FN</u>	<u>Seepage Berm</u>	<u>Shane</u>	<u>300,000</u>	Project will strengthen dike Estimated completion 2017/18	
Non-County Capital			<u>FN</u>	Property Acquisition	Westside of Mt. Vernon on land side of dike system	<u>500,000</u>	Estimated completion 2017-202	
Facilities		Dike District 03	E	Building	20890 Dike Rd	210,000	District headquarters	
<ul> <li>Dike and Drainage Districts</li> </ul>			E	Flood Return	North of levy at Fisher Slough	NA	Concrete structure	
			E	Three Floodgates	Pioneer Hwy at Fisher Slough	NA	14"	
Fire Districts		Dike District 04	Е	Dike	See map	NA	2.5 miles	
Error! Not a valid result for table.Error!		Dike, Drainage, and Irrig	E	Dike	Padilla Bay	NA	4 miles	
Not a valid result for		Dist 05	E	Dike	Samish Bay	NA	2 miles	
table.School Districts			E	Levee	Samish River	NA	3 miles	
<ul> <li>Miscellaneous</li> </ul>			E	Pump	P1	NA	16" Cascade	
Services			E	Pump	P2	NA	16" Cascade	
<ul> <li>Public Sewer</li> <li>Providers</li> </ul>			E	Tidegate	Т36	NA	48"	
			E	Tidegates	Т37	NA	4-48"	
<ul> <li>Public Water</li> <li>Providers</li> </ul>			E	Flood Return	F38	NA	4-48"	
Bayview Ridge UGA			E	Tidegate	T40	NA	36"	
Revenue & Capacity Analysis <del>Revenue &amp;</del>			E	Tidegate	T42	NA	12"	
			E	Drain Vault	V1	NA	4' x 4'	
Capacity		Dike District 09	E	Dike	Sullivan Slough	NA	NA	
<u>Analysis</u> Revenue & Capacity Analysis		Dike, Drainage, and Irrig	E	Levee	Along Skagit River	NA	7 miles	
,,		Dist 12	E	Valut/Flood Gate Bennett and Pulver Rds N		NA	Gages Slough outfall flap gate	

District

CPC Public Hearing

# Capital Facilities Plan 2018-2023

SHING

Non-County Capital Facilities

- Dike and Drainage Districts
- Contents

<u>County-Operated</u>
 <u>Capital</u>
 <u>FacilitiesCounty Operated Capital</u>
 <u>FacilitiesCounty Operated Capital</u>
 Facilities

- Non-County Capital Facilities
- Dike and Drainage Districts
- Fire Districts
- Error! Not a valid
   result for table.Error!
   Not a valid result for
   table.School Districts
- Miscellaneous Services
- Public Sewer Providers
- Public Water Providers
- Bayview Ridge UGA

Revenue & Capacity
 AnalysisRevenue &
 Capacity
 AnalysisRevenue &
 Capacity Analysis

E/FN	Facility	Location	Value (\$)	Description	
E	Sea Dike	Swinomish Channel	NA	1.5 miles	
E	Sea Dike	Big Indian Slough	NA	3 miles	
Е	Sea Dike	Little Indian Slough	NA	1 mile	
Е	Sea Dike	Telegraph Slough	NA	2 miles	
E	Sea Dike	Padilla Bay	NA	2 miles	
Е	Pump Station	No Name Slough	NA	1-25 HP and 1-50hp	
E	Tide Gates	Telegraph Slough	NA	2 - 24"	
E	Tide Gates	Little Indian Slough	NA	2 – 30"	
E	Tide Gate	Little Indian Slough	NA	1-24"	
E	Tide Gate	Indian Slough, Ben Welton Property	NA	1-24"	
E	Tide Gates	T79, No Name Slough	NA	2 – 30"	
E	Tide Gate	T80, No Name Slough	NA	1-24"	
E	Tide Gate	T81, No Name Slough	NA	1-48"	
E	Pump Station	P44, Padilla Bay	NA		
E	Flood Gate	Skagit River – City of Burlington	NA	32"	
E	Flood Gate	Skagit River – City of Burlington	NA	32"	
E	Tide Gates	T45	NA	4 gates	
E	Parcel 62853, bldg A&B	1317 Anacortes St.	1,711,500	Building A – 60' x 140'; Building B – 60' x 240'	
E	Parcel 70430	17132 Bennett Rd	407,300	1.46 acres	
E	Parcel 70412	17232 Avon St	217,900	0.35 acres	
E	Parcel 90568	17242 Avon St	115,700	0.49 acres	
E	Parcel 70414	17246 Bennett Rd	143,800	0.33 acres	
E	Parcel 21553	17376 Bennett Rd	124,900	0.33 acres	
Е	Parcel 21555	17406 Bennett Rd #E	193,900	NA	
E	Parcel 21553	17376 Bennett Rd	124,900	0.33 acres	
E	Parcel 21554	17388 Bennett Rd	129,200	0.32 acres	
E	Parcel 21551	17464 Bennett Rd	118,300	0.91 acres	
E	Parcel 70456	17436 Bennett Rd	180,700	0.52 acres	
E	Parcel 21610	17032 Dunbar Rd	430,800	16.52 acres	
Е	Parcel 21548	13678 Main St	72,200	0.42 acres	
E	Parcel 21550	13666 Main St	<del>130,000<u>60,000</u></del>	0.39 acres	
E	Parcel 21552	NA	31,700	0.11 acres	

District

CPC Public Hearing

# Capital Facilities Plan

SHING

Non-County Capital Facilities

- Dike and Drainage Districts
- Contents
- <u>County-Operated</u>
   <u>Capital</u>
   <u>FacilitiesCounty Operated Capital</u>
   <u>FacilitiesCounty Operated Capital</u>
   Facilities
- Non-County Capital Facilities
- Dike and Drainage Districts
- Fire Districts
- Error! Not a valid result for table.Error! <u>Not a valid result for</u> table.School Districts
- Miscellaneous Services
- Public Sewer Providers
- Public Water Providers
- Bayview Ridge UGA

Revenue & Capacity
 AnalysisRevenue &
 Capacity
 AnalysisRevenue &
 Capacity Analysis

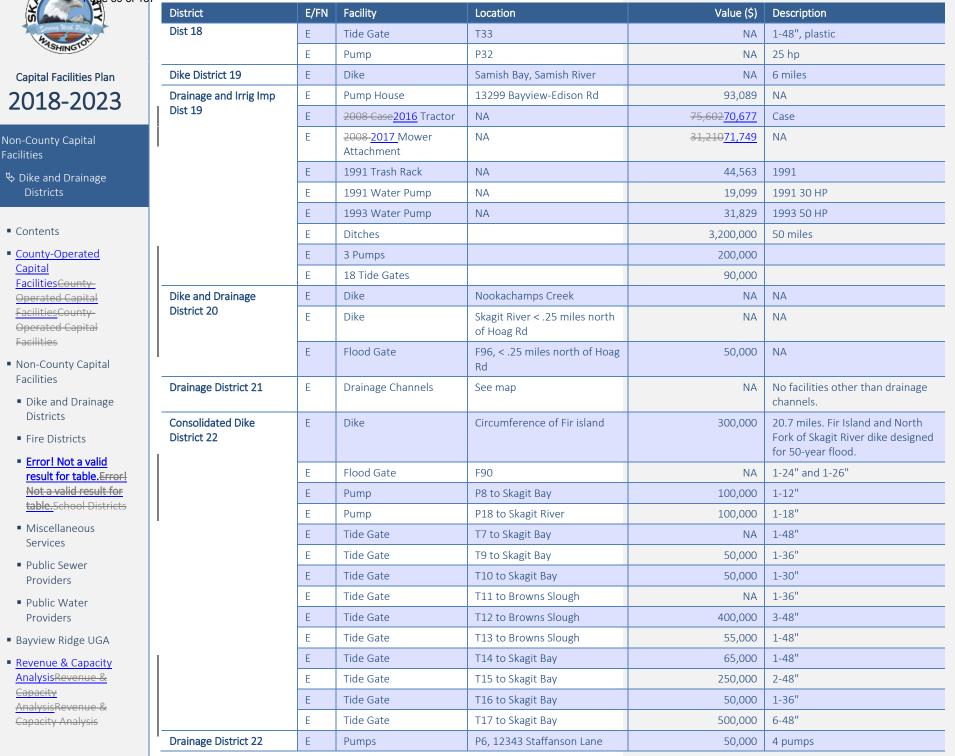
E/FN	Facility	Location	Value (\$)	Description
E	Parcel 70457	17460 Bennett Rd	<del>58,400<u>30,000</u></del>	0.11 acres
E	Parcel 70462	NA	15,800	0.08 acres
E	Parcel 70458	17494 Bennett Rd (A&B)	128,800	NA
E	Parcel 70463	17536 Bennett or 13655 Main	255,500	NA
E	Parcel 113526	NA	257,300	0.59 acres
E	Parcel 70474	17598 Bennett Road (A&B)	265,700	0.29 acres
E	Parcel 21589	17624, 17628 Bennett Rd	243,700	0.5 acres
E	Parcel 21588	17602, 17608 Bennett Rd	156,300	0.6 acres
E	Parcel 21571	17650 Bennett Rd	218,000	0.82 acres
E	Parcel 21576	17662 Bennett Rd (A&B)	209,000	0.31 acres
E	Parcel 21578	13555 King Lane	164,600	0.44 acres
Е	Parcel 21579	13573 King Lane	132,100	0.47 acres
E	Parcel 21580	13582 King Lane	152,500	0.75 acres
E	Parcel 106527	13572 River's Court	257,200	0.43 acres
E	Parcel 206528	13573 River's Court	<del>220,500<u>60,000</u></del>	0.42 acres
Е	Parcel 82111	17866 Bennett Rd	260,600	1.1 acres
E	Parcel 82112	NA	87,400	0.29 acres
E	Parcel 82114	NA	87,400	0.31 acres
Е	Parcel 82116	NA	87,400	0.31 acres
E	Parcel 82119	NA	87,400	0.31 acres
Е	Parcel 82121	NA	87,400	0.31 acres
E	Parcel 82125	NA	71,400	0.31 acres
E	Parcel 82123	NA	87,400	0.31 acres
E	Parcel 21514	NA	128,800	0.58 acres
E	Parcel 21515	NA	114,200	2.52 acres
E	Parcel 116918	247 W Whitmarsh Rd	71,700	NA
E	Parcel 23939	215 W Whitmarsh Rd	54,200	NA
Е	Parcel 23942	452 W Whitmarsh Rd	828,600	6 acres
E	Parcel 24144	NA	522,900	NA
E	Parcel 24157	NA	19,400	2.25 acres
E	Parcel 24158	NA	10,300	1.08 acres
E	Parcel 21667	14315 Avon Allen Rd	938,000	25.38 acres
E	Loader	NA	98,000	2000 Cat 908
E	Backhoe Loader	NA	107,057	2006 John Deer 410 G
E	Forklift	NA	18,000	Komatsu

2018 - 2023 CFP and TIP COPC Public Hearing Free 57 of 137

(S	District	E/FN	Facility	Location	Value (\$)	Description
Serving Wild Pride		E	Gator	NA	11,050	John Deere HPX 4x4 Diesel
ASHINGTO		E	Gator	NA	11,050	John Deere HPX 4x4 Diesel
Capital Facilities Plan		E	Generator	NA	20,000	NA
2018-2023		E	Portable Base Station Radio	NA	60,000	NA
Non-County Capital		E	Forklift	NA	23,031	2005 Komatsu FG30HT 14
Facilities		E	Crawler/Dozer	NA	222,500	2006 John Deere 750J
🏷 Dike and Drainage		E	Excavator	NA	207,807	2008 John Deere 200D LC
Districts		E	Dozer	NA	159,203	2008 John Deere 705JLGP
		E	Loader	NA	249,882	2007 John Deer 844J
<ul> <li>Contents</li> </ul>		E	Sandbagger	NA	NA	1998
County-Operated		E	Sandbagger	NA	NA	1998
<u>Capital</u> Facilities <del>County-</del>		E	Flatbed Truck	NA	NA	1995 Ford
Operated Capital		E	Truck	NA	NA	1995 Ford
FacilitiesCounty-		E	Flatbed Truck	NA	NA	1996 International
<del>Operated Capital</del> Facilities		E	Flatbed Truck	NA	NA	2002 Ford F550
<ul> <li>Non-County Capital</li> </ul>		E	551/TM	NA	NA	2007
Facilities		E	Trailer	NA	NA	2007 Trailmax
<ul> <li>Dike and Drainage</li> </ul>		E	Vehicle	NA	NA	2005 International 7400
Districts		E	Excursion	NA	NA	2001 Ford
Fire Districts		E	Truck	NA	NA	2007 Ford F150
Error! Not a valid		<u>FN</u>	Parcel 132579	Walnut Street	<u>130,000</u>	Skagit River Levee Enhancement
<u>result for table.<del>Error!</del> Not a valid result for</u>		<u>FN</u>	Parcel 132580	Walnut Street	<u>104,000</u>	Skagit River Levee Enhancement
table.School Districts		<u>FN</u>	Parcel 24148	735 E Whitmarsh Road	<u>252,000</u>	Skagit River Levee Enhancement
<ul> <li>Miscellaneous</li> </ul>		<u>FN</u>	Parcel 38304	Lafayette Road	<u>15,000</u>	Skagit River Levee Enhancement
Services	Drainage and Irrigation	E	Drain Tube	Padilla Bay, P44	NA	1-25 HP, 1-50 HP
<ul> <li>Public Sewer Providers</li> </ul>	Dist 14	E	Culvert	Padilla Bay	NA	12-4' w/gates, 4'diameter, gravity outfall to Padilla Bay
Public Water		E	Culvert	Joe Leary Slough at D'arcy Rd	NA	16' dial by 30'
Providers Bayview Ridge UGA		E	Backflow Prevention Structure	At the Y on Joe Leary Slough	140,000	NA
<ul> <li><u>Revenue &amp; Capacity</u></li> </ul>	Drainage and Irrigation	E	Pump Gate	F90	NA	1-24" and 1-26"
Analysis <del>Revenue &amp;</del>	Dist 15	E	Pump	P2, La Conner Pump Station	NA	3-36" tubes
<u>Capacity</u> <u>Analysis</u> Revenue & Capacity Analysis		E	Pump	P89, Skagit River, Bradshaw Rd	NA	
Capacity Analysis		E	Tide Gate	T3, La Conner Marina	NA	4-6' gates

<b>Face</b> 58 of 13	District	E/FN	Facility	Location	Value (\$)	Description
Serving Wild Prage		E	Tide Gate	T5, West Shore Acres	NA	36"
Capital Facilities Plan	Drainage and Irrigation Dist 16	E	Pump	5864 Farm to Market Rd	100,000	1-69 hp, 22" discharge & 1-25 hp, 15" discharge
		E	Tide Gate	5864 Farm to Market Rd	100,000	3-36"
2018-2023		E	Tide Gate	T30 Edison Slough	150,000	4-48″
Non-County Capital	Dike District 17	E	Dike	Skagit River	56,000,000	6 miles
Facilities		E	Flood Gate	River Bend Road, south	200,000	NA
🏷 Dike and Drainage		E	Parcel 24201	405 Hoag Rd	245,000	1.1 acre, land/house
Districts		Е	Parcel 24219	407 Hoag Rd	540,000	1.1 acres, land/apartment
		Е	Parcel 24197	519 Hoag Rd	320,000	1.2 acres, land/house
Contents		Е	Parcel 24208	601 Hoag Rd	140,000	1.1 acres, land/house
County-Operated		Е	Parcel 24217	825 Hoag Rd	215,000	1.2 acres, land/house
<u>Capital</u> Facilities <del>County-</del>		Е	Parcel 24213	811 Hoag Rd	240,000	.77 acres, land/house
Operated Capital		Е	Parcel 24193	903 Hoag Rd	157,000	.82 acres, land
<del>Facilities</del> County- Operated Capital		E	Parcel 111192	917 Hoag Rd	158,000	.80 acres, land
<del>Facilities</del>		Е	Parcel 111652	923 Hoag Rd	158,000	.80 acres, land
Non-County Capital		Е	Parcel 111653	929 Hoag Rd	157,000	.80 acres, land
Facilities		E	Parcel 111654	1001 Hoag Rd	215,000	1.2 acres, land/house
<ul> <li>Dike and Drainage</li> </ul>		Е	Parcel 24210	1007 Hoag Rd	264,000	1.2 acres, land/house
Districts		E	Parcel 24024	109 Stewart Rd	105,000	2.5 acres, headquarters/shop
<ul> <li>Fire Districts</li> </ul>		Е	Parcel 23932	River Bend Rd	725,000	4.2 acres, land
Error! Not a valid		Е	Parcel 24025	Stewart Rd	247,800	.3 acres, Land/building
result for table. <del>Error!</del> Not a valid result for		Е	Parcel 02423	121 Stewart Rd	151,600	1.24 acres, Land/building
table. School Districts		E	Parcel 21673	River Bend Rd	12,500	4,1 acres, Levy
<ul> <li>Miscellaneous</li> </ul>		E	Parcel 23935	14178 Stewart Rd	165,000	.3 acres <u>l</u> and <u>/</u> -house
Services		Е	Parcel 24218	Hoag <del>Road<u>Rd</u></del>	1,000	.14 acres, road
Public Sewer		E	Parcel 24216	827 Hoag <u>Rd</u>	211,000	1.0 acres, Land/building
Providers		E	<u>Levy</u>	See Map	<u>56,000,000</u>	<u>6 Linear miles</u>
<ul> <li>Public Water</li> <li>Providers</li> </ul>		<u>FN</u>	Levee layback project	<u>I-5 Corridor</u>	40,000,000	Increase flood risk management
		E	Parcel 24220	Hoag Road	1,000	.5 acres, levy
<ul> <li>Bayview Ridge UGA</li> </ul>	Drainage and Irrigation	<u>E</u>	<u>Flood gate</u>	F26, Skagit River		
<ul> <li><u>Revenue &amp; Capacity</u> Analysis<del>Revenue &amp;</del></li> </ul>	Improvement Dist 17	E	<u>Flood gate</u>	<u>F87</u>		<u>P88</u>
Capacity		E	Pump	<u>Skagit River</u>		<u>P91, 3-75 HP, 14,000 gpm</u>
AnalysisRevenue & Capacity Analysis		E	<u>Siphon</u>	Fischer Slough		<u>4x4 wing wall</u>
capacity midlysis	Drainage and Irrigation	E	Tide Gate	T31	NA	1-42" and 1-48", plastic
			•			

Rege 59 of 137



Proper Public Hearing SHING

### Capital Facilities Plan 2018-2023

Non-County Capital

♥ Dike and Drainage

- Contents
- County-Operated Capital FacilitiesCounty **Operated Capital** FacilitiesCounty-Operated Capital Facilities
- Non-County Capital Facilities
- Dike and Drainage Districts
- Fire Districts
- Error! Not a valid result for table.Errorl Not a valid result for table.School Districts
- Miscellaneous Services
- Public Sewer Providers
- Public Water Providers
- Bayview Ridge UGA

Revenue & Capacity AnalysisRevenue & **Capacity** AnalysisRevenue & Capacity Analysis

District	E/FN	Facility	Location	Value (\$)	Description
Dike <u>, Drainage &amp;</u>	E	Dike	Samish River	NA	15 miles
Irrigation Improvement District 25	E	Drain Tube	A65	NA	Large with flap
District 25	E	Drain Tube	A72	NA	Large with flap
	E	Drain Tube	A74	NA	Large with flap
	E	Drain Tube	A75	NA	Large with flap
	E	Flood Gate	F63	NA	Flap gate
	E	Flood Gate	F64	NA	Flap gate
	E	Flood Gate	F66	NA	Flap gate
	E	Flood Gate	F67	NA	Flap gate
	E	Flood Gate	F68	NA	Flap gate
	E	Flood Gate	F69	NA	Flap gate
	E	Flood Gate	F70	NA	Flap gate
	E	Flood Gate	F71	NA	Flap gate
	E	Flood Gate	F73	NA	Flap gate

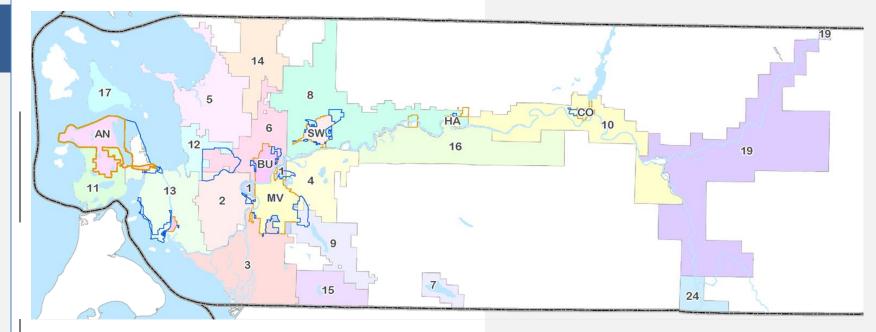


Non-County Capital Facilities

- Contents
- <u>County-Operated</u>
   <u>Capital</u>
   <u>FacilitiesCounty Operated Capital</u>
   <u>Facilities</u>County Operated Capital
   Facilities
- Non-County Capital Facilities
- Dike and Drainage Districts
- Fire Districts
- Error! Not a valid result for table.Error! <u>Not a valid result for</u> table.School Districts
- Miscellaneous Services
- Public Sewer Providers
- Public Water Providers
- Bayview Ridge UGA
- <u>Revenue & Capacity</u>
   <u>AnalysisRevenue &</u>
   <u>Capacity</u>
   <u>Analysis</u>Revenue &
   <u>Capacity Analysis</u>

### Fire Districts

More than twenty fire districts serve unincorporated Skagit County, as shown on the map below. Fire District 1 serves a very small area of the County outside the Mount Vernon UGA, does not have a station, and relies on apparatus from the City of Mount Vernon.





### Fire Stations (All Districts)

In the second column, E=existing facility and FN=future need.

Capital Facilities Plan	Dist	E/FN	Station Name	Address	City/Town	Admin (sf)	Bays (sf)	Total (sf)	Value (\$)	Notes
2018-2023	2	E	Station 1 McLean Road	15452 Beavermarsh Rd	Mount Vernon	2016	3,600	5,616	<del>760,620<u>1,300</u> ,000</del>	NA <u>Remodel</u>
		E	Station 2 State Route 536	15271 State Route 536	Mount Vernon	1330	3160	4490	968,400	
Non-County Capital Facilities	3	E	Conway, Station 1	210 Greenfield St	Conway	1480	2,304	4,200	390,200	NA
		E	Cedardale, Station 2	19746 East Hickox Rd	Conway	2000	3,500	5,500	348,400	NA
♥ Fire Districts	4	E	Clear Lake, Station 1	23624 Jackson Street	Clear Lake	2205	2,205	4,410	2,450,000	NA
Contents		E	Clear Lake, Station 2	14800 SR 9	Clear Lake	NA	540	540	65,890	NA
	1	E	Clear Lake, Station 3	23627 Jackson St.	Clear Lake	NA	1,728	1,728	250,000	NA
<ul> <li><u>County-Operated</u></li> <li><u>Capital</u></li> </ul>	5	Е	Edison	14304 West Bow Hill Rd	Bow	1,500	4,000	5,500	NA	NA
Facilities County-		E	Allen	9061 Avon Allen Road	Bow	NA	NA	4,150	NA	NA
<u>Operated Capital</u> <del>FacilitiesCounty-</del>		E	Samish Island	10367 Halloran Rd	Bow	1,200	2,000	3,200	NA	NA
Operated Capital		E	Chuckanut Ridge	1904 Chuckanut Ridge Dr	Bow	0	1,152	1,152	NA	NA
Facilities	6	E	Bayridge	16220 Peterson Rd	Burlington	NA	NA	7,179	1,106,600	at or near capacity
<ul> <li>Non-County Capital</li> </ul>		<u>FN</u>	North/East Side	<u>Unknown</u>	<u>Burlington</u>	NA	<u>2,400</u>	<u>3,500</u>	<u>950,000</u>	Future Station/2019
Facilities <ul> <li>Dike and Drainage</li> </ul>	7	E	Lake Cavanaugh, 150 Radio Tower/HCB Bldg	33673 N Shore Drive	Mount Vernon	NA	NA	NA	73,000	NA
Districts		E	Boat House	34951 E Shore Drive,	Mount Vernon	NA	NA	NA	43,431	NA
<ul> <li>Fire Districts</li> </ul>		E	Fire Station	35058 S Shore Dr	Mount Vernon	1,560	1,170	2,730	347,447	NA
Error! Not a valid		<u>FN</u>	Fire Station	<u>Unknown</u>	<u>Mount Vernon</u>	<u>0</u>	<u>2400</u>	<u>2400</u>	<u>200,000</u>	To be completed by June 2018
result for table. <del>Errorl</del> Not a valid result for	8	E	Hickson	20464 Prairie Road	Sedro-Woolley	NA	3,000	4,500	816,000	at or near capacity
table.School Districts		E	Punkin Center	34041 SR 20	Sedro-Woolley	NA	5,500	5,500	856,000	
<ul> <li>Miscellaneous Services</li> </ul>		E	Prairie	<del>3212-<u>34041</u> SR 9<u>20</u></del>	Sedro-Woolley	NA	<del>3,000<u>2,300</u></del>	<del>4,500<u>5,723</u></del>	<del>690,000<u>1,200</u> ,000</del>	New addition/2017
Public Sewer		E	Sedro-Woolley	220 Munro St	Sedro-Woolley	NA	NA	NA	NA	
Providers		E	Lyman	8334 S. Main Street	Lyman	NA	1,000	NA	NA	NA
Public Water		<u>FN</u>	<u>Lyman</u>	<u>Unknown/Hwy 20</u>	<u>Lyman</u>	<u>NA</u>	<u>3,500</u>	<u>4,200</u>	<u>1,500,000</u>	Future Station/2022
Providers	9	E	Main	16818 West Big Lake Blvd	Mount Vernon	3,000	10,000	13,000	1,552,600	NA
Bayview Ridge UGA		E	Old Station 1	16822 West Big Lake Blvd	Mount Vernon	1,200	1,680	2,880	121,100	NA
Revenue & Capacity		E	Erlich	19547 SR 9	Mount Vernon	NA	2,000	2,000	164,400	NA
Analysis <del>Revenue &amp;</del> <del>Capacity</del> AnalysisRevenue &		E	Finn Settlement	27955 Lake Cavanaugh Rd	Mount Vernon	NA	1,200	1,200	<del>164,400<u>98,00</u> <u>0</u></del>	NA
Capacity Analysis	10	E	Grassmere	44654 SR 20	Concrete	800	1,800	2,600	98,000	NA
	l 	E	Birdsview	8391 Russell Road	Birdsview	NA	NA	NA	NA	NA

2018 - 2023 0	FP and TIP
COPC Public Hea	aring
	7

Capacity

AnalysisRevenue & Capacity Analysis

63 of 13	Dist	E/FN	Station Name	Address	City/Town	Admin (sf)	Bays (sf)	Total (sf)	Value (\$)	Notes
A A		E	Training Grounds	<u>44872 SR 20</u>	<u>Concrete</u>	NA	NA	NA	<u>250,000</u>	Future training grounds
10		<u>FN</u>	Training Grounds	44872 SR 20	<u>Concrete</u>	NA	NA	NA	300,000	Improvements and additions
ties Plan	11	E	Station 1, Dewey Beach	14825 Deception Rd, Bldg 1	Anacortes	NA	5,000	5,000	600,000	District 11 collects \$.45 per \$1,000
2023	1	E		Bldg 2, West Addition	NA	NA	NA	2,400	NA	No information received
nital		E		Bldg 3, North Addition	NA	NA	NA	1,250	NA	
pital		E		Bldg 4, 2-Story House	NA	NA	NA	950	NA	
5		Е		Bldg 5, Old Fire Station	NA	NA	NA	1,300	NA	
		Е		Bldg 6, Community Hall	NA	NA	NA	1,400	NA	
		Е	Station 2, Marine Drive	4214 Wildwood Ln	Anacortes	NA	NA	4,086	300,000	
rated	12	Е	Bayview	12587 C Street	Mount Vernon	NA	NA	3,250	NA	NA
	13	Е	Summit Park 1	8652 Stevenson Rd	Anacortes	1,080	4,545	5,625	700,000	NA
<del>nty_</del> <del>pital</del>		Е	Summit Park 2	17433 Snee-Oosh Rd	La Conner	1,800	6,000	7,800	900,000	NA
<del>nty-</del>		Е	Summit Park 3	12142 Chilberg Rd	La Conner	1,800	6,600	8,400	600,000	NA
pital		Е	Training Center	8652 Stevenson Rd	Anacortes	NA	NA	NA	600,000	NA
Control		Е	Sleeper Unit	17431 Snee-Oosh Rd	La Conner	<u>NA</u>	<u>NA</u>	<del>1,200<mark>NA</mark></del>	150,000	
Capital		<u>FN</u>	Station 3	<u>Unknown/TBD</u>	TBD	TBD	TBD	TBD	<u>900,000</u>	
)rainage	14	Е	Alger, Station 1	18726 Parkview Lane	Burlington	840	5,640	6,480	634,442	NA
Junuge		Е	Hobson, Station 2	5231 Hobson Rd	Bow	NA	NA	1,680	134,502	NA
cts	15	E	Lake McMurray	22790 Front Street	Mount Vernon	NA	NA	2,280	387,000	No information received.NA
<u>a valid</u> able. <del>Error!</del>	16	E	Day Creek	31693 South Skagit Highway	Sedro-Woolley	1800	1,935	3,735	NA	NA
result for	17	Е	Guemes Island	6310 Guemes Island Rd	Anacortes	NA	NA	NA	314,000	Running at 100% capacity
<del>ol Districts</del>		<u>FN</u>	Guemes Island	<u>Unknown</u>	Guemes Island	NA	<u>NA</u>		<u>800,000</u>	
eous	19	E	Marblemount	60157 SR 20	<u>Marblemount</u>					No information received.
		E	Rockport	10914 Alfred Street	Rockport					No information received.
/er		<u>FN</u>	Rockport	10914 Alfred Street	<u>Rockport</u>		<u>5,500</u>	<u>5,500</u>	<u>900,000</u>	Need a new station
ter	24	E	Station 38	30020 Swede Heaven Rd	Arlington	0	3	1,800	90,800	Updated values not included in update
		E	Station 39	1115 Seemann St	Darrington	500	7	NA	500,000	Owned by Town of Darrington
ge UGA		Е	White Horse Community Center	30020 Swede Heaven Rd	Arlington	NA	NA	NA	154,000	NA
Capacity	I	E	Cloer Pump Station	31010 Sauk Prairie Rd.	Darrington	NA	NA	NA	10,000	Pump house and stationary water tank

### Fire Apparatus (All Districts)

Dist	E/FN	Station	Туре	Year	Make	Number	Quantity (gall)	GPM	Value (\$)
2	E	McLean Rd Fire Station 1	Engine/Pumper	1988	Western States	E2-62	1,000	1,200	147,700
	E		Tender/Pumper	1997	H&W	T2-65	2,800	1,000	199,000

	Dist	E/FN	Station	Туре	Year	Make	Number	Quantity (gall)	GPM	Value (\$)
Scalar 2016 Press		E		Ladder Truck	2005	E-One	L2-15	800	1,500	458,500
18HING1		E		Heavy/Rescue	2001	International	R2-17	NA	NA	171,600
Capital Facilities Plan		E	_	Command Vehicle	2016	Chevrolet	C2-10	NA	NA	31,500
2018-2023		E	-	Mass Casualty Trailer	1997	Wells Cargo	NA	NA	NA	6,100
2010 2020		<u>FN</u>		Engine/Pumper	<u>2019</u>			<u>1,000</u>	<u>1,500</u>	<u>450,000</u>
Non-County Capital		Е	State Route 536 Fire Station 2	Engine/Pumper	1993	Freightliner	E2-61	1,000	1,500	184,200
Facilities		E		Engine/Pumper	2016	Pierce	E2-11	1,000	1,500	400,000
🏷 Fire Districts	3	Е	Conway, Station 1	Pumper	2007	HME	E-311	1,000	1,250	408,200
		E		Pumper	1991	International	E-312	2,500	250	113,600
<ul> <li>Contents</li> </ul>		Е		Rescue	1999	International	E-317	NA	NA	147,700
County-Operated		E		Tender	2004	Kenworth	T-316	3,400	250	284,700
<u>Capital</u> Facilities <del>County-</del>		E		Utility	1994	Ford	U-318	NA	NA	16,100
Operated Capital		E		Command Vehicle	2015	Ford	B-3	NA	NA	45,000
<del>Facilities</del> County- Operated Capital		Е		Command Vehicle	2002	Ford	C-301			24,700
Facilities		E		Aid	2003	Ford	A-319	NA	NA	75,000
<ul> <li>Non-County Capital</li> </ul>	I	Е	Cedardale, Station 2	Pumper	2007	HME	E-321	1,000	1,250	397,800
Facilities		E		Pumper	1986	Ford	E-322	850	1,000	31,781
Dike and Drainage		E		Rescue	2004	International	R-327	NA	NA	198,900
Districts		Е		Brush	2009	Ford	B-324	250	300	25,000
<ul> <li>Fire Districts</li> </ul>	4	Е	Clear Lake Station 1	Command Vehicle	2012	Ford	410 <del>/910</del>	NA	NA	45,000
Error! Not a valid		E		Contender Pumper	2010	Pierce	411	750	1,500	NA
result for table. <del>Error!</del> Not a valid result for		E		Pumper	1991	Spartan	412	1,000	1,500	NA
table.School Districts		E		Wheel CoachAmbulance	<u>1992</u> 2006	FordFMC	419	NA	NA	NA <u>37,500</u>
<ul> <li>Miscellaneous</li> </ul>		E	Clear Lake <u>Station 2</u>	Pumper	2016	Pierce	412	750	1,500	420,396
Services		E	Clear Lake Station 3	Tender	2006	Kenworth	416	3,000	350	NA
<ul> <li>Public Sewer</li> </ul>		E		Brush Truck	2006	International	414	600	125	NA
Providers		E		Utility Vehicle	1992	Chevrolet	417	NA	NA	NA
<ul> <li>Public Water Providers</li> </ul>	5	E	Edison	Engine/Pumper	2014	Pierce	511	750	1,250	NA
		E		Engine/Pumper	2008	Darley	512	300	750	NA
<ul> <li>Bayview Ridge UGA</li> </ul>	1	E		Tanker/Tender	2002	Freightliner	516	4,000	750	NA
Revenue & Capacity AnalysisRevenue &		Е		Medium Duty Rescue	2007	Pierce	517	NA	NA	NA
Capacity		E	Allen	Pumper	2008	Darley	521	1,000	1,250	NA
AnalysisRevenue & Capacity Analysis		Е		BLS	2003	E350	529	NA	NA	NA
edpacity Andlysis		E		Pumper	1997	Darley	522	750	1,000	NA
		Е	Samish Island	Engine/Pumper	2001	Darley	531	750	1,200	NA

2018 - 2023 CFP and TIP COPC Public Hearing Free 65 of 137

	Dist	E/FN	Station	Туре	Year	Make	Number	Quantity (gall)	GPM	Value (\$)
Sensing Wild Proof		E		Tanker/Tender	1991	GMC	536	1,500	750	NA
ASHINGTO		E		BLS	2008	E350	539	NA	NA	NA
Capital Facilities Plan	6	E	Burlington	Engine/Pumper	2002	Pierce	611	750	1,500	211,000
2018-2023		<u>FN</u>		Engine/Pumper	<u>2026</u>		<u>611</u>	<u>750</u>	<u>1,500</u>	<u>575,000</u>
2010 2025	1	E		Engine/Pumper	1998	Seagrave	612	1,000	1,500	147,840
Non-County Capital		<u>FN</u>		Engine/Pumper	<u>2022</u>		<u>612</u>	<u>750</u>	<u>1,500</u>	<u>500,000</u>
Facilities	I	E		Engine/Pumper	1991	E-One	621	500	1,000	158,400
🏷 Fire Districts		<u>FN</u>		Engine/Pumper	<u>2019</u>		<u>621</u>	<u>500</u>	<u>1,000</u>	<u>200,000</u>
		E		Heavy Rescue	1999	Spartan	617	NA	NA	227,040
Contents		<u>FN</u>		Heavy Rescue	<u>2019</u>		<u>617</u>	<u>NA</u>	<u>NA</u>	<u>185,000</u>
County-Operated		E		Ambulance	1998	Ford	619	NA	NA	10,000
<u>Capital</u> Facilities <del>County-</del>		<u>FN</u>		<u>Ambulance</u>	<u>2020</u>		<u>619</u>	NA	<u>NA</u>	<u>185,000</u>
Operated Capital		<u>E</u>		<u>Command Unit</u>	<u>1999</u>	<u>Ford 150</u>	<u>B6</u>	<u>NA</u>	<u>NA</u>	<u>5,000</u>
<del>Facilities</del> County- Operated Capital		<u>FN</u>		Command Unit	<u>2019</u>		<u>B6</u>	<u>NA</u>	<u>NA</u>	<u>50,000</u>
Facilities		<u>E</u>		Command Unit	<u>2016</u>	<u>Chevy Tahoe</u>	<u>601</u>	NA	<u>NA</u>	<u>50,000</u>
Non-County Capital		<u>FN</u>		Command Unit	<u>2026</u>		<u>601</u>	NA	<u>NA</u>	<u>50,000</u>
Facilities		<u>E</u>		Command Unit	<u>2016</u>	Ford F250	<u>602</u>	NA	<u>NA</u>	40,000
<ul> <li>Dike and Drainage</li> </ul>		<u>FN</u>		Command Unit	<u>2026</u>		<u>602</u>	<u>NA</u>	<u>NA</u>	<u>60,000</u>
Districts		E		Tender/Pumper	1980	Seagrave	616	2,300	1,500	20,000
<ul> <li>Fire Districts</li> </ul>	7	E	Lake Cavanaugh	Fire Automobile	1992	Ford	719	NA	NA	25,000
Error! Not a valid		E		Tanker	2011	Kenworth	716	3,000	750	205,200
result for table.Errorl Not a valid result for		E		Pumper	2010	Pierce	711	1,000	1,000	250,000
table. School Districts		E		Light Rescue	2016	Ford	717	NA	NA	97,000
<ul> <li>Miscellaneous</li> </ul>	8	E	Hickson	Tender <del>/Tanker</del>	1999	Freightliner	826	3,000	500	200,811
Services		<u>FN</u>		<u>Tender</u>	<u>2023</u>		<u>826</u>	<u>3,500</u>	<u>500</u>	250,000
<ul> <li>Public Sewer</li> </ul>		E		Aid Vehicle	1992	Ford F 350	829	NA	NA	35,000
Providers		E		Command Vehicle	2008	Ford 250	801	NA	NA	30,000
<ul> <li>Public Water Providers</li> </ul>		<u>FN</u>		Command Vehicle	<u>2018</u>		<u>801</u>	NA	<u>NA</u>	<u>26,000</u>
<ul> <li>Bayview Ridge UGA</li> </ul>				Engine/Pumper	1999	Darley	851	1,000	1,500	381,308
	1	E		Engine/Pumper	2000	Darley	821	1,000	1,500	381,308
Revenue & Capacity AnalysisRevenue &		E		Engine/Pumper	2013	H&W	852	1,000	1,500	300,000
Capacity		<u>FN</u>		Engine/Pumper	<u>2025</u>		<u>821</u>	<u>1,000</u>	<u>1,500</u>	<u>330,000</u>
<u>Analysis</u> Revenue & <del>Capacity Analysis</del>		E	Punkin Center	Tender <del>/Tanker</del>	1998	Freightliner	856	3,000	500	200,811
capacity railaryoid		<u>FN</u>		<u>Tender</u>	<u>2025</u>		<u>856</u>	<u>3,500</u>	<u>500</u>	278,000
		E		Aid Vehicle	1998	Ford 450	859	NA	NA	15,000

EEEngine/Pumper1999Darley8311,0001,50038Capital Facilities PlanEPrairieEngine/Pumper2013H&W8321,0001,50030EPairiePrairieEngine/Pumper2013MaW8321,0001,50030Non-Courty CapitalFMFacilitiesFMFacilitiesEPrairieEngine/Pumper2012Convert of the security837300NA31FacilitiesEConvert of the securityConvert of the securityConvert of the security2012Chevy SUV802NANA31* ContentsEEPrairieFeder/Fanker2024Chevy SUV802NANA27* ContentsESecurityFeder/Fanker20142014SecuritySecuritySecuritySecuritySecuritySecuritySecurity* ContentsESecurityFeder/Fanker2025InternationalSecuritySecuritySecuritySecuritySecurity* ContentsESecurityFeder/Fanker2005InternationalSecuritySecuritySecuritySecuritySecuritySecurity* ContentsESecurityEFeder/Fanker2025InternationalSecuritySecuritySecuritySecuritySecurity* ContentsEImagePumper2022ImageSecuritySecuritySecurit	150,000         381,308         300,000         150,000         130,000         130,000         275,000         275,000         275,000         275,000         275,000
Capital Facilities Plan       E       Prairie       Engine/Pumper       2013       H&W       832       1,000       1,500       30         Sold S-2023       EN       Prairie       Prairie       Engine/Pumper       2013       General Fire       830       NA       NA       1,500	300,000 150,000 130,000 150,000 31,000 27,000 275,000 215,000 100,000
Prime       Prime       BLS/Aid Vehicle       2020       Sand       Main       Ma	150,000         130,000         150,000         31,000         27,000         275,000         215,000         100,000
$\frac{1}{1}$ $\frac{1}$	130,000       150,000       31,000       27,000       275,000       215,000       100,000
$ \begin{array}{c c c c c c c c c c c c c c c c c c c $	150,000 31,000 27,000 275,000 215,000 100,000
FacilitiesEECommand Vehicle2012Chevy SUV802NANA31 $\xi$ Fire DistrictsEECommand Vehicle2019Contom802NANA27 $f$ ContentsFNEEPumper2024Les8321,0001,50027 $f$ ContentsESedro-WoolleyTender/Tanker2005International55163,00075021 $f$ ContentsEEE	31,000       27,000       275,000       215,000       100,000
$\frac{1}{2} = \frac{1}{2} = \frac{1}$	2 <u>7,000</u> 2 <u>75,000</u> 215,000 100,000
FN         FN         Pumper         2024         Sa2         J,000         J,500         21           • Contents         E         Sedro-Woolley         Tender/Tanker         205         International         5516         3,000         750         21           • Contry-Operated Capital Facilities County         E         Tender/Tanker         206         GMC         841         1,000         1,500         10	275,000 215,000 100,000
E $E$ Sedro-WoolleyTender/Tanker $2005$ International $5516$ $3,000$ $750$ $2100$ $County-OperatedCapitalFacilitiesCounty-EE$	215,000
E         E	100,000
Capital         EFN         Lyman         Pumper         2022         848         1,000         1,500         27	
FacilitiesCounty-	75,000
	<u>145,000</u>
FacilitiesCounty     E       Operated Capital     E	120,000
Facilities         FN         Rescue Attack Vehicle         2030         847         500         500         150	<u>150,000</u>
Non-County Capital E Command Vehicle 2005 F250 803 NA NA 21	21,779
	<u>29,000</u>
• Dike and Drainage <b>9</b> E Main Brush Tank 2000 Ford 912 250 <del>330</del> <u>NA</u> 50,	50,000
Districts     E     Ambulance     19932007     Ford MedTec     919     NA     NA     10	10,000 <u>50,000</u>
Fire Districts         E         Engine         2006         Pierce         911         750         1,250         270	270,406
	28,404
result for table.Error!     E       Not a valid result for     E	15,000
	<u>10,000</u>
• Miscellaneous E E Super Tanker 2003 Kenworth 926916 3,000 350 12	122,302
Services         E         Erlich         Engine         2001         Pierce         921         750         1,250         175	179,105
	15,000
Providers         10         E         Grassmere         Engine         1988         International         10-21         1,200         1,250         60,	50,000
	28,500 <u>285,000</u>
	<u>10,000</u>
	330,000
Revenue & Capacity AnalysisRevenue &     E     Birdsview     Engine     2013     International     10-11     1,000     1,250     244	240,000
Capacity     E     Command Vehicle     2001     NA     NA     NA     NA	JA A
AnalysisRevenue & E Engine 1984 Ford 10-12 1,000 1,000 20,	20,000
Capacity Analysis         FN         Rescue         2017         Ford         10-24 or 10-27         300         NA         2017	200,000
FN         Enigne         2023         Kenworth         10-11         1,000         1,500         330	<u>330,000</u>

	Dist	E/FN	Station	Туре	Year	Make	Number	Quantity (gall)	GPM	Value (\$)
Senting Weld Prove	11	E	Station 1, Dewey Beach	Engine, Type 1	2-14	Spartan	NA	NA	NA	500,000
ASHINGTO.		Е		Water Tender, Type 2	2004	Kenworth	NA	NA	NA	200,000
Capital Facilities Plan		E		Light Rescue	2015	F550	NA	NA	NA	250,000
2018-2023		Е		Brush Truck, Type 6	1992	Becker/Chevy	NA	NA	NA	100,000
2010 2025		Е		Crew Cab Truck	2016	Ford F250	NA	NA	NA	40,000
Non-County Capital		Е	Station 2, Marine Drive	Engine, Type 1	2000	Spartan/Darley	NA	NA	NA	350,000
Facilities		Е		Engine, Type 6	2016	Ford/Fouts Bros	NA	NA	NA	150,000
🗞 Fire Districts		Е		Engine, Type 1	1996	Spartan/Darley	NA	NA	NA	350,000
	12	Е	Bayview	Pumper	1992	NA	NA	NA	NA	NA
Contents		Е		Pumper/Tanker	1996	NA	NA	NA	NA	NA
County-Operated		Е		Fire Utility Truck	2003	NA	NA	NA	NA	NA
<u>Capital</u> Facilities <del>County-</del>		E		Medical Van	1997	NA	NA	NA	NA	NA
Operated Capital	13	E	Summit Park	Engine	2001	Central States	13-11	1,000	1,500	352,640
<del>FacilitiesCounty-</del> Operated Capital		E		Engine	1988	Ford	13-12	1,000	1,500	204,863
Facilities		E		Aerial	<u>1970</u>	Ford	<u>13-15</u>	<u>400</u>	<u>500</u>	<u>59,929</u>
Non-County Capital		E		Ambulance	<u>2000</u>	<u>Freightliner</u>	<u>13-19</u>	<u>NA</u>	<u>NA</u>	<u>150,000</u>
Facilities		<u>FN</u>		Engine	<u>TBD</u>	<u>TBD</u>		<u>1,000</u>	<u>TBD</u>	<u>420,000</u>
<ul> <li>Dike and Drainage</li> </ul>		<u>FN</u>		Ambulance	<u>TBD</u>	<u>TBD</u>		<u>NA</u>	<u>NA</u>	<u>150,000</u>
Districts		Е		Rescue Ambulance	2001	Freightliner	13-29	NA	NA	<del>125,000<u>150,000</u></del>
Fire Districts		Е		Engine	1996	Freightliner	13-21	1,000	1,500	<del>217,000<u>352,640</u></del>
Error! Not a valid		Е		Brush	1996	Ford	13-24	400	500	<del>50,000</del> 75,000
result for table.Error! Not a valid result for		Е		Tender	1990	Ford	13-26	3,000	<del>750<u>1,500</u></del>	<del>198,000<u>200,000</u></del>
table. School Districts		Е		Utility	1987	F250 Ford	13-28	NA	NA	25,000
<ul> <li>Miscellaneous</li> </ul>		Е		Command Vehicle	2011	Ford	13-00	NA	NA	<del>55,000<u>34,000</u></del>
Services		E		Command Vehicle	<u>1992</u>	<u>GMC</u>	<u>13-01</u>	<u>NA</u>	<u>NA</u>	<u>120,000</u>
Public Sewer		<u>FN</u>		Engine	<u>TBD</u>	<u>TBD</u>		<u>1,000</u>	<u>TBD</u>	<u>420,000</u>
Providers		E		Engine	1997	Freightliner	13-31	1,000	1,500	332,000
<ul> <li>Public Water</li> </ul>		E		Rescue	1995	International	<del>13 31<u>19-21</u></del>	NA	NA	25,000
Providers		E		Ambulance		<u>Freightliner</u>	<u>13-39</u>	NA	NA	<u>150,000</u>
<ul> <li>Bayview Ridge UGA</li> </ul>	14	E	Alger, Station 1	Engine	2009	International	1417	500	1,000	230,000
<ul> <li><u>Revenue &amp; Capacity</u></li> <li>Analysis<del>Revenue &amp;</del></li> </ul>		Е		Engine	1988	Ford	1411	1,000	1250	156,750
<u>Capacity</u>		Е		Aid Unit	995	Ford	1419	NA	NA	50,000
AnalysisRevenue &		Е		Tender	2011	Kenworth	1416	3,000	1,000	311,120
Capacity Analysis		Е		Brush Truck	1994	Ford	B1414	230	100	50,100
		Е	Hobson, Station 2	Engine	1995	International	1421	1,000	1,250	151,750

(a)	C Public Hearing	J
T	COPC Public Hearing	

	Dist	E/FN	Station	Туре	Year	Make	Number	Quantity (gall)	GPM	Value (\$)
Serving Wild Price		Е		Tender	1990	International	1426	2,000	500	63,610
ASHINGTO		E		Aid Unit	1989	Ford	1429	NA	NA	50,100
Capital Facilities Plan	15	Е	Lake McMurray	Engine/Pumper	1990	Pierce	1511	500	1,500	15,000
2018-2023		E		Tender	1989	International	1516	2,000	500	90,000
2010 2025		Е		Rescue Vehicle	1990	Chevrolet	1517	NA	NA	40,000
Non-County Capital		E		Aid Vehicle	1990	Ford	1519	NA	NA	40,000
Facilities	16	E	Day Creek	Engine/Pumper	2003	International	1611	1,000	1,250	150,000
🏷 Fire Districts		<u>€FN</u>	_	Pumper/Tender		<u>Unknown</u>	<u>1616</u>	<u>3,000</u>	<u>750</u>	<u>280,000</u>
		Е		Engine/Pumper	1995	Seagrave	1612	750	1,250	40,000
Contents		E		Tanker/Tender	1987	Kenworth	1616	5,000	250	10,000
County-Operated		E		Aide Unit	1994	Ford	1618	NA	NA	20,000
<u>Capital</u> Facilities <del>County-</del>		E		Command Unit	2001	Ford	1610	NA	NA	10,000
Operated Capital	17	E	Guemes Island	Truck/Pumper	2005	Pierce	1711	750	1,250	150,000
<u>Facilities</u> County- Operated Capital		E		Truck/Tanker	2006	Freightliner	1716	4,000	200	90,000
Facilities		E		Brush Truck	2009	Ford	1714	200	150	125,000
Non-County Capital	I	E		Ambulance	2001	MedTec	1719	NA	NA	40,000
Facilities		E		Water Rescue	1995	Арех	1717	NA	NA	15,000
<ul> <li>Dike and Drainage</li> </ul>		E		Truck/Pumper	1991	Seagrave	1712	500	1,250	20,000
Districts		<u>E</u>		Trailer/Air Refill	<u>2017</u>	Forest River/Eagle Air	<u>Air-17</u>	NA	<u>NA</u>	<u>28,000</u>
<ul> <li>Fire Districts</li> </ul>		<u>FN</u>		Truck/Pumper			<u>1712</u>			200,000
Error! Not a valid	19	E	Marblemount	No information received						
result for table. <del>Error!</del> Not a valid result for	24	E	Darrington	Engine 39	1997	Freightliner	3 <mark>902</mark>	1,000	1,250	250,000
table.School Districts		E		Engine 39A	1980	Ford	3905	1,000	1,250	56,000
<ul> <li>Miscellaneous</li> </ul>	I	E		Engine 38	2016	Rosenbauer	3 <mark>808</mark>	1,000	1,250	280,000
Services		E		Tender 38	1998	Freightliner	3802	1,500	750	183,000
Public Sewer		E		Rescue 38 <mark>Squad 39</mark>	2000	Ford	3801	300	150	45,000
Providers		E		Rescue 39 <u>Brush 39</u>	2001	Ford	3901	300	150	70,000
<ul> <li>Public Water Providers</li> </ul>		E		Tender 39	1988	International	3904	3,000	750	15,000
		E		Utility 39-Command	2004	Ford Expedition	3916	NA	NA	10,000
<ul> <li>Bayview Ridge UGA</li> </ul>	1	E		Hovercraft 38	2009	HOV POD	3806	NA`	NA	15,000
Revenue & Capacity AnalysisRevenue &		E		Aid Car 38	<del>2003</del> 2017	Ford	<del>3805<u>3811</u></del>	NA	NA	<del>10,000<u>200,000</u></del>
<u>Capacity</u> <u>Analysis</u> Revenue &		E		Aid Car <del>38A<u>39</u></del>	2004	Ford	3804	NA	NA	10,000
Capacity Analysis		E		Aid Car 39 <mark>ATV 39</mark>	<u>19942016</u>	FordJohn Deere	<u> 3911</u> 3919	NA	NA	<del>5,000</del> 20,000
			1							

	Dist	E/FN	Station	Туре	Year	Make	Number	Quantity (gall)	GPM	Value (\$)
HASHING TON		E		Aid Car 39A	1990	Ford	3912	NA	NA	5,000
Capital Facilities Plan	ļ	<u>E</u>		Utility 38/Command Vehicle	2013	<u>Chevy</u>	<u>3810</u>	NA	NA	<u>25,000</u>

Non-County Capital Facilities

Contents

County-Operated
 Capital
 FacilitiesCounty Operated Capital
 FacilitiesCounty Operated Capital
 Facilities

- Non-County Capital Facilities
- Dike and Drainage Districts
- Fire Districts
- Error! Not a valid result for table.Error! Not a valid result for table.School Districts
- Miscellaneous
   Services
- Public Sewer Providers
- Public Water Providers
- Bayview Ridge UGA

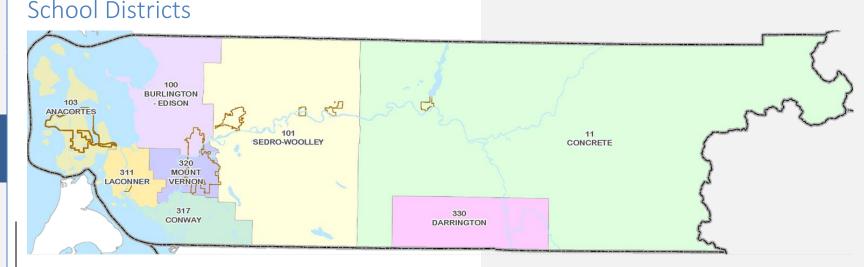
 <u>Revenue & Capacity</u> <u>AnalysisRevenue &</u> <u>Capacity</u> <u>Analysis</u>Revenue & <u>Capacity</u> Analysis

#### 2018 - 2023 CFP and TIP COPC Public Hearing Fage 70 of 137

# Capital Facilities Plan 2018-2023

Non-County Capital Facilities

- Contents
- <u>County-Operated</u>
   <u>Capital</u>
   <u>FacilitiesCounty Operated Capital</u>
   <u>Facilities</u>County Operated Capital
   Facilities
- Non-County Capital Facilities
- Dike and Drainage Districts
- Fire Districts
- Error! Not a valid
   result for table.Error!
   Not a valid result for
   table.School Districts
- Miscellaneous Services
- Public Sewer Providers
- Public Water Providers
- Bayview Ridge UGA
- <u>Revenue & Capacity</u>
   <u>AnalysisRevenue &</u>
   <u>Capacity</u>
   <u>AnalysisRevenue &</u>
   <u>Capacity Analysis</u>



As shown on the map above, Skagit County is served by seven public school districts, special units of government created by the State of Washington that are operated and governed by locally elected school boards. Darrington School District is not included in this document because it supports only a very small population in Skagit County.

#### Impact Fees

The County collects and imposes impact fees for schools under the authority provided by RCW 82.02.050-.090, which allows fees to be imposed on new development to be used to provide new schools that are reasonably necessary due to new development and that will provide benefits to new development. Impact fees generally cannot be used to address existing deficiencies.

SCC Chapter 14.30 allows the County to collect impact fees for a school district only if that district has submitted its Capital Facilities Plan and impact fee calculations to the County, and when that plan has been incorporated into the County's Comprehensive Plan. The County must ensure that the requirements of RCW Chapter 82.02 are met, that any impact fees collected are for public facilities, and that the administration requirements of RCW 82.02.070 are followed, including retaining in special interest bearing account, expending within 10 years, and other requirements. See also WAC 365-196-850.

School districts typically discuss existing deficiencies in terms of the ability of the school district to accommodate students in permanent facilities at each grade level. Each individual school capital facility plan contains a section on existing



Non-County Capital Facilities

- Contents
- <u>County-Operated</u>
   <u>Capital</u>
   <u>FacilitiesCounty-</u>
   <u>Operated Capital</u>
   <u>Facilities</u>County Operated Capital
   Facilities
- Non-County Capital Facilities
- Dike and Drainage Districts
- Fire Districts
- Error! Not a valid result for table.Error! Not a valid result for table.School Districts
- Miscellaneous Services
- Public Sewer Providers
- Public Water Providers
- Bayview Ridge UGA
- <u>Revenue & Capacity</u>
   <u>AnalysisRevenue &</u>
   <u>Capacity</u>
   <u>AnalysisRevenue &</u>
   <u>Capacity Analysis</u>

deficiencies and describes (in their capital improvement programs) the specific future needs that fees will be used to address.

#### Analysis

Skagit County has reviewed each school district's adopted plans as required by WAC 365-196-415(4) and summarized the school districts' inventories of school capacities and enrollment, as reported in their most current capital facilities plans. The table provides information on "permanent" capacity in permanent school buildings, not home school students or portable classroom capacity. Most of the county's school districts make extensive use of "portable" classrooms to provide additional interim capacity for students when the permanent capacity in a school is exhausted.

Skagit County finds that several school districts are not providing sufficient permanent capacity to support development throughout the County. Mount Vernon School District and Burlington-Edison School District (BESD) are currently supporting their populations through large numbers of portable classrooms. BESD requires at least one new school. Mount Vernon also plans to build a new elementary school, renovations of Madison Elementary, and expansion of Mount Vernon High School.



Non-County Capital Facilities

- Contents
- <u>County-Operated</u>
   <u>Capital</u>
   <u>FacilitiesCounty-</u>
   <u>Operated Capital</u>
   <u>FacilitiesCounty-</u>
   Operated Capital
   Facilities
- Non-County Capital Facilities
- Dike and Drainage Districts
- Fire Districts
- Error! Not a valid result for table.Error! <u>Not a valid result for</u> <u>table.School Districts</u>
- Miscellaneous Services
- Public Sewer Providers
- Public Water Providers
- Bayview Ridge UGA
- <u>Revenue & Capacity</u>
   <u>AnalysisRevenue &</u>
   <u>Capacity</u>
   <u>Analysis</u>Revenue &
   <u>Capacity Analysis</u>

### Facilities Inventory & Capacity Analysis

The school district capital facility plans linked below are incorporated into this document by reference and available on the County website. Data shown is capacity and actual FTE enrollment figures as of the date of the district's Capital Facilities Plan. Where a district does not have a CFP, eEnrollment figures are 2015-20162016-2017 school year data from OSPI and capacity data is supplied by the district.

Table 4. Summary of school district capacities and needs

				Elementar	ту (К-6/8)		Middle S	chools		High	n Schools		District Totals		
District	SD#	CFP <del>(link)</del>	#	Сар	Enroll	#	Сар	Enro II	#	Сар	Enroll	Сар	Enroll	Diff	Notes and Needs
Anacortes	103	<del>n/a<u>2</u> 014</del>	4	1584	<del>1456<u>1</u> 502</del>	1	581	446 <u>422</u>	1	994	<del>782<u>83</u> <u>4</u></del>	3159	<del>2684<u>2</u> 758</del>	<del>2<u>401</u></del>	Anacortes <del>does not have a <u>has</u> a</del> <u>Study &amp; Survey instad of a</u> CFP.
Burlington-Edison	100	<del>2011</del> <u>2011</u>	5	2200	<del>2531<u>2</u> 545</del>	0	0	0	1	950	<del>1119<u>1</u> 101</del>	3150	<del>3650<u>3</u> <u>646</u></del>	- <u>500-</u> <u>496</u>	BESD has 43 portable classroom CFP approval expected Septemb 2016.
Concrete	11	_	1	840	<del>26<u>289</u> 2</del>	1	330	<del>86</del> 9 0	1	420	162 <u>17</u> <u>7</u>	1590	510 <u>55</u> 6	<u>1034</u>	Concrete doesn't have a CFP.
Conway	317	<del>2014</del> <u>2014</u>	1	520	4 <u>3041</u> <u>7</u>	1	0	0	0	0	0	520	4 <u>3041</u> <u>7</u>	<del>90<u>10</u> 3</del>	High school students go to MVH
La Conner	311	<del>n/a<u>2</u> 013</del>	1	314	<del>306<u>27</u> <u>9</u></del>	1	214	<del>89<u>1</u> 03</del>	1	390	<del>187<u>19</u> <u>1</u></del>	918	<del>582<u>57</u> <u>1</u></del>	<u>347</u>	LC <u>has a Study &amp; Survey instad</u> adoes not have a current-CFP.
Mount Vernon	320	<del>2014</del> <u>2014</u>	6	2825	<del>3606<u>3</u> 693</del>	2	1100	<del>919</del> <u>940</u>	1	1596	<del>19195</del> <u>2085</u>	5521	<del>6328<u>6</u> 718</del>	<u>-</u> <u>1197</u>	
Sedro-Woolley	101	<del>2014</del> <u>2014</u>	7	2016	<del>2339<u>2</u> 075</del>	1	735	<del>595</del> <u>946</u>	2	1425	<del>1311<u>1</u> 365</del>	4176	4245 <u>4</u> <u>386</u>	<u>-210</u>	
		Total	25	10299	<u>10800</u> <del>10714</del>	7	2960	250 <u>1</u> 21 02	7	5775	<u>5753</u> 5 742	19034	<u>19052</u> <del>18558</del>	<u>-</u> <u>18</u> 47 <del>6</del>	



Non-County Capital Facilities & Miscellaneous Services

- Contents
- <u>County-Operated</u>
   <u>Capital</u>
   <u>FacilitiesCounty <u>Operated Capital</u>
   <u>FacilitiesCounty Operated Capital
   Facilities
  </u></u>
- Non-County Capital Facilities
- Dike and Drainage Districts
- Fire Districts
- <u>Error! Not a valid</u> <u>result for table.Error!</u> <u>Not a valid result for</u> <u>table.School Districts</u>
- Miscellaneous Services
- Public Sewer Providers
- Public Water Providers
- Bayview Ridge UGA
- <u>Revenue & Capacity</u>
   <u>AnalysisRevenue &</u>
   <u>Capacity</u>
   <u>AnalysisRevenue &</u>
   <u>Capacity Analysis</u>

# **Miscellaneous Services**

# **Electric Power**

Electricity service to Skagit County is provided by Puget Sound Energy, a privately held utility.

# Parks and Recreation

The entirety of Skagit County is served by park and recreation facilities provided by the County Parks Department, which are described earlier in this document. There is also one independent park district in Skagit County: the entirety of Fidalgo Island is served by the Fidalgo Parks and Recreation District, which operates a pool and fitness center in Anacortes. Fidalgo Parks and Recreation District indicated it intends to develop a CFP during 20162017.

# Public Sewer Providers

The County does not usually plan for sewer service in rural areas as GMA does not allow sanitary sewer service to be extended to rural areas except in limited circumstances.

The County reviews all plans involving facilities in the unincorporated area, with particular attention being given to the growth forecasts that the districts use to project future wastewater flows. The comprehensive sewer plans are also reviewed to ensure the following: 1) the district's planning area boundaries are consistent with UGA boundaries and 2) to make sure an urban area has adequately planned for future service. Each of the plans is available on the **County's CFP website**.

MRSC maintains information on water and sewer districts statewide. Note that Sewer District #3 (Campbell Lake) was dissolved by Resolution 18290 on June 26, 2001.

# Sewer District #1 (La Conner)

Sewer District #1Provides sewer services primarily to residential La Conner, as well as a few seasonal businesses that operate in rural La Conner. The district's service area encompasses the Snee-oosh Beach area, on the west side of Skagit Bay (Hope Island area). Sewer District #1 is a member of the Washington Association of Sewer and Water Districts.

#### **Field Code Changed**



Non-County Capital Facilities & Public Sewer Providers

- Contents
- <u>County-Operated</u>
   <u>Capital</u>
   <u>FacilitiesCounty Operated Capital</u>
   <u>FacilitiesCounty Operated Capital</u>
   Facilities
- Non-County Capital Facilities
- Dike and Drainage Districts
- Fire Districts
- Error! Not a valid result for table.Error! Not a valid result for table.School Districts
- Miscellaneous Services
- Public Sewer Providers
- Public Water Providers
- Bayview Ridge UGA
- <u>Revenue & Capacity</u>
   <u>AnalysisRevenue &</u>
   <u>Capacity</u>
   <u>Analysis</u>Revenue &
   <u>Capacity Analysis</u>

# Sewer District #2 (Big Lake)

The Comprehensive Sewer Plan for Sewer District No. 2 was submitted to Skagit County and adopted by the Board of County Commissioners through Resolution R20080160 on March 25, 2008, and is incorporated by reference.

# Sewer District #4 (Bullerville Utility District)

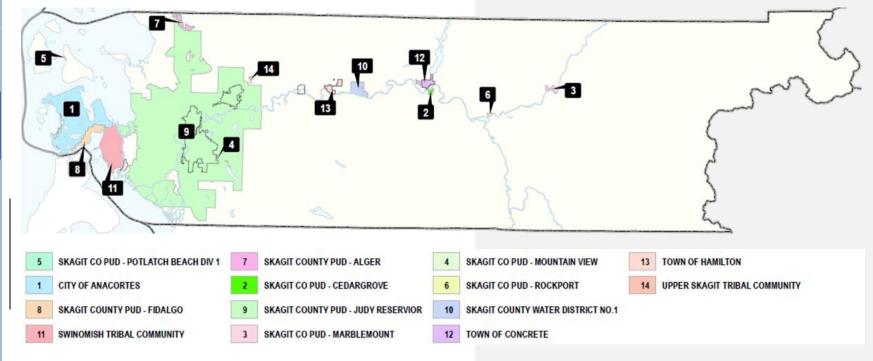
In May 2002, the Board of County Commissioners adopted Resolution R20020152 approving the formation of the Bullerville Sewer District generally surrounding Clark's Skagit River Resort near Marblemount. In December 2002, the Board of Commissioners adopted Resolution R20020412 changing the name of the district to Bullerville Utility District because it encompasses other utilities such as water, lighting, and drainage. In 2015, Sewer District #4 attempted to dissolve themselves by publishing a legal notice. The Prosecutor's Office has been working en<u>February 2017, Skagit County</u>-formally dissolv<u>ed</u>ing the district <u>through</u> ordinance 20170001. 2018 - 2023 CFP and TIP COPC Public Hearing Froe 75 of 137

# Capital Facilities Plan

Non-County Capital Facilities & Public Water Providers

- Contents
- <u>County-Operated</u>
   <u>Capital</u>
   <u>FacilitiesCounty-</u>
   <u>Operated Capital</u>
   <u>FacilitiesCounty-</u>
   Operated Capital
   Facilities
- Non-County Capital Facilities
- Dike and Drainage Districts
- Fire Districts
- Error! Not a valid result for table.Error! Not a valid result for table.School Districts
- Miscellaneous Services
- Public Sewer Providers
- Public Water Providers
- Bayview Ridge UGA
- <u>Revenue & Capacity</u>
   <u>AnalysisRevenue &</u>
   <u>Capacity</u>
   <u>Analysis</u>Revenue &
   <u>Capacity Analysis</u>

# Public Water Providers



Skagit County is served by several publicly owned water utilities and many private water associations. The two largest providers are the City of Anacortes and Skagit PUD. Skagit PUD operates several remote systems outside of its main Judy Reservoir service area. Water service planning is documented in the Skagit County Coordinated Water System Plan—Regional Supplement 2000.

The Public Water System Coordination Act and Department of Health implementing regulations (WAC Chapter 246-293 and specifically WAC 246-290-100) require that certain water purveyors prepare a Water System Plan identifying their proposed program for compliance with and implementation of responsibilities defined in the Coordinated Water System Plan. Skagit County does not itself provide water service to any area of the County, but it reviews all plans involving facilities in the unincorporated area, including municipal activities outside corporate boundaries, for consistency with the County's Comprehensive Plan and the Coordinated Water System Plan.

Due to the volume and complexity of information contained in these plans, inventory and financing information is not repeated in this Capital Facilities Plan. Copies of approved Water System Plans are kept on file with the Skagit County Health Department, and are considered part of the Skagit County Coordinated



Non-County Capital Facilities & Public Water Provider

Contents

- <u>County-Operated</u>
   <u>Capital</u>
   <u>FacilitiesCounty Operated Capital</u>
   <u>FacilitiesCounty Operated Capital</u>
   <del>Facilities</del>
- Non-County Capital Facilities
- Dike and Drainage Districts
- Fire Districts
- Error! Not a valid result for table.Error! Not a valid result for table.School Districts
- Miscellaneous Services
- Public Sewer Providers
- Public Water Providers
- Bayview Ridge UGA
- <u>Revenue & Capacity</u>
   <u>AnalysisRevenue &</u>
   <u>Capacity</u>
   <u>Analysis</u>Revenue &
   <u>Capacity Analysis</u>

Water System Plan. Skagit County Comprehensive Plan Chapter 9, Utilities Element, contains additional information on County water systems.

Water System Plans are available on the CFP website for the publicly owned water
 providers when shown in the table below. <u>The</u> Alger Water District was formed in
 February 1996 but dissolved in 2001 and turned over to Skagit PUD.

#### Table 5. Public water providers

Water System	Plan <del>(link)</del>	Governance	ERUs	Service Area (generall	(y)	Water Source (generally)	
City of Anacortes	<del>2011</del> 2011	City of Anacortes	9,545 ERU	City and much of Fida	Formatted: Default Paragraph Font, Fo	ont color: Auto	
Skagit PUD No. 1	<del>2007<u>2014</u></del>	Three-member board of commissioners	45,939 ERU		<b>Formatted:</b> Default Paragraph Font, Fo e Swinomish Channel and more ems	ont color: Auto + eight remote systems	
Swinomish Tribal Community	2011	Swinomish Tribe	482 ERU	Swinomish Reservatio	on	City of Anacortes	
Town of Concrete	<del>2012</del> 2012	Town of Concrete	506 ERU	Town of Concrete and	Formatted: Default Paragraph Font, Fo	ont color: Auto	
					Formatted: Default Paragraph Font, Fo	ont color: Auto	
Town of Hamilton	<del>2013</del> 2013	Town of Hamilton	120 ERU	Town of Hamilton and	Formatted: Default Paragraph Font, Fo	ont color: Auto	
				North, Range 6	Formatted: Default Paragraph Font, Font color: Auto		
Town of La Conner	<del>2009</del> 2009	Town of La Conner	1964 ERU	Town of La Conner no			
Town of Lyman	<del>2013</del> 2013	Town of Lyman	221 ERU	Town of Lyman and o existing distribution s			
Upper Skagit Public	_	Upper Skagit Tribe	_	Upper Skagit Reserva	Formatted: Default Paragraph Font, Fo	ont color: Auto	
Utility					Formatted: Default Paragraph Font, Fo	ont color: Auto	
Water District No. 1	<del>2006</del> 2006	Three-member	142 ERU	Highway 20 near Bird	Formatted: Default Paragraph Font, Fo	ont color: Auto	
		board of commissioners		Rasar State Park area	Formatted: Default Paragraph Font, Fo	ont color: Auto	
Bullerville Utility District	2004	Three member board of commissioners	75 ERU	Clark's Skagit River Re Marblemount and Ro	<del>esort on Highway 20 between</del> <del>ickport</del>	Three shallow wells; a primary and two backup sources	

ERU = Equivalent Residential Unit, used to equate non-residential or multi-family residential water usage to a specific number of single-family residences.

Anacortes's total ERUs excludes the refineries (pg 4-15).



Bayview Ridge UGA

- Contents
- <u>County-Operated</u>
   <u>Capital</u>
   <u>FacilitiesCounty-</u>
   <u>Operated Capital</u>
   <u>FacilitiesCounty-</u>
   <u>Operated Capital</u>
   <u>Facilities</u>
- Non-County Capital Facilities
- Dike and Drainage Districts
- Fire Districts
- <u>Error! Not a valid</u> <u>result for table.Error!</u> <u>Not a valid result for</u> <u>table.School Districts</u>
- Miscellaneous Services
- Public Sewer Providers
- Public Water Providers
- Bayview Ridge UGA
- <u>Revenue & Capacity</u>
   <u>AnalysisRevenue &</u>
   <u>Capacity</u>
   <u>Analysis</u>Revenue &
   <u>Capacity</u>
   <u>Capacity Analysis</u>

# Bayview Ridge UGA

# Overview

As the County's only non-municipal Urban Growth Area, the County is responsible for planning for capital facilities within the Bayview Ridge UGA. This chapter is intended to fully describe capital facilities planning for Bayview Ridge.

- Policies and background information for Bayview Ridge capital facilities are contained within the Bayview Ridge Subarea Plan Capital Facilities chapter.
- Frequently updated information (inventory, needs assessment, and analysis) are contained within this chapter or the rest of this CFP.

# County-Operated Capital Facilities

# County Parks

There are no county-owned parks located in the subarea. The Port of Skagit has a 10.4-mile trail system. The trails are gravel surfaced and approximately 8 feet in width. The trails connect to Josh Wilson and Farm to Market Roads with a future connection to SR 20 planned. This trail system augments and connects to future trails through the residential and community center areas. Regional facilities outside the Subarea include Bayview State Park, Padilla Bay National Estuarine Research Reserve, the county-leased Padilla Bay dike trail, and several ball fields.

# Level of Service (LOS) & Capacity Analysis

The following discussion of LOS standards for parks is adapted from the Skagit County Parks and Recreation Plan update adopted in 2013. A Level of Service analysis has traditionally been included in park and recreation plans as a useful way to inventory park and recreation facilities and to measure services to specific standards. Historically, a LOS value was calculated for each park and facility category based on population and then compared to a national standard. The practice of quantifying local levels of service to a national standard has not proven to be beneficial or justifiable. Each city, county or state's resources and needs are unique. Planning for parks services must arise from the abilities and goals of each individual jurisdiction. Because of this, the National Recreation and Park Agency ceased publishing their LOS standards.

Although LOS standards give an indication as to the degree of facilities and programs comparable Washington State counties provide their citizens, there are



#### Bayview Ridge UGA

- ♥ County-Operated Capital Facilities
- Contents
- <u>County-Operated</u>
   <u>Capital</u>
   <u>FacilitiesCounty Operated Capital</u>
   <u>FacilitiesCounty Operated Capital</u>
   <del>Facilities</del>
- Non-County Capital Facilities
- Dike and Drainage Districts
- Fire Districts
- <u>Error! Not a valid</u> <u>result for table.Error!</u> <u>Not a valid result for</u> <u>table.School Districts</u>
- Miscellaneous Services
- Public Sewer Providers
- Public Water Providers
- Bayview Ridge UGA
- <u>Revenue & Capacity</u> <u>AnalysisRevenue &</u> <u>Capacity</u> <u>Analysis</u>Revenue & <u>Capacity Analysis</u>

many other dynamic factors contributing to priorities/need in Skagit County. Skagit County need assessments are developed using public input, survey results, observed "use patterns," as well as LOS comparisons of other counties. A combination of these contributory factors are weighed and ultimately ranked as to their overall degree of need. These results, along with current and forecasted population numbers, are used to determine an existing and future need statement.

The Skagit County Parks and Recreation (SCPR) department uses a four-pronged approach to assess facility and park needs. LOS standards are part of the formula used when establishing recreational needs. The formula has the following components:

- LOS standards, which provide service levels from other Washington State Counties and provide guidance in establishing LOS standards in Skagit County;
- Public input, which provides fundamental information from those who use or oversee facilities and programs in Skagit County and indicate facility or program need;
- Use patterns, which provides information from those who use or oversee facilities and programs in Skagit County and indicate facility or program need;
- Surveys, which provide a statistically valid means of distinguishing the needs of Skagit County residents.

The "level of service" standards are derived from an average of three Washington State counties. The counties used for comparison are Whatcom, Snohomish, and Spokane. Level of Service (LOS) standards are often derived by the number and size of facilities without accounting for the facility conditions. The condition of facilities becomes important for making proper comparisons in service levels. It is one of the reasons SCPR is incorporating several other factors into the equation when determining priorities.

#### DEFICIENCIES & PROPOSED IMPROVEMENTS

The 201<u>3</u>? Parks and Recreation Plan <u>recognizes that the Bayview Ridge UGA is</u> being developed at a higher density than other surrounding unincorporated lands. To provide park service to this area, a community park site and trails are proposed. The timeline of development for this park will parallel the timeline for other Bayview Ridge UGA infrastructure. Trail corridors connecting to the Port of Skagit's trail system are highly recommended. proposed a community park site and trails to serve the planned development in Bayview Ridge, when the subarea was slated for additional residential development. With new urban residential

#### Comment [SP10]: This information is still current.



#### Bayview Ridge UGA

Non-County Capital Facilities

#### Contents

- County-Operated
   Capital
   FacilitiesCounty Operated Capital
   FacilitiesCounty Operated Capital
   Facilities
   Facilities
- Non-County Capital Facilities
- Dike and Drainage Districts
- Fire Districts
- Error! Not a valid result for table.Error! Not a valid result for table.School Districts
- Miscellaneous Services
- Public Sewer Providers
- Public Water Providers
- Bayview Ridge UGA
- <u>Revenue & Capacity</u>
   <u>AnalysisRevenue &</u>
   <u>Capacity</u>
   <u>AnalysisRevenue &</u>
   <u>Capacity Analysis</u>

removed, connections to the Skagit Port trails and pocket parks are recommended throughout new light industrial development.

### Solid Waste

#### SYSTEM DESCRIPTION

Waste collection in Bayview Ridge is provided by Waste Management Northwest on a voluntary basis. Waste Management Northwest provides weekly collection of both solid waste and recyclables. Collected waste is hauled to the county's main transfer station located within the Subarea at the intersection of Ovenell and Farm to Market Roads. Residents and businesses within unincorporated Skagit County may also choose to self-haul solid waste and recyclables to the transfer station.

#### LEVEL OF SERVICE (LOS) & CAPACITY ANALYSIS

The LOS for solid waste is defined as six pounds per person per day. This LOS is used to determine the volume that must be accommodated within the transfer stations. The Skagit County Public Works Department Solid Waste Division reports that there are no current deficiencies or anticipated improvements. <u>The Division anticipates adoption of an updated Solid Waste Management Plan in early 2018</u>.

# Non-County Capital Facilities

# **Fire Protection**

Three fire protection districts, operating out of three fire stations, now serve the Bayview Ridge Subarea. The extent of development within the Subarea and the designation of the Port of Skagit property as a UGA have prompted on-going planning efforts between the fire districts to determine how to best serve the area. Currently, fire protection services are provided as follows:

Fire Protection District No. 2 is a volunteer district serving the area south of SR 20 and a majority of the Bayview Ridge Heavy Industrial area. The District No. 2 station is located south of SR 20 and has been expanded by the addition of one more bay in anticipation of meeting future demand. The signalization of the SR 20/Farm to Market Road intersection enables emergency vehicles from the District to pass easily across SR 20 by triggering a red light. The majority of District No. 2's protection area lies outside the Bayview Ridge Subarea.

Comment [SP11]: Possible the end of this year.

Comment [SP12]: Consistent with 2014 update.



٠

# **Capital Facilities Plan** 2018-2023

- Bayview Ridge UGA
- ✤ Non-County Capital
- Contents
- County-Operated Capital FacilitiesCounty-Operated Capital FacilitiesCounty-**Operated Capital** Facilities
- Non-County Capital Facilities
- Dike and Drainage Districts
- Fire Districts
- Error! Not a valid result for table.Error! Not a valid result for table.School Districts
- Miscellaneous Services
- Public Sewer Providers
- Public Water Providers
- Bayview Ridge UGA
- Revenue & Capacity AnalysisRevenue & Capacity AnalysisRevenue & Capacity Analysis

- Fire Protection District No. 12, also a volunteer district, provides fire protection services to the area north of Josh Wilson Road and west of Farm to Market Road, as well as the PACCAR Technical Center (within the Bayview Ridge Subarea). The District 12 station is located in the community of Bayview, north and west of the Bayview Ridge Subarea.
- Fire Protection District No. 6, serving the majority of the Subarea, is co-. located with the Burlington Fire Department, and serves an area extending west from Burlington to include the Bayview Ridge residential area and Country Club, the 1800-plus-acre Port of Skagit ownership, and all private UGA acreage previously within Fire District No.12 north of Ovenell Road (excluding the PACCAR Technical Center).

Fire District No. 6 serves an approximate 29-square mile area. The District contracts with the City of Burlington Fire Department and the two entities essentially operate as one department. Fire District No. 6, itself, has no full or part time employees. The City of Burlington employs six full time personnel and has approximately 37 part-time, paid on-call volunteer personnel. These city employees, using a combination of city and Fire District fire fighting vehicles, provide service within the City of Burlington and, by contract, to the Fire District.

Fire District No. 6 constructed a new fire station in 2005 on a donated 60,000square-foot parcel on Peterson Road within the Bayview Ridge Subarea. The 7,000-square-foot station is manned under a residential fire fighter program supplemented by part-time and volunteer firefighters. The Fire District purchased one new fire engine in 2015 and is expecting delivery in December. Two engines, rescue truck, and an aid care are housed at the Bay Ridge Station. One engine, a salvage truck, and either a tender or second fire engine are housed at the new station.

The Bayview Ridge UGA must meet LOS requirements for urban level fire protection service. These requirements are specified in the Countywide Planning Policies. Based on Countywide Planning Policy No. 1.7, the LOS standard for UGAs is an ISO grading of five or better. ISO ratings measure the level of fire service protection available within a fire district. The ratings are based on a number of factors, including training, equipment, water availability, and response capability. Ratings fall within a scale of one to ten, with the lower number being better. An "A" next to a rating stands for tanker credit, which means that the district can provide a certain amount of water in a continuous flow for a specified time.



#### Bayview Ridge UGA

- ✤ Non-County Capital Facilities
- Contents
- <u>County-Operated</u>
   <u>Capital</u>
   <u>FacilitiesCounty Operated Capital</u>
   <u>Facilities</u>County Operated Capital
   Facilities
- Non-County Capital Facilities
- Dike and Drainage Districts
- Fire Districts
- Error! Not a valid
   result for table.Error!
   Not a valid result for
   table.School Districts
- Miscellaneous Services
- Public Sewer Providers
- Public Water Providers
- Bayview Ridge UGA
- <u>Revenue & Capacity</u>
   <u>AnalysisRevenue &</u>
   <u>Capacity</u>
   <u>AnalysisRevenue &</u>
   <u>Capacity Analysis</u>

## Deficiencies & Proposed Improvements

Long-range fire protection needs will require increases in equipment, training, and manpower to maintain an effective level of protection. Fire District No. 6 will experience the greatest increase in demand for service. With increased development of the Bayview Ridge UGA, increased full-time employment, as opposed to volunteer service, can be expected to occur.

Fire hydrant placement in industrial development must be adequate to provide sufficient volume and pressure for firefighting needs. These needs can be met through adoption and enforcement of development standards.

Fire District No. 6 identified the need to retrofit the rescue truck with an on-board compressor to allow filling SCBA bottles at the scene of a fire and was identified by staff and Commission last year, and has submitted a grant application through FEMA to assist with the purchase. With projected growth and rise in service calls through 2025, District No. 6 sees the need to build a satellite fire station east of Burlington by 2018.

Fire District No. 2's Capital Improvement Plan for 2013 includes replacement of an engine/pumper at station 1 for \$300,000 from bank reserves in 2014, and a second replacement at station 2 for \$450,000 from bank reserves in 2018.

Skagit County has no has no updated capital facilities information for  $201\underline{86}$  from Fire District No. 12.

# Public Water

# System Description

Public water service within the Bayview Ridge Subarea is provided by Skagit Public Utility District No. 1 (Skagit PUD). The majority of the Subarea is served by public water, although a few single-family homes are still served by private wells.

Skagit PUD has certificated and pending water rights to 35.8 million gallons per day of source water per year. Skagit PUD provides water service to new developments and, together with the City of Anacortes, serves the County's urban areas. Skagit PUD infrastructure is recorded on maps and in individual project files in the District's office.

Water Supply. Skagit PUD obtains its primary water supply from the Cultus Mountain watershed. A portion of the waters of Gilligan, Salmon, Mundt, and Turner Creeks are diverted to Judy Reservoir. This reservoir is created by two dams and stores 1,450-million gallons at water surface elevation 465 feet. A new pump station and pipeline from the Skagit River to Judy Reservoir provides a more reliable alternative source of supply. A large portion of the unincorporated County



#### Bayview Ridge UGA

- ✤ Non-County Capital Facilities
- Contents
- <u>County-Operated</u>
   <u>Capital</u>
   <u>FacilitiesCounty Operated Capital</u>
   <u>FacilitiesCounty Operated Capital</u>
   Facilities
- Non-County Capital Facilities
- Dike and Drainage Districts
- Fire Districts
- <u>Error! Not a valid</u> <u>result for table.Error!</u> <u>Not a valid result for</u> <u>table.School Districts</u>
- Miscellaneous Services
- Public Sewer Providers
- Public Water Providers
- Bayview Ridge UGA
- <u>Revenue & Capacity</u>
   <u>AnalysisRevenue &</u>
   <u>Capacity</u>
   <u>Analysis</u>Revenue &
   <u>Capacity Analysis</u>

population is served by the Judy Reservoir system. The Bayview Ridge area is currently served by interties with the City of Anacortes. Skagit PUD has long-term plans to provide service to Bayview Ridge from the Judy Reservoir through a series of projects scheduled to be completed by the year 2020. With its 1996 Skagit River Memorandum of Agreement, Skagit PUD does not anticipate any shortage of supply before 2050.

**Treatment and Storage.** Water is pumped from Judy Reservoir to the water treatment plant. The treatment plant has been expanded to 30 MGD peak flow. Treated water flows from the treatment plants to 4.2 million gallon storage tanks that supply the transmission system by gravity.

**Transmission and Distribution.** The transmission and distribution pipelines of the Judy Reservoir system consist of over 595 miles of water mains, and over 31 million gallons of potable water storage capacity.

# Level of Service (LOS) & Capacity Analysis

The Skagit County Coordinated Water Supply Plan has adopted levels of service shown in the table below. The adopted 2000 standards represent a decrease from previous years due to public awareness and water conservation methods.

Table 6. Water demand standards

LOS 2000
135
90
2:1
2.6:1

Water demand projections for the years 2000, 2010, 2020, 2030, 2040, and 2050 have been made using the water demand standards along with the population, commercial, and industrial growth projections for the PUD No. 1 water service area. Year 2050 peak day demand for the District's service area is forecasted in the 2000 Skagit County Coordinated Water System Plan to be 70.2 MGD.

#### BAYVIEW RIDGE SUBAREA

Water system improvements in the Bayview Ridge Subarea have responded to the needs of the Skagit Regional Airport, industrial development, and the residential subdivisions located in the eastern portion of the Subarea. The Subarea is currently served by PUD No. 1 through an intertie with the City of Anacortes. Distribution lines in Bayview Ridge range from 3 to 18 inches in diameter. There were 586 residential and commercial meters in 1994, and approximately 726 Comment [SP13]: Still the 2000 plan.



- Bayview Ridge UGA
- Contents
- <u>County-Operated</u>
   <u>Capital</u>
   <u>FacilitiesCounty Operated Capital</u>
   <u>Facilities</u>County Operated Capital
   Facilities
- Non-County Capital Facilities
- Dike and Drainage Districts
- Fire Districts
- <u>Error! Not a valid</u> <u>result for table.Error!</u> <u>Not a valid result for</u> <u>table.School Districts</u>
- Miscellaneous Services
- Public Sewer Providers
- Public Water Providers
- Bayview Ridge UGA
- <u>Revenue & Capacity</u>
   <u>AnalysisRevenue &</u>
   <u>Capacity</u>
   <u>Analysis</u>Revenue &
   <u>Capacity Analysis</u>

meters in 2000. One of the district's top ten high demand customers, Sierra Pacific Industries mill, is located in the subarea.

The PUD's <u>water system plan</u>capital improvement plan anticipates urban development of the full Urban Growth Area (UGA) and includes a series of projects that will provide service to the UGA from the Judy Reservoir system by the year 2020. A new 2.9 million gallon storage reservoir for the Bayview Ridge area was constructed in 1999. This reservoir was sized to accommodate increased storage and to reduce reliance on the intertie with the Anacortes system. Available reservoir storage is dependent on the topography of the area served so as to maintain minimum pressure. However, it is expected that the tank could serve 8,290 Equivalent Residential Units (ERUs) at build-out for this Subarea.

A portion of Ovenell Road does not have public water installed. This section of line will be installed by the developer when property in the area is further developed.

# Wastewater

### System Description

The City of Burlington provides sewer service to the industrial area and existing residential subdivisions within Bayview Ridge. Burlington's sanitary sewer system consists of a wastewater treatment plant and numerous collection system facilities and sewer mains.

Burlington's sewer system service area includes the area within the city limits, as well as surrounding unincorporated areas. The service area is divided into the western (including Bayview Ridge) and eastern service areas. Burlington purchased the Port of Skagit's sanitary sewer collection system in 2000, after expiration of the original interlocal agreement for service. Port tenants are Burlington city sewer customers.

# Level of Service (LOS) & Capacity Analysis

Adequate design of wastewater treatment and conveyance facilities requires the determination of the quantity and quality of wastewater generated from each of the contributing sources. Increases in wastewater flows can be attributed to a variety of sources: population and commercial growth in sewered areas, extension of sewer service to areas previously on septic systems, and increases in infiltration and inflow. The majority of flow increases to the western service area will be generated by extension of sewer service into the Bayview Ridge residential area and general growth within the UGA.

2018 - 2023 CFP and TIP COPC Public Hearing ace 84 of 137

> The flow design standards established in the 1996 City of Burlington Wastewater Facilities Plan are summarized below. "GPCD" means gallons per capita per day;

"GPAD" means gallons per acre per day.

Table 7. Wastewater flow standards

2018-2023	Average Dry Weather Flow	LOS
	Residential (gpcd)	70
Bayview Ridge UGA	Commercial (gpad)	1,200
Non-County Capital	Industrial – West Service Area (gpad)	500
Facilities	Industrial – East Service Area (gpad)	1,200

Contents

County-Operated Capital FacilitiesCounty-**Operated Capital** FacilitiesCounty-**Operated Capital** Facilities

**Capital Facilities Plan** 

- Non-County Capital Facilities
- Dike and Drainage Districts
- Fire Districts
- Error! Not a valid result for table.Error! Not a valid result for table.School Districts
- Miscellaneous Services
- Public Sewer Providers
- Public Water Providers
- Bayview Ridge UGA
- Revenue & Capacity AnalysisRevenue & Capacity AnalysisRevenue & Capacity Analysis

The table below shows the wastewater flow projections for the years 2007-8 and 2025. Projections were made using the flow design standards along with the population, commercial, and industrial growth projections for the City of Burlington sewer service area.

Table 8. Wastewater flow projections

Flow (MGD)	2007-8	2025
Avg. Dry Weather Flow	1.37	3.73
Avg. Annual Flow	1.6	4.48
Max. Monthly Flow	1.94	5.05
Peak Daily Flow	2.16	8.84

# **Deficiencies & Proposed Improvements**

The City of Burlington wastewater treatment plant expansion was completed in 2001. This expansion to 3.79 million gallons per day provides treatment capacity through 2025.

Numerous improvements to the sewer collection system have been made in the last decade to serve the growing industrial area. For example, pump station #8 was added at Peterson and Avon Allen Roads in order to provide an independent pressure flow from the base of the hill to the sewer treatment plant. Further upgrades will need to be made, most notably along Peterson Road, and these improvements will be financed by developers of adjacent properties.

#### Formatted: Highlight



#### Bayview Ridge UGA

✤ Non-County Capital

- Contents
- County-Operated Capital FacilitiesCounty-**Operated Capital** FacilitiesCounty-**Operated Capital** Facilities
- Non-County Capital Facilities
- Dike and Drainage Districts
- Fire Districts
- Error! Not a valid result for table.Error! Not a valid result for table.School Districts
- Miscellaneous Services
- Public Sewer Providers
- Public Water Providers
- Bayview Ridge UGA
- Revenue & Capacity AnalysisRevenue & Capacity AnalysisRevenue & Capacity Analysis

# Schools

# System Description

The Burlington-Edison School District has five elementary schools and one high school. The Bayview Ridge Subarea is served by Bay View Elementary, located adjacent to the subarea on the north side of Josh Wilson Road, and Burlington-Edison High School, located in the City of Burlington. According to the School District's 20161 six-year Capital Facilities Plan, the District's permanent capacity is 3,150, whereas the full-time equivalent enrollment in 2015-20162012 2013, was 3,69984. The School District is using portable classrooms to house students until new permanent facilities become available.

# Level of Service (LOS) & Capacity Analysis

The district's standard of service is a class size of 25 students per classroom. Portable classrooms used to house the excess enrollment "are not included in the calculation of the District's permanent capacity." Furthermore, the standard may need to be adjusted as the student population changes, according to the district's capital facilities plan.

The District's 2016 Capital Facilities Plan forecasts an enrollment increase of 2.8 percent, or approximately 106 students, in the next six years.

# **Deficiencies & Proposed Improvements**

The School District relates projections of new dwelling units to the number of new K-12 students. Because the Bayview Ridge Subarea Plan no longer anticipates significant residential growth within the UGA, there will be minimal impact on the school district.

# Drainage

### SYSTEM DESCRIPTION

Existing surface drainage within the Bayview Ridge Subarea is accommodated by drainage systems (primarily open ditches) in the developed areas and by sheet flow in undeveloped areas. No natural channelized systems exist within the Subarea. Higgins Slough flows along the southeast corner of the Subarea. The southeastern and southwestern portions of the Subarea lie within Drainage District 19; the remainder of the Subarea lies within the Skagit County Drainage Utility and Drainage District No. 14. Downstream, drainage from Bayview Ridge flows to sloughs which outlet to Padilla Bay and to drainage ditches constructed and maintained by Drainage Districts No. 14 and 19, Dike and Drainage District No. 12, and the Skagit County Drainage Utility.

Comment [SP14]: Still accurate.

Comment [SP15]: Still accurate.



#### Bayview Ridge UGA

- Non-County Capital Facilities
- Contents
- <u>County-Operated</u>
   <u>Capital</u>
   <u>FacilitiesCounty Operated Capital</u>
   <u>FacilitiesCounty Operated Capital</u>
   Facilities
- Non-County Capital Facilities
- Dike and Drainage Districts
- Fire Districts
- <u>Error! Not a valid</u> <u>result for table.Error!</u> <u>Not a valid result for</u> <u>table.School Districts</u>
- Miscellaneous Services
- Public Sewer Providers
- Public Water Providers
- Bayview Ridge UGA
- <u>Revenue & Capacity</u>
   <u>AnalysisRevenue &</u>
   <u>Capacity</u>
   <u>Analysis</u>Revenue &
   <u>Capacity Analysis</u>

As the Bayview Ridge Subarea has developed, the increased impervious surfaces have resulted in increased volumes of surface water runoff and increased peak flow rates. The increased runoff can impact the low-lying farmlands, which are typically within one of the Drainage Districts. Some stormwater detention and water quality facilities have been constructed within the Subarea, including within the Port of Skagit ownership. Although detention facilities have been constructed within the residential area, these facilities are not always adequately maintained, and, in some instances, this results in little or no detention capability.

In July 1995, Drainage District No. 19 entered into an agreement with the Port of Skagit to accept runoff from Port property. The Port compensates the District for capital costs associated with improvements to the District's drainage system that are required to accommodate the additional runoff. The District is not responsible for the Port's stormwater system outside of the District's boundary.

Downstream recipients of stormwater runoff from the Bayview Ridge Subarea include Drainage Districts 14, and 19, and Dike and Drainage District 12. For Districts 12 and 14, the downstream drainage district ditch systems are at capacity, and runoff from the Subarea can increase flooding of farmland near the base of the hill. The individual Districts have different drainage facilities and consequently, different approaches to accommodating upland drainage. Stormwater discharge to downstream drainage district facilities has historically not been coordinated.

In 2007, Skagit County completed the Bay View Watershed Stormwater Management Plan for the Bayview sub-basin to determine the impacts of the increased stormwater discharge due to development within the Subarea.

#### LEVEL OF SERVICE (LOS) & CAPACITY ANALYSIS

Drainage District 19 maintains all drainage facilities within the Indian Slough Basin, which is divided into the Little Indian Slough Basin and the Big Indian Slough Basin. This drainage basin encompasses most of the designated Urban Growth Area. Because of its trend toward urbanization, many stormwater treatment and conveyance systems already exist within this drainage basin, including a pump station at the outlet. Flooding in Big Indian Slough appears to be concentrated near the confluence of the runoff from the Urban Growth Area, including Skagit Regional Airport, and the main stem of Big Indian Slough. Widening of the Big Indian Slough channel is proposed by the Bay View Watershed Stormwater Management Plan to alleviate the flooding in this area. To mitigate for flooding in Little Indian Slough, the County has replaced the Farm-to-Market Road culvert and obtained a flood easement for the parcel near the outlet, just upstream of Bayview-Edison Road.

#### Comment [SP16]: Still up to date.

2018 - 2023 CFP and TIP CPC Public Hearing

# Capital Facilities Plan

#### Bayview Ridge UGA

- Non-County Capital Facilities
- Contents
- <u>County-Operated</u>
   <u>Capital</u>
   <u>FacilitiesCounty Operated Capital</u>
   <u>Facilities</u>County Operated Capital
   Facilities
- Non-County Capital Facilities
- Dike and Drainage Districts
- Fire Districts
- <u>Error! Not a valid</u> <u>result for table.Error!</u> <u>Not a valid result for</u> <u>table.School Districts</u>
- Miscellaneous Services
- Public Sewer Providers
- Public Water Providers
- Bayview Ridge UGA
- <u>Revenue & Capacity</u>
   <u>AnalysisRevenue &</u>
   <u>Capacity</u>
   <u>Analysis</u>Revenue &
   <u>Capacity Analysis</u>

Dike and Drainage District No. 12, adjoining the Subarea on the west, utilizes a system of pumps and tide gates to discharge water to Padilla Bay at No Name Slough. There are few ponds or stormwater detention facilities within the No Name Slough basin. One primary detention facility is located on the PACCAR property. <u>Pursuant to the Bay View Watershed Stormwater Management Plan –</u> <u>Phase 2 report issued in 2010, i</u>Increased pumping capacity is proposed to reduce the flooding in the slough's lowland areas. In addition, replacement of several undersized culverts is recommended.

Drainage District 14 lies northeast of the Subarea. A drainage analysis was prepared by the District in 2002 (Letter Report, January 29, 2002, Semrau Engineering) which analyzed the capacity of the District's ditches and outfalls. That portion of the Bayview Ridge Subarea that drains to District No. 14, drains to the South Spur Ditch, which flows into the Joe Leary Slough system. The outfall of the Joe Leary Slough is dependent on tidal fluctuations. The County Drainage Utility has worked with District No. 14 to increase the capacity of the South Spur Ditch and Joe Leary Slough. A backflow prevention structure will be constructed by District No. 14 in the South Spur Ditch to minimize the impact of backwater effects near its confluence with Joe Leary Slough. As with the other drainage basins in the Bay View Watershed area, flooding in Joe Leary Slough is largely driven by the tidal cycle. The Bay View Watershed Stormwater Management Plan recommends several alternatives, such as construction of a slough bypass, conveyance modifications to allow additional storage near the outlet, and a pump station at the outlet.

#### DEFICIENCIES & PROPOSED IMPROVEMENTS

As Bayview Ridge continues to grow, the increased development will result in additional surface water runoff.

The majority of drainage from the Port of Skagit ownership discharges to a Drainage District No. 19 ditch crossing Higgins Airport Way, just north of SR 20. This ditch eventually discharges into Big Indian Slough and Padilla Bay.

The 2013 Port of Skagit Stormwater Management Program 1998 Port of Skagit Bayview Business and Industrial Park and Skagit Regional Airport Stormwater Management Plan addresses existing and potential drainage problems within the Port ownership. The drainage system consists of roadside ditches, detention/ retention ponds, culverts, and conveyance pipes. The Skagit Regional Airport Stormwater Management Plan includes a detailed storm drainage capital improvement program and to date, improvements have been constructed as proposed. Within the Bayview Business Park, stormwater detention is provided on a regional basis, but water quality treatment is the responsibility of individual



#### Bayview Ridge UGA

- Non-County Capital Facilities
- Contents
- <u>County-Operated</u>
   <u>Capital</u>
   <u>FacilitiesCounty-</u>
   <u>Operated Capital</u>
   <u>FacilitiesCounty-</u>
   Operated Capital
   Facilities
- Non-County Capital Facilities
- Dike and Drainage Districts
- Fire Districts
- Error! Not a valid result for table.Error! Not a valid result for table.School Districts
- Miscellaneous Services
- Public Sewer Providers
- Public Water Providers
- Bayview Ridge UGA
- <u>Revenue & Capacity</u>
   <u>AnalysisRevenue &</u>
   <u>Capacity</u>
   <u>Analysis</u>Revenue &
   <u>Capacity Analysis</u>

properties. Water treatment facilities are included in detention facilities for the Airport, however.

Runoff from privately held industrial lands (i.e. outside the Port ownership) will be required to meet County surface water/drainage requirements contained in SCC 14.32. Both detention and water quality treatment will be provided on a lot-by-lot basis as development occurs.

The Stormwater Management Plan for the Bayview Sub\_basin addresses issues such as a capital facilities program and financing plan which recognizes the interrelationship and overlap between the County Drainage Utility and Dike and Drainage District No. 12 and Drainage Districts 14 and 19. Agreements have been developed between the County Drainage Utility and Drainage Districts 12 and 14 to coordinate discharge to the downstream drainage facilities; a future agreement will be developed with District 19. Project developers will provide drainage infrastructure at the time of development that will be consistent with the standards and BMPs presented in the Department of Ecology 2012 Stormwater Management Manual.

For stormwater projects related to Bayview Ridge, see Stormwater Management in this plan.



Revenue & Capacity Analysis & Overview

- Contents
- <u>County-Operated</u>
   <u>Capital</u>
   <u>FacilitiesCounty Operated Capital</u>
   <u>FacilitiesCounty Operated Capital</u>
   Facilities
- Non-County Capital Facilities
- Dike and Drainage Districts
- Fire Districts
- <u>Error! Not a valid</u> <u>result for table.Error!</u> <u>Not a valid result for</u> <u>table.School Districts</u>
- Miscellaneous Services
- Public Sewer Providers
- Public Water Providers
- Bayview Ridge UGA
- <u>Revenue & Capacity</u>
   <u>AnalysisRevenue &</u>
   <u>Capacity</u>
   <u>AnalysisRevenue &</u>
   <u>Capacity Analysis</u>

# Revenue & Capacity Analysis

# Overview

A key feature of the CFP is providing public facility capacity to meet current demand based on capacity assumptions and population trends. The CFP should relate to the adopted land use plan, should utilize the same or compatible population growth and distribution projections, and should share the same planning horizon (currently 2025) to achieve consistency.

GMA requires the CFP include a *requirement to reassess the land use element* if probable funding falls short of meeting existing needs and to ensure that the land use element, capital facilities plan element, and financing plan within the capital facilities plan element are coordinated and consistent. This section analyzes the foregoing inventory, needs, and levels of service, along with the expected revenues and expenditures within the next six-years, to determine if reassessment is necessary.

# Assumptions

# Population Growth Assumptions

Estimated capital facilities needs for this plan are based on the population projections in Countywide Planning Policy 1<u>, amended in 2016</u>.

<u>TBecause the Capital Facilities Plan is part of the Comprehensive Plan, and GMA</u> requires that all parts of the Comprehensive Plan be internally consistent.<sub>27</sub> <u>T</u>the Capital Facilities Plan must continue to use the population projections that have been adopted by the County (and cities) as part of the Countywide Planning Policies and the Comprehensive Plan-until new ones are adopted and the <u>entire</u> <u>Comprehensive Plan is updated</u>.<sup>11</sup>

This Capital Facilities Plan plans for growth in unincorporated Skagit County outside of urban growth areas. The Bayview Ridge UGA is not included in these figures. Planning for capital facilities for the Bayview UGA is contained in the Bayview Ridge Subarea Plan. Comment [SP17]: Both updated in 2016.



Revenue & Capacity Analysis & Conclusion

#### Contents

<u>County-Operated</u>
 <u>Capital</u>
 <u>FacilitiesCounty Operated Capital</u>
 <u>FacilitiesCounty Operated Capital</u>
 <u>Facilities</u>

- Non-County Capital Facilities
- Dike and Drainage Districts
- Fire Districts
- Error! Not a valid result for table.Error! Not a valid result for table.School Districts
- Miscellaneous Services
- Public Sewer Providers
- Public Water Providers
- Bayview Ridge UGA
- <u>Revenue & Capacity</u>
   <u>AnalysisRevenue &</u>
   <u>Capacity</u>
   <u>Analysis</u>Revenue &
   <u>Capacity Analysis</u>

# Conclusion

Each of the needs identified in the County-owned capital facilities chapter has a planned project and a reasonable expected funding source for projects within the next six years.

The existing inventory of County capital facilities, plus the projects listed in the CFP, will enable the County to accommodate existing needs and provide adequate public facilities for the County's expanding population. No reassessment of the land use element is therefore required.

#### NOTES

<sup>11</sup> Internal consistency requires all elements of a comprehensive plan to be based upon the same planning period and the same population projections. Evergreen Islands v. Skagit County 00-2-0046c (FDO, 2-6-01).

#### Comment [SP18]: Still accurate.

# 2018-2023 ATTACHMENT 2 SIX-YEAR TRANSPORTATION IMPROVEMENT PROGRAM

# THESE NEW PROJECTS ARE BEING CONSIDERED FOR INCLUSION ON THE 2018-2023 SIX-YEAR TRANSPORTATION IMPROVEMENT PROGRAM

### **Active Warning Signs**

This project will install active warning signs for icy road conditions on Alger Cain Lake Road and South Skagit Highway, where there are a high number of crashes that can be contributed to ice on roadway.

(Pg 1)

### Farm to Market / Josh Wilson Intersection Improvements

This project will be seeking Highway Safety Improvement Program (HSIP) funding to make safety improvements at the intersection of Farm to Market Road and Josh Wilson Road.

(Pg 9)

### **Guardrail (Installation and Upgrades)**

This project will install and/or upgrade guardrail at locations on Bow Hill Road and South Skagit Highway to protect vehicles from run off the road crashes.

(Pg 16)

# THESE PROJECTS ARE ANTICIPATED TO REMAIN ON THE 2018-2023 TRANSPORTATION IMPROVEMENT PROGRAM

### Bay View Edison Joe Leary Slough Bridge

This project will be seeking funding through the Federal Highways Bridge Program to replace/repair the bridge deck and make minor repairs to the bridge. Currently the majority of the bridge deck is in condition state 2 (patched) or condition state 3 (loss of material or delaminating). (Pg 2)

### **Bow Hill Road Reconstruction**

The County received \$2.3 Million from the Rural Arterial Program (RAP) funding from the State County Road Administration Board. We are at 95% design for this project and will be at 100% when the bank stabilization wall designs are completed. Design should be completed in 2017 and construction will be scheduled dependent on other projects in the vicinity.

(Pg 3)

### Bradshawe Road Rehabilitation

This work will improve the shoulders and roadway between McLean Road and Summers Drive followed by applying a cap over the existing concrete panels to improve and stabilize the road surface. Design of the project is scheduled for 2019 and is anticipated to go to construction in 2020.

(Pg 4)

# Centennial Trail (Big Rock to Clear Lake) – (On Regional TIP)

The County has received \$100,000 from the Transportation Alternatives Program (Fed) for survey and a preliminary design of the trial. This project design a non-motorized path from Big Rock to Clear Lake as part of the connection or portion of the Centennial Trail the currently runs through Snohomish County. Survey was completed in 2016 and the County was awarded \$215,250 in Federal funding to complete the design phase of the project. We will be seeking additional funding for the construction phase through various grant programs as they become available. (Pg 5)

# Concrete Sauk Valley Road (Milepost 13.0)

The Sauk River is eroding land and has encroached on Concrete Sauk Valley Road. Preliminary counter measures were installed in 2013, but the County will need to determine a permanent repair to stabilize the bank and stop the erosion into Concrete Sauk Valley Road. The County issued a Request For Qualifications (RFQ) from consulting firms and will be interviewing. The firm selected will provide Public Works with three alternative repairs and the one selected will provide a 30% design to help seek additional grant funding for construction. (Pg 6)

# Cook Road Reconstruction (Intersection I-5 Ramps to Green Road)

Staff is seeking grant funding to help in the improvement of the Cook Road / Old Hwy 99 intersection to improve traffic flows through the intersection and I-5 ramps. The project limits are from the Cook Road I-5 interstate off ramp to Green Road. Washington State Department of Transportation, Sedro-Woolley, Burlington, and The Skagit Council of Governments are partnering to sponsor a study due to the impacts of the I-5 ramps and the Cook Road/Old Hwy 99 North intersection. This intersection is a chronic issue, and may require additional measures to address the at-grade rail road crossing. The current cost estimate does not reflect the associated cost that could include major interchange reconstruction such as overpass improvements or at-grade railroad crossing improvements for such a project. (Pg 7)

# Francis Road Section 1, milepost 5.05 to 5.66 – (On Regional TIP)

This project will reconstruct, widen, and address drainage concerns on this section of Francis Road to current standards and improve safety. This section of Francis Road that intersects with State Route 9 has been awarded grant funding through the States Rural Arterial Preservation (RAP) program for \$900,000. In addition, the County was awarded \$250,000 in Federal Surface Transportation Program funding to help with design. Public Works goal is too constructed in 2018 at the same time as the State project on SR 9 and Francis Road. Staff will work with WSDOT to coordinate projects and try to reduce impacts to the public traveling this roadway.

(Pg 11)

2018 - 2023 CFP and TIP PC Public Hearing

## Francis<sup>®</sup> Road Section 3, milepost 2.75 to 3.75 – (On Regional TIP)

This project will reconstruct, widen and re-align the roadway, and remove a functionally obsolete bridge and re-align the road. We were award Federal Surface Transportation Program funding of \$480,075 to start design and right-of-way acquisition. We will continue to seek funding through CRAB and other viable funding sources.

(Pg 12)

# Francis Road Section 4, milepost 1.48 to 2.75

This project will reconstruct, widen and re-align the roadway, and widen the existing bridge to current standards. We will seek funding for this section of road through CRAB and other viable funding sources.

(Pg 13)

# Friday Creek Bridge (Old Hwy 99) – (On Regional TIP)

This project has received \$360,000 funding through the Federal Highways Bridge Program to replace/repair the bridge deck and make repairs to the bridge. The design phase will begin in late 2015 and we are anticipating construction to begin in 2018-2019. (Pg 14)

## **Green Road Rehabilitation**

This work will improve the shoulders, roadway and drainage between Cook Road and Kelleher Road by applying a cap over the existing concrete panels to improve the road surface.

(Pg 15)

# **Guemes Ferry Trail**

This project was vetted by the Guemes Ferry Trail Committee on Guemes Island. It will include the design and construction of a multi-use path from the Guemes Island Ferry Terminal to the Schoolhouse Park The trail will use Guemes Island Road right-of-way where available to construct the trail. There is currently no Skagit County funding budgeted for the trail at this time. However, the trail committee is collecting donations and is seeking grant funding for the design and construction cost of this trail.

(Pg 18)

# **Illabot Creek Alluvial Fan Restoration**

This project is a salmon habit project that will restore the historic channels of Illabot Creek by removing levees and constructing two new bridges on Rockport Cascade Road. This project was awarded Salmon Recovery Funding Board funding and Skagit County will be working with the Skagit River System Cooperative to administer the bridge construction portion of this project. Design was started in 2017 and construction is anticipated to begin in 2018.

(Pg 20)

# Josh Wilson Road Phase 1 – (On Regional TIP)

The County has received \$285,000 in grant funding from the Surface Transportation Program (Fed) for design in 2016 and 2017. In addition, we were awarded \$1,057,552 for construction that is programed for 2019. This project will stabilize and reconstruct the failing road base and will include improvements to the roadway. The project limits are from the intersection of Avon Allen Road to Jensen Lane. (Pg 21)

2018 - 2023 CFP and TIP PC Public Hearing

## Josh Wilson Road Phase 2

This project will stabilize and reconstruct the failing road base and will include bringing the roadway up to current design standards. The project limits are from SR 11 to Avon Allen Road.

(Pg 22)

## Josh Wilson Road Phase 3

This project will stabilize and reconstruct the failing road base and will include bringing the roadway up to current design standards. The project limits are from Jensen Lane to Emily Lane.

(Pg 23)

## Josh Wilson Road Phase 4

This project will stabilize and reconstruct the failing road base and will include bringing the roadway up to current design standards. The project limits are from Higgins Airport Way to Farm To Market Road.

(Pg 24)

### North Fork Skagit Bridge Replacement (#40037)

A Type, Size, and Location Study was completed in 2011. This bridge connects Fir Island to the west county and is an important route carrying freight and farming traffic. It is also a detour route for I-5 due to emergency closures and overweight and size loads. The bridge is not load restricted at this time, but is a fracture critical bridge and is functionally obsolete. The current estimated replacement cost for this bridge is \$25-Million. We will continue to perform maintenance and repairs on the bridge, while seeking replacement funding.

(Pg 26)

# North Fruitdale/Kalloch Road Arterial Improvements

This project will seek grant funding to widen and reconstruct Fruitdale Road and Kalloch Road in cooperation with the City of Sedro-Woolley and the business park development on the Northern State Property. (Pg 27)

**Peterson Road** 

This project will seek funding and partners to improve/widen Peterson Road to urban standards from the Bayview Ridge neighborhood to the Higgins Airport Way as the area develops and more services are needed. (Pg 28)

# **River Bend Road Improvements**

This project will repair and raise the northern section of River Bend Road along the levee. Staff will work with the local Dike District and seek grant funding to help fund this project.

(Pg 29)

# Samish River Bridge Repair (Old Highway 99 N.) – (On Regional TIP)

This was awarded grant funding of \$832,000 through the Federal Highways Bridge Program to replace/repair the bridge deck and make repairs to the bridge. It is anticipated the project will be constructed in 2018-2019, dependent of other projects and scheduling. (Pg 31)

2018 - 2023 CFP and TIP PC Public Hearing Page 95 of 137

### Sinclair Island Marine Access (# 40160)

This project is to determine viable options for the replacement of the dock facility; staff is currently seeking grant funding for this project. (Pg 33)

## South Shore Road (Guemes Island)

This project is to continue to explore ways to stabilize and route South Shore Road. (Pg 36)

## South Skagit Highway (Fish Habitat Improvements, Mill Creek Area)

This project originally studied the feasibility to realign South Skagit Highway to improve fish habitat and reduce bridge maintenance issues at Mill Creek. The study found the cost to be somewhat prohibitive and is now focusing on improving water flows on the existing alignment that may include bridge replacement and culvert improvements. The funding for the study was grant funded by the Salmon Recovery Fund Board (SRFB) and Seattle City Light. They are currently seeking additional funding for construction. (Pg 37)

### Thomas Creek Bridge (Old Hwy 99 N)

This project will seek funding to replace the Thomas Creek Bridge. This bridge is one of a few remaining timber structure bridges in the County. (Pg 38)

### **Upper Finney Creek Bridge (Strengthening)**

This project is seeking grant funding to strengthen the Upper Finney Creek Bridge on Finney Creek Road to increase the "Load Capacity" of the bridge that would allow it to accommodate loaded logging trucks or other mining activities that are currently restricted from using it. (Pg 39)

# SKAGIT RIVER FLOOD CONTROL

# Skagit River Bridge Modification & Interstate Highway Protection Project – (On Regional TIP)

Skagit County has initiated planning and preliminary engineering on flood risk reduction projects that complement levee improvements in the project area, including outreach, mapping, surveying, design, and engineering. The modification and improvement of the existing system of levees, drainage and transportation systems to reduce the flood risk to these areas, including I-5, SR 20, SR 536, Bennett Road, and others as determined in addition to the BNSF RR. It is anticipated that as design is completed for the projects that construction will begin in 2019. (Pg 34)

2018 - 2023 CFP and TIP PC Public Hearing Page 96 of 137

# **OTHER ROAD PROGRAM PROJECTS FOR 2018-2023**

### HMA (Hot Mix Asphalt) Overlay Project

This program reviews pavement rating data in conjunction with Operations Division input on a yearly basis to determine which asphalt roadways to resurface. The tentative overlay project for 2018 is to overlay a portion of Mclean Road, from Milepost 3.25 (Beaver Marsh Road) to Milepost 5.47 (Mount Vernon City Limits).

(Pg 19)

### **Emergent Projects**

These are emergency, minor construction, and safety projects. (Pg 8)  $\,$ 

### **Fish Passage Emergent Projects**

These projects are for emergent projects to improve fish passage  $\ . \ (Pg \ 10)$ 

### **Non-Motorized Emergent Projects**

These projects are for emergent non-motorized type project. (Pg 25)

# Safety Improvement Emergent Projects

These projects are for emergent safety projects. (Pg 30)

### **School Safety Emergent Projects**

These projects are for emergent school safety projects, school zones, school bus stops. (Pg 32)

### **Slope Stabilization Emergent Projects**

These projects are for emergent slope stabilization projects. (Pg 35)

# **GUEMES ISLAND FERRY PROJECTS**

# Guemes Ferry Parking Lot Improvements (Guemes Island)

This project will improve the Guemes Island Ferry Parking lot by grading and paving. Drainage improvements would most likely need to be addressed with the paving. (Pg 17)

# Guemes Ferry Boat Replacement or Overhaul/Modifications – (On Regional TIP)

To replace the current Guemes Island Ferry or to modify as needed to meet present and future needs of the ferry service.  $(Pg \ 40)$ 

# THESE PROJECTS WILL BE DELETED FROM THE 2018-2023 SIX-YEAR TRANSPORTATION IMPROVEMENT PROGRAM

The following projects or studies were determined to be complete, or scheduled for completion, or are no longer required in 2017

### Lafayette Road Improvements

This project is being constructed in conjunction with the development of the Raspberry Ridge Housing Project. Skagit County Public Works is administering the design and construction of the road improvements that include widening the road and adding curbs and gutters. This project is scheduled to go to construction in Fall of 2017.

### Lower Finney Creek Bridge

This project was awarded grant funding through the Federal Bridge Program to replace the deck and make minor repairs. This project was **completed** in August of 2017.

# **Cascade River Road**

This project will repair a slide on Cascade River Road and is scheduled to start construction in Fall of 2017.

### South Skagit Highway Milepost 4.0

The river and bank has stabilized and there have been no additional issues of river migration over the last 5 years.



Agency: Skagit Co.

County: Skagit

MPO/RTPO: SCOG

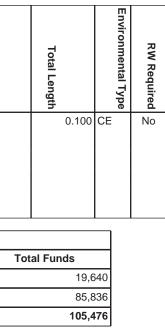
Y Inside

N Outside

Functional Class	y Numb	A. PIN/Project No. C. Project Title D. Road Name or Number E. Begin & End Termini F. Project Description	B. STIP ID G. Structure ID	Hearii	Adopted	Amendment	Resolution No.	Improvement Type	Utility Codes
07			WA-10727					21	
		ACTIVE WARNING SIGNS (Install Active Warning Signs)							
		53540 & 07000							
		Varies to Varies							
		Project would install Active Warning Signs for Icy Road Conditions on Alger Cain Lake Road and South Skagit Highway.							

Funding								,
Status	Phase	Phase Start Year (YYYY)	Federal Fund Code	Federal Funds	State Fund Code	State Funds	Local Funds	
Р	PE	2018	HSIP	17,676		0	1,964	
Р	CN	2019	HSIP	85,836		0	0	
			Totals	103,512		0	1,964	

xpenditure Schedule								
Phase	1st	2nd	3rd	4th	5th & 6th			
PE	19,640	0	0	0	0			
CN	0	85,836	0	0	0			
Totals	19,640	85,836	0	0	0			



Page 1



Agency: Skagit Co.

County: Skagit

MPO/RTPO: SCOG

Y Inside

nside

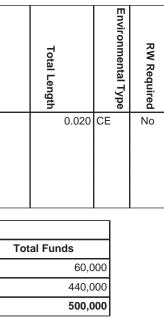
N Outside

Class	Priority Number	A. PIN/Project No. C. Project Title D. Road Name or Number E. Begin & End Termini F. Project Description	B. STIP ID G. Structure ID	Hearin	Adopted	Amendment	Resolution No.	Improvement Type	Utility Codes
07			WA-09548					14	С
		BAY VIEW-EDISON JOE LEARY SLOUGH BRIDGE (DECK OVERLAY)							
		Bay View Edision Road							
		5.80 to 5.82							
		Replace the Bridge Deck	8240900						

Funding	nding							
Status	Phase	Phase Start Year (YYYY)	Federal Fund Code	Federal Funds	State Fund Code	State Funds	Local Funds	
Р	PE	2018	FBP	50,000		0	10,000	
Р	CN	2019	FBP	350,000		0	90,000	
	-	•	Totals	400,000		0	100,000	

#### Expenditure Schedule

Phase	1st	2nd	3rd	4th	5th & 6th	
PE	60,000	0	0	0	0	
CN	0	440,000	0	0	0	
Totals	60,000	440,000	0	0	0	



Page 2



# Six Year Transportation Improvement Program From 2018 to 2023

Agency: Skagit Co.

County: Skagit

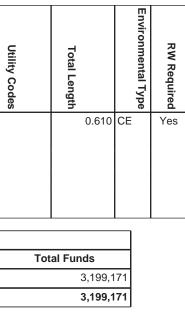
MPO/RTPO: SCOG

Y Inside	N Outs	side			
B. STIP	Heari	Adopted	Amendment	Resolution No.	
WA-0113	4				

Functional Class	D. Road Name or Number E. Begin & End Termini F. Project Description	G. Structure ID	Hearing	Adopted	nendment	olution No.	ement Type	Utility Codes
07	/ T290(001)	WA-01134					06	
	BOW HILL ROAD							
	21200							
	0.00 to 0.61							
	Reconstruct sloughing portion of Bow Hill Road from Old Hwy 99 and North Darrk Lane.							

. anang								
Status	Phase	Phase Start Year (YYYY)	Federal Fund Code	Federal Funds	State Fund Code	State Funds	Local Funds	
S	CN	2019		0	CRAB	2,253,745	945,426	
			Totals	0		2,253,745	945,426	

Expenditure Schedule	Expenditure Schedule								
Phase	1st	2nd	3rd	4th	5th & 6th				
CN	0	3,199,171	0	0	0				
Totals	0	3,199,171	0	0	0				



Page 3



44410

A. PIN/Project No. C. Project Title D. Road Name or Number

E. Begin & End Termini F. Project Description

BRADSHAW ROAD REHABILITATION

# Six Year Transportation Improvement Program From 2018 to 2023

**Resolution No.** 

Improvement Type

06

Utility Codes

Agency: Skagit Co.

County: Skagit

**Priority Num** 

Functional Class

09

MPO/RTPO: SCOG

Y Inside


	N Outside						
B. STIP ID G. Structure ID	Hearii	Adopted	Amendment				

	0.00 to 3.81 Rehab and Res	urface Concrete Roadway - Su	mmers Drive to McLean Roa	ad						
Funding	nding									
Status	Phase	Phase Start Year (YYYY)	Federal Fund Code	Federal Funds	State Fund Code	State Funds	Local Funds			
Р	PE	2019		0		0	150,000	J		
Р	CN	2020		0		0	1,500,000	J		
		-	Totals	0		0	1,650,000	ັ		

WA-04190

nditure Schedule	
------------------	--

Le construction in the second s							
Phase	1st	2nd	3rd	4th	5th & 6th		
PE	0	150,000	0	0	0		
CN	0	0	1,500,000	0	0		
Totals	0	150,000	1,500,000	0	0		



Page 4



Agency: Skagit Co.

County: Skagit

MPO/RTPO: SCOG

Y Inside

nside

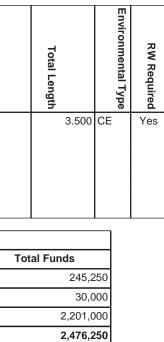
Functional	Priority Number	A. PIN/Project No. C. Project Title D. Road Name or Number E. Begin & End Termini F. Project Description	B. STIP ID G. Structure ID	Heari	Adopted	Amendment	Resolution No.	Improvement Type
00		/ 2029(049)	WA-06321	12/28/15	12/28/15		R20150405	28
		CENTENNIAL TRAIL (Big Rock to Clear Lake)						
		Centennial Trail						
		Big Rock to Clear Lake						
		Build a pedestrian/bicycle trail that will link into the Centennail Trail from Big Rock to Clear Lake.						

N Outside

Funding	ling									
Status	Phase	Phase Start Year (YYYY)	Federal Fund Code	Federal Funds	State Fund Code	State Funds	Local Funds			
S	PE	2023	STP(R)	215,250		0	30,000			
S	RW	2018		0		0	30,000			
Р	CN	2023		0	Ped/Bike Program	2,201,000	0			
	-	-	Totals	215.250		2.201.000	60.000			

Expenditure Schedule								
Phase	1st	2nd	3rd	4th	5th & 6th			
PE	0	0	0	0	245,250			
RW	30,000	0	0	0	0			
CN	0	0	0	0	2,201,000			
Totals	30,000	0	0	0	2,446,250			

Report Date: August 21, 2017



Utility Codes



Agency: Skagit Co.

County: Skagit

MPO/RTPO: SCOG

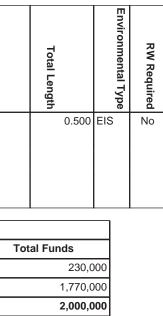
Y Inside

N Outside

Class	Functional	y Numb	A. PIN/Project No. C. Project Title D. Road Name or Number E. Begin & End Termini F. Project Description	B. STIP ID G. Structure ID	Hearii	Adopted	Amendment	Resolution No.	Improvement Type	Utility Codes
	08			WA-03595					44	
			CONCRETE SAUK VALLEY ROAD STABILIZATION							
			08000							
			13 to 13.5							
			Bank stabilization and culvert along the Sauk River							

Funding	Funding							
Status	Phase	Phase Start Year (YYYY)	Federal Fund Code	Federal Funds	State Fund Code	State Funds	Local Funds	
S	PE	2018		0		0	230,000	
Р	CN	2020		0	OTHER	1,570,000	200,000	
			Totals	0		1,570,000	430,000	

Exp	Expenditure Schedule							
Phase		1st	2nd	3rd	4th	5th & 6th		
	PE	230,000	0	0	0	0		
	CN	0	0	1,760,000	0	0		
	Totals	230,000	0	1,760,000	0	0		



Page 6



Agency: Skagit Co.

County: Skagit

MPO/RTPO: SCOG

Y Inside

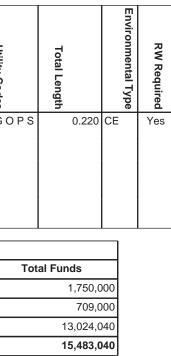
N Outside

Functional Class	Priority Number	A. PIN/Project No. C. Project Title D. Road Name or Number E. Begin & End Termini F. Project Description	B. STIP ID G. Structure ID	Hearii	Adopted	Amendment	Resolution No.	Improvement Type	Utility Codes
07			WA-01137					03	C G O T W
		COOK ROAD							
		63000							
		1.75 to 1.97							
		Improve Cook Road from Interstate 5 through Old Hwy 99 N intersection to Green Road in partnership with WSDOT.							

#### Funding

ranang								
Status	Phase	Phase Start Year (YYYY)	Federal Fund Code	Federal Funds	State Fund Code	State Funds	Local Funds	
Р	PE	2019	STP(R)	1,000,000	OTHER	500,000	250,000	
Р	RW	2020	STP(R)	384,000	OTHER	240,000	85,000	
Р	CN	2022	DEMO	7,074,040	OTHER	4,400,000	1,550,000	
			Totals	8,458,040		5,140,000	1,885,000	

Expenditure Schedule								
Phase	1st	2nd	3rd	4th	5th & 6th			
PE	0	1,750,000	0	0	0			
RW	0	0	709,000	0	0			
CN	0	0	0	0	13,024,040			
Totals	0	1,750,000	709,000	0	13,024,040			



Page 7



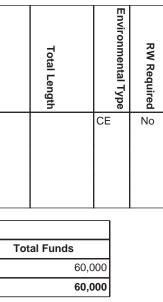
Agency: Skagit Co.

County: Skagit

MPO/RTPO: SCOG		DG Y Inside	Y Inside N Outside							
Functional	Priority Number	A. PIN/Project No. C. Project Title D. Road Name or Number E. Begin & End Termini F. Project Description	B. STIP ID G. Structure ID	Hearii	Adopted	Amendment	Resolution No.	Improvement Type	Utility Codes	
00			WA-01144					21		$\top$
		EMERGENT PROJECTS								
		Various Locations								
		to								
		Safety Improvements, Minor Construction, Emergency Projects, etc.								

Funding							-	_
Status	Phase	Phase Start Year (YYYY)	Federal Fund Code	Federal Funds	State Fund Code	State Funds	Local Funds	
S	PE	2018		0		0	60,000	
Totals				0		0	60,000	

Expenditure Schedule								
Phase	1st	2nd	3rd	4th	5th & 6th			
PE	10,000	10,000	10,000	10,000	20,000			
Totals	10,000	10,000	10,000	10,000	20,000			





Agency: Skagit Co.

County: Skagit

MPO/RTPO: SCOG

Y Inside

N Outside	
-----------	--


Functional Class	y Numb	A. PIN/Project No. C. Project Title D. Road Name or Number E. Begin & End Termini F. Project Description	B. STIP ID G. Structure ID	Hearii	Adopted	Amendment	Resolution No.	Improvement Type	Utility Codes
07			WA-10728					01	
		FARM TO MARKET / JOSH WILSON INTERSECTION IMPROVEMENTS							
		31010 & 33000							
		Varies to Varies							
		Improve intersection safety by installing a roundabout.							

Funding								
Status	Phase	Phase Start Year (YYYY)	Federal Fund Code	Federal Funds	State Fund Code	State Funds	Local Funds	
Р	PE	2018	HSIP	210,776		0	23,420	
Р	RW	2018	HSIP	27,000		0	3,000	
Р	CN	2019	HSIP	1,927,971		0	0	
			Totals	2,165,747		0	26,420	

Expenditure Schedule	è
----------------------	---

Phase	1st	2nd	3rd	4th	5th & 6th			
PE	234,196	0	0	0	0			
RW	30,000	0	0	0	0			
CN	0	1,927,971	0	0	0			
Totals	264,196	1,927,971	0	0	0			

Report Date: August 21, 2017



2,192,167

Page 9



A. PIN/Project No. C. Project Title D. Road Name or Number

E. Begin & End Termini F. Project Description

Various Locations

to

FISH PASSAGE EMERGENT PROJECTS

# Six Year Transportation Improvement Program From 2018 to 2023

**Resolution No.** 

Improvement Type

44

Agency: Skagit Co.

County: Skagit

Priority Numb

Functional Class

00

MPO/RTPO: SCOG


Y Inside

	N Outs	ide		
B. STIP ID G. Structure ID	Hearii	Adopted	Amendment	

	Water conveyar	nce and fish passage.						
Funding								
Status	Phase	Phase Start Year (YYYY)	Federal Fund Code	Federal Funds	State Fund Code	State Funds	Local Funds	Τ
S	PE	2018		0		0	30,00	0
			Totals	0		0	30,00	0

WA-01168

Expenditure Schedule								
Phase	1st	2nd	3rd	4th	5th & 6th			
PE	5,000	5,000	5,000	5,000	10,000			
Totals	5,000	5,000	5,000	5,000	10,000			



Page 10



Agency: Skagit Co.

County: Skagit

MPO/RTPO: SCOG

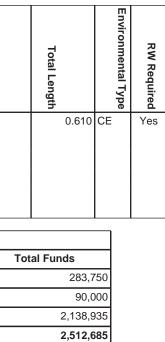
Y Inside

	N Outside						
B. STIP ID	Hearin	Adopte	Amendmen				

	Functional Class	y Numt	A. PIN/Project No. C. Project Title D. Road Name or Number E. Begin & End Termini F. Project Description	B. STIP ID G. Structure ID	Hearii	Adopted	Amendment	Resolution No.	Improvement Type	Utility Codes
ĺ	08			WA-01171					03	
			FRANCIS ROAD Section 1							
			79000							
			5.050 to 5.660							
			Rehiblitate and widen Francis Road to current standards to improve safety and stabalize the road base.							

Funding	unding									
Status	Phase	Phase Start Year (YYYY)	Federal Fund Code	Federal Funds	State Fund Code	State Funds	Local Funds			
S	PE	2018	STP(R)	250,000		0	33,750			
S	RW	2018		0	CRAB	50,000	40,000			
Р	CN	2019		0	CRAB	756,700	1,382,235			
			Totals	250,000		806,700	1,455,985			

Expenditure Schedule									
Phase	1st	2nd	3rd	4th	5th & 6th				
PE	250,000	0	0	0	0				
RW	40,000	0	0	0	0				
CN	1,060,000	1,162,685	0	0	0				
Totals	1,350,000	1,162,685	0	0	0				



Page 11



# Six Year Transportation Improvement Program From 2018 to 2023

Agency: Skagit Co.

County: Skagit

MPO/RTPO: SCOG

Y Inside

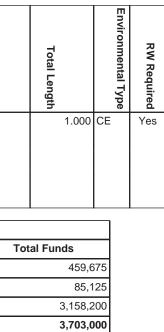
	N Outs	ide		
B. STIP ID	Hearin	Adopte	Amendme	

	Functional Class	y Numb	A. PIN/Project No. C. Project Title D. Road Name or Number E. Begin & End Termini F. Project Description	B. STIP ID G. Structure ID	Hearii	Adopted	Amendment	Resolution No.	Improvement Type	Utility Codes
Γ	08			WA-01192					03	
			FRANCIS ROAD Section 3							
			79000							
			2.75 to 3.75							
			Reconstruct this section of Francis Road. Includes bridge replacement.	40004						

Funding											
Funding											
Status	Phase	Phase Start Year (YYYY)	Federal Fund Code	Federal Funds	State Fund Code	State Funds	Local Funds				
S	PE	2020	STP(R)	405,000		0	54,675				
S	RW	2021	STP(R)	75,000		0	10,125				
Р	CN	2021	HSIP	3,158,200		0	0				
			Totals	3,638,200		0	64,800				

#### Expenditure Schedule

Phase 1st		2nd 3rd		4th	5th & 6th						
PE	0	0	459,675	0	0						
RW	0	0	85,125	0	0						
CN	0	0	0	3,152,525	0						
Totals	0	0	544,800	3,152,525	0						



Page 12



Agency: Skagit Co.

County: Skagit

MPO/RTPO: SCOG

Y Inside

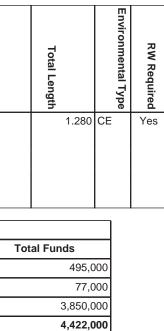
N Outside

Functional Class	y Numb	A. PIN/Project No. C. Project Title D. Road Name or Number E. Begin & End Termini F. Project Description	B. STIP ID G. Structure ID	Hearii	Adopted	Amendment	Resolution No.	Improvement Type	Utility Codes
08			WA-01193					03	
		FRANCIS ROAD Section 4							
		79000							
		1.48 to 2.75							
		Reconstruct this section of Francis Road. Includes bridge widening.	40003						

Funding	unding										
Status	Phase	Phase Start Year (YYYY)	Federal Fund Code	Federal Funds	State Fund Code	State Funds	Local Funds				
Р	PE	2021		0	OTHER	450,000	45,000				
Р	RW	2022		0	OTHER	70,000	7,000				
Р	CN	2023		0	OTHER	3,500,000	350,000				
			Totals	0		4,020,000	402,000				

Expenditure Scheo	dule
-------------------	------

Experialture concudie										
Phase 1st		2nd 3rd		4th	5th & 6th					
PE	0	0	0	495,000	0					
RW	0	0	0	0	77,000					
CN	0	0	0	0	3,850,000					
Totals	0	0	0	495,000	3,927,000					



Page 13



Agency: Skagit Co.

County: Skagit

MPO/RTPO: SCOG

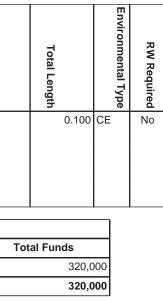
Y Inside

Functional	Priority Number	A. PIN/Project No. C. Project Title D. Road Name or Number E. Begin & End Termini F. Project Description	B. STIP ID G. Structure ID	Hearii	Adopted	Amendment	Resolution No.	Improvement Type	Utility Codes
07		/ M291(008)	WA-07235					14	
		FRIDAY CREEK BRIDGE REPAIR (OLD HWY 99)							
		6 to 6.1							
		Replace the the bridge deck and make repairs to the bridge.	08425500						

N Outside

Funding									
	Status	Phase	Phase Start Year (YYYY)	Federal Fund Code	Federal Funds	State Fund Code	State Funds	Local Funds	
	S	CN	2018	STP(BR)	320,000		0	0	
				Totals	320,000		0	0	

Experialture Schedule	Abenditure Ociedule									
Phase	1st	2nd	3rd	4th	5th & 6th					
CN	320,000	0	0	0	0					
Totals	320,000	0	0	0	0					



Page 14



A. PIN/Project No. C. Project Title D. Road Name or Number

E. Begin & End Termini F. Project Description

GREEN ROAD REHABILITATION

# Six Year Transportation Improvement Program From 2018 to 2023

**Resolution No.** 

Improvement Type

06

Utility Codes

Agency: Skagit Co.

County: Skagit

Priority Num

Functional Class

09

MPO/RTPO: SCOG

Y Inside

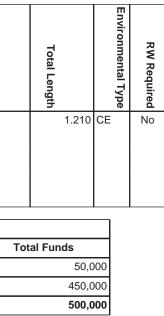
N Outside								
B. STIP ID G. Structure ID	Hearing	Adopted	Amendment					

		61410 0.000 to 1.215									
l		Renab and Res	surface Concrete Roadway - Ke	liener Road to Cook Road							
ſ	Funding										
	Status	Phase	Phase Start Year (YYYY)	Federal Fund Code	Federal Funds	State Fund Coo	le s	State Funds	Local Funds	S	
[	Р	PE	2019		0			0		50,000	
[	Р	CN	2020		0			0	4	450,000	
[				Totals	0			0	5	500,000	

WA-04192

Expe	nditure	Schedule
------	---------	----------

Phase	1st	2nd	3rd	4th	5th & 6th
PE	50,000	0	0	0	0
CN	0	450,000	0	0	0
Totals	50,000	450,000	0	0	0



Page 15



A. PIN/Project No. C. Project Title D. Road Name or Number

E. Begin & End Termini F. Project Description

07000 & 21200 Varies to Varies

GUARDRAIL (Installation / Upgrade Various Locations)

#### Six Year Transportation Improvement Program From 2018 to 2023

**Resolution No.** 

Improvement Type

21

Utility Codes

Agency: Skagit Co.

County: Skagit

Priority Num

MPO/RTPO: SCOG

Functional Class

07

Y Inside

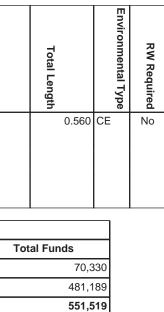
	N Outs	ide	
B. STIP ID G. Structure ID	Heari	Adopted	Amendment

	Install and/or up	ograde guardrail on Bow Hill Ro						
Funding								
Status	Phase	Phase Start Year (YYYY)	Federal Fund Code	Federal Funds	State Fund Code	State Funds	Local Funds	
Р	PE	2018	HSIP	63,297		0	7,033	3
Р	CN	2019	HSIP	481,189		0	(	J
		-	Totals	544,486		0	7,033	3

WA-10726

ture Schedule	Expenditure
---------------	-------------

L. contractions							
Phase	1st	2nd	3rd	4th	5th & 6th		
PE	70,330	0	0	0	0		
CN	0	481,189	0	0	0		
Totals	70,330	481,189	0	0	0		



Page 16



Agency: Skagit Co.

County: Skagit

MPO/RTPO: SCOG

Y Inside

nside

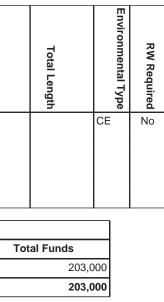
Functional	Priority Number	A. PIN/Project No. C. Project Title D. Road Name or Number E. Begin & End Termini F. Project Description	B. STIP ID G. Structure ID	Hearii	Adopted	Amendment	Resolution No.	Improvement Type	Utility Codes
00			WA-08578					44	
		GUEMES FERRY PARKING LOT IMPROVEMENTS (Guemes Island)							
		to							
		Grade and pave the Guemes Island Ferry Parking Lot.							

N Outside

Funding					-		-	
Status	Phase	Phase Start Year (YYYY)	Federal Fund Code	Federal Funds	State Fund Code	State Funds	Local Funds	
S	CN	2018		0		0	203,000	
			Totals	0		0	203,000	

Expenditure	Schedule

Phase	1st	2nd	3rd	4th	5th & 6th						
CN	203,000	0	0	0	0						
Totals	203,000	0	0	0	0						



Page 17



Agency: Skagit Co.

County: Skagit

MPO/RTPO: SCOG

Y Inside

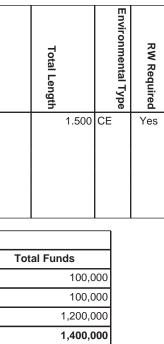
N Outside

Class	Priority Number	A. PIN/Project No. C. Project Title D. Road Name or Number E. Begin & End Termini F. Project Description	B. STIP ID G. Structure ID	Hearii	Adopted	Amendment	Resolution No.	Improvement Type	Utility Codes
0			WA-09551					28	
		GUEMES FERRY TRAIL							
		0.00 to 1.50							
		Design and construct a multi-use trail from the Guemes Island Ferry Landing to the School House Park.							

Funding	ıding										
Status	Phase	Phase Start Year (YYYY)	Federal Fund Code	Federal Funds	State Fund Code	State Funds	Local Funds				
Р	PE	2019		0	Ped/Bike Program	100,000	0				
Р	RW	2020	TAP(R)	100,000		0	0				
Р	CN	2021		0	Ped/Bike Program	1,200,000	0				
	-		Totals	100,000		1,300,000	0				

Expenditure Schedule										
Phase	1st	2nd	3rd	4th	5th & 6th					
PE	100,000	0	0	0	0					
RW	0	100,000	0	0	0					
CN	0	0	1,200,000	0	0					
Totals	100,000	100,000	1,200,000	0	0					

Report Date: August 21, 2017





Agency: Skagit Co.

County: Skagit

MPO/RTPO: SCOG


Y Inside

N Outs	side	

Functional Class	y Numb	A. PIN/Project No. C. Project Title D. Road Name or Number E. Begin & End Termini F. Project Description	B. STIP ID G. Structure ID	Heari	Adopted	Amendment	Resolution No.	Improvement Type	Utility Codes
07			WA-07268					05	
		HMA OVERLAY PROJECT (2018)							
		McLean Road (#44000)							
		3.25 to 5.47							
		Hot Mix Asphalt (HMA) Overlay on various county roads TBD.							

Funding									
Status         Phase         Phase Start Year (YYYY)         Federal Fund Code		Federal Funds State Fund Code		State Funds	Local Funds				
S	PE	2018		0		0	60,000		
S	CN	2018		0		0	523,465		
Totals				0		0	583,465		

				-	
Phase	1st	2nd	3rd	4th	5th & 6th
PE	60,000	0	0	0	0
CN	523,465	0	0	0	0
Totals	583,465	0	0	0	0



Page 19



Agency: Skagit Co.

County: Skagit

MPO/RTPO: SCOG

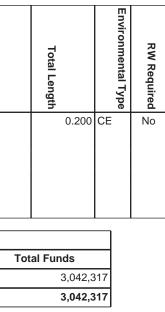
Y Inside

N Outside

Functional Class	y Numt	A. PIN/Project No. C. Project Title D. Road Name or Number E. Begin & End Termini F. Project Description	B. STIP ID G. Structure ID	Hearin	Adopted	Amendment	Resolution No.	Improvement Type	Utility Codes
08			WA-08549					08	
		ILLABOT CREEK ALLUVIAL FAN RESTORATION							
		08700							
		5.75 to 5.95							
		This project will construct two(2) new bridges on the Rockport Cascade Road to improve fish habitat on Illabot Creek.							

Funding										
Status	Phase	Phase Start Year (YYYY)	Federal Fund Code	Federal Funds	State Fund Code	State Funds	Local Funds	-		
S	CN	2018		0	OTHER	3,042,317	0			
Totals				0		3,042,317	0			

Expenditure Schedule									
Phase	1st	2nd	3rd	4th	5th & 6th				
CN	3,042,317	0	0	0	0				
Totals	3,042,317	0	0	0	0				



Page 20



Agency: Skagit Co.

County: Skagit

MPO/RTPO: SCOG

Y Inside


N Outside

Class	Priority Number	A. PIN/Project No. C. Project Title D. Road Name or Number E. Begin & End Termini F. Project Description	B. STIP ID G. Structure ID	Hearii	Adopted	Amendment	Resolution No.	Improvement Type	Utility Codes
06		/ 7318(001)	WA-06522					03	
		JOSH WILSON ROAD Phase 1							
		33000							
		1.80 to 2.90							
		Reconstruct and Stablize Josh Wilson Road to current road standards							

Funding								
Status	Phase	Phase Start Year (YYYY)	Federal Fund Code	Federal Funds	State Fund Code	State Funds	Local Funds	
S	RW	2018		0		0	60,000	
S	CN	2019	STP(R)	1,057,552		0	1,168,648	
		-	Totals	1,057,552		0	1,228,648	

#### Expenditure Schedule

Phase	1st	1st 2nd 3		4th	5th & 6th
RW	60,000	0	0	0	0
CN	0	1,820,520	0	0	0
Totals	60,000	1,820,520	0	0	0



Page 21



Agency: Skagit Co.

County: Skagit

MPO/RTPO: SCOG

Y Inside

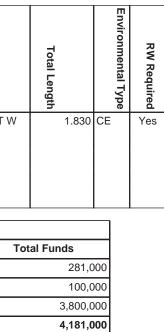
N Outside

Functional Class	y Numt	A. PIN/Project No. B. S C. Project Title D. Road Name or Number E. Begin & End Termini F. Project Description G. Structu		Heari	Adopted	Amendment	Resolution No.	Improvement Type	Utility Codes	
06		WA-(	7317					04	GPTW	Γ
		JOSH WILSON ROAD Phase 2								
		33000								
		0.00 to 1.83								
		Reconstruction and Stablize to current road standards.								

Funding	iunding										
Status	Phase	Phase Start Year (YYYY)	Federal Fund Code	Federal Funds	State Fund Code	State Funds	Local Funds				
Р	PE	2020		0	CRAB	252,900	28,100				
Р	RW	2021		0	CRAB	90,000	10,000				
Р	CN	2022		0	CRAB	3,420,000	380,000				
			Totals	0		3,762,900	418,100				

Expenditure Schedule	xpenditure Schedule						
Phase	1st	2nd	3rd	4th	5th & 6th		
PE	0	0	281,000	0	0		
RW	0	0	0	100,000	0		
CN	0	0	0	0	3,786,210		
Totals	0	0	281,000	100,000	3,786,210		

Report Date: August 21, 2017





Agency: Skagit Co.

County: Skagit

MPO/RTPO: SCOG

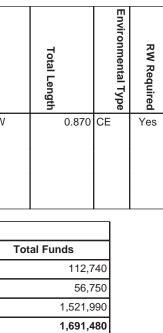
Y Inside

N Outside

Functional Class	y Numt	A. PIN/Project No. C. Project Title D. Road Name or Number E. Begin & End Termini F. Project Description	B. STIP ID G. Structure ID	Hearii	Adopted	Amendment	Resolution No.	Improvement Type	Utility Codes
06			WA-07318					04	PTW
		JOSH WILSON ROAD Phase 3							
		33000							
		2.88 to 3.75							
		Reconstruct and widen to current road standards							

Funding	iunding										
Status	Phase	Phase Start Year (YYYY)	Federal Fund Code	Federal Funds	State Fund Code	State Funds	Local Funds				
Р	PE	2022	STP(R)	97,740		0	15,000				
Р	RW	2022	STP(R)	50,000		0	6,750				
Р	CN	2023		0	CRAB	1,369,791	152,199				
			Totals	147,740		1,369,791	173,949	í – – – – – – – – – – – – – – – – – – –			

Expenditure Schedule	Expenditure Schedule					
Phase	1st	2nd	3rd	4th	5th & 6th	
PE	0	0	0	0	112,740	
RW	0	0	0	0	56,750	
CN	0	0	0	0	1,521,990	
Totals	0	0	0	0	1,691,480	



Page 23



Agency: Skagit Co.

County: Skagit

MPO/RTPO: SCOG

Y Inside

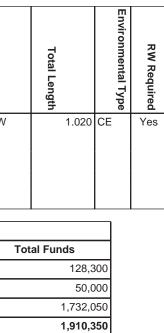
N Outside

Functional Class	y Numb	A. PIN/Project No. C. Project Title D. Road Name or Number E. Begin & End Termini F. Project Description	B. STIP ID G. Structure ID	Hearii	Adopted	Amendment	Resolution No.	Improvement Type	Utility Codes
06			WA-07319					04	ΡTW
		JOSH WILSON ROAD Phase 4							
		33000							
		3.85 to 4.87							
		Reconstruct and widen to current road standards.							

Funding	Funding										
Status	Phase	Phase Start Year (YYYY)	Federal Fund Code	Federal Funds	State Fund Code	State Funds	Local Funds				
Р	PE	2023		0	CRAB	115,470	12,830				
Р	RW	2023		0	CRAB	45,000	5,000				
Р	CN	2023		0	CRAB	1,558,800	173,250				
			Totals	0		1,719,270	191,080				

Expenditure Schedule	xpenditure Schedule					
Phase	1st	2nd	3rd	4th	5th & 6th	
PE	0	0	0	128,300	0	
RW	0	0	0	0	50,000	
CN	0	0	0	0	1,732,050	
Totals	0	0	0	128,300	1,782,050	

Report Date: August 21, 2017





Re

Impro

Agency: Skagit Co.

County: Skagit

Prio

MPO/RTPO: SCOG

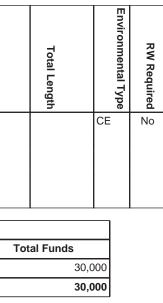
Y Inside

	N Outs	ide	
8. STIP ID			Αn

Functional Class	y Numt	A. PIN/Project No. C. Project Title D. Road Name or Number E. Begin & End Termini F. Project Description	B. STIP ID G. Structure ID	Heari	Adopted	Amendment	esolution No.	vement Type	Utility Codes
00			WA-01219					28	
		NON-MOTORIZED EMERGENT PROJECTS							
		to							
		Emergent Non-Motorized Project(s)							

Funding						-		
Status	Phase	Phase Start Year (YYYY)	Federal Fund Code	Federal Funds	State Fund Code	State Funds	Local Funds	
S	PE	2018		0		0	30,000	
			Totals	0		0	30,000	

Expenditure Schedule									
Phase	1st	2nd	3rd	4th	5th & 6th				
PE	5,000	5,000	5,000	5,000	10,000				
Totals	5,000	5,000	5,000	5,000	10,000				



Page 25



Agency: Skagit Co.

County: Skagit

MPO/RTPO: SCOG

Y Inside

N Outside

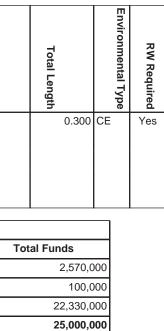
Functional Class	A. PIN/Project No. C. Project Title D. Road Name or Number E. Begin & End Termini F. Project Description	B. STIP ID G. Structure ID	Hearii	Adopted	Amendment	Resolution No.	Improvement Type	Utility Codes
07		WA-01221					08	
	NORTH FORK BRIDGE REPLACEMENT							
	44010							
	6.10 to 6.40							
	Replace the North Fork Bridge over the Skagit River on Best Road	40037						

Funding								
Status	Phase	Phase Start Year (YYYY)	Federal Fund Code	Federal Funds	State Fund Code	State Funds	Local Funds	
Р	PE	2022	BR	2,470,000		0	100,000	
Р	RW	2022		0		0	100,000	
P	CN	2023	BR	17,480,000		0	4,850,000	
			Totals	19,950,000		0	5,050,000	1

#### Expenditure Schedule

Phase	Phase 1st		2nd 3rd		5th & 6th
PE	0	0	0	0	2,570,000
RW	0	0	0	0	100,000
CN	0	0	0	0	22,330,000
Totals	0	0	0	0	25,000,000

Report Date: August 21, 2017





Agency: Skagit Co.

County: Skagit

MPO/RTPO: SCOG

Y Inside

N Outside

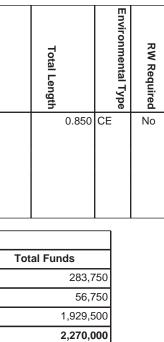
Functional Class	A. PIN/Project No. C. Project Title D. Road Name or Number E. Begin & End Termini F. Project Description	B. STIP ID G. Structure ID	Hearii	Adopted	Amendment	Resolution No.	Improvement Type	Utility Codes
09		WA-08545					03	
	NORTH FRUITDALE/KALLOCH ROAD ARTERIAL IMPROVEMENTS							
	91050							
	2.65 to 3.5							
	Reconstruct and make road and safety improvements on Fruitdale Road to use as a second route/access to Northern State Business Park.							

Funding								
Status	Phase	Phase Start Year (YYYY)	Federal Fund Code	Federal Funds	State Fund Code	State Funds	Local Funds	
Р	PE	2019	Discretionary - STP	250,000		0	33,750	
Р	RW	2019	Discretionary - STP	50,000		0	6,750	
Р	CN	2020	Discretionary - STP	1,700,000		0	229,500	
			Totals	2.000.000		0	270.000	

Expenditure	Schedule
-------------	----------

Phase	Phase 1st		3rd	4th	5th & 6th
PE	0	283,750	0	0	0
RW	0	56,750	0	0	0
CN	0	0	1,929,500	0	0
Totals	0	340,500	1,929,500	0	0

Report Date: August 21, 2017





Agency: Skagit Co.

County: Skagit

MPO/RTPO: SCOG

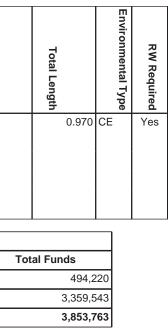
Y Inside

NC	Dutside	

Functional Class	Priority Number	A. PIN/Project No. C. Project Title D. Road Name or Number E. Begin & End Termini F. Project Description	B. STIP ID G. Structure ID	Hearii	Adopted	Amendment	Resolution No.	Improvement Type	Utility Codes
16			WA-07256					03	
		PETERSON ROAD							
		32400							
		0.00 to 0.972							
		Widen Peterson from Bayview Developement to Port/Higgins Airport Way to urban standards and provide non-motorized facilities.							

Funding								
Status	Phase	Phase Start Year (YYYY)	Federal Fund Code	Federal Funds	State Fund Code	State Funds	Local Funds	
Р	PE	2019		0	TIB	420,087	74,133	
Р	CN	2020		0	TIB	2,855,612	503,931	
			Totals	0		3,275,699	578,064	

Expenditure Schedule							
Phase	1st	2nd	3rd	4th	5th & 6th		
PE	0	494,220	0	0	0		
CN	0	0	3,359,543	0	0		
Totals	0	494,220	3,359,543	0	0		



Page 28



A. PIN/Project No. C. Project Title D. Road Name or Number

E. Begin & End Termini F. Project Description

#### Six Year Transportation Improvement Program From 2018 to 2023

**Resolution No.** 

Improvement Type

06

Utility Codes

Agency: Skagit Co.

County: Skagit

Priority Numbe

Functional Class

09

MPO/RTPO: SCOG

Y Inside

N Outside							
B. STIP ID G. Structure ID	Hearing	Adopted	Amendment				

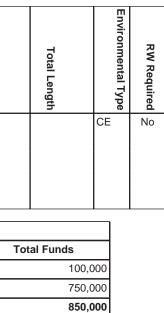
WA-06300

	RIVER BEND ROAD IMPROVEMENTS								
	to								
	Repair and raise the northern section of River Bend Road along the Levy.								
Fundi	ng								
St	tatus	Phase	Phase Start Year (YYYY)	Federal Fund Code	Federal Funds	State Fund Code	State Funds	Local Funds	
	Р	PE	2018	DEMO	100,000		0		0
	Р	CN	2019	DEMO	750,000		0		0
				Totals	850,000		0		0

#### Expenditure Schedule

Phase	1st	2nd	3rd	4th	5th & 6th
PE	100,000	0	0	0	0
CN	0	750,000	0	0	0
Totals	100,000	750,000	0	0	0

Report Date: August 21, 2017





Agency: Skagit Co.

County: Skagit

MPO/RTPO: SCOG

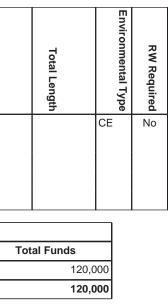
Y Inside

N Outside									

Class	Priority Number	A. PIN/Project No. C. Project Title D. Road Name or Number E. Begin & End Termini F. Project Description	B. STIP ID G. Structure ID	Hearii	Adopted	Amendment	Resolution No.	Improvement Type	Utility Codes
00			WA-01235					21	
		SAFETY IMPROVEMENT EMERGENT PROJECTS							
		Various Locations							
		to							
		Emergent Safety Projects - PE							

Funding								
Status	Phase	Phase Start Year (YYYY)	Federal Fund Code	Federal Funds	State Fund Code	State Funds	Local Funds	
S	PE	2018		0		0	120,000	
Totals				0		0	120,000	

Expenditure Schedule					
Phase	1st	2nd	3rd	4th	5th & 6th
PE	20,000	20,000	20,000	20,000	40,000
Totals	20,000	20,000	20,000	20,000	40,000



Page 30



Agency: Skagit Co.

County: Skagit

MPO/RTPO: SCOG

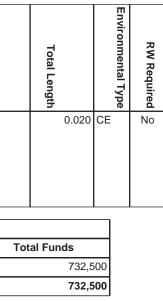
Y Inside

N Outside									

Functional Class	y Numb	A. PIN/Project No. C. Project Title D. Road Name or Number E. Begin & End Termini F. Project Description	B. STIP ID G. Structure ID	Hearii	Adopted	Amendment	Resolution No.	Improvement Type	Utility Codes
07		/ M291(007)	WA-01224					06	
		SAMISH RIVER BRIDGE REPAIR (OLD HWY 99 N)							
		50510							
		4.39 to 4.41							
		Conduct bridge repairs and overlay bridge deck.							

Funding								
Status	Phase	Phase Start Year (YYYY)	Federal Fund Code	Federal Funds	State Fund Code	State Funds	Local Funds	
S	CN	2018	STP(BR)	732,500		0	0	
			Totals	732,500		0	0	

Expenditure Schedule								
Phase	1st	2nd	3rd	4th	5th & 6th			
CN	732,500	0	0	0	0			
Totals	732,500	0	0	0	0			



Page 31



School Zone, School Bus, Pedestrian Safety projects etc.

to

#### Six Year Transportation Improvement Program From 2018 to 2023

Improvement Type

21

Agency: Skagit Co.

County: Skagit

Priority Numbe

Functional Class

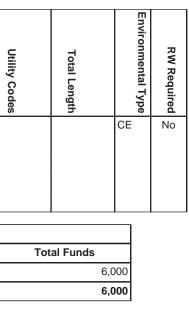
00

MPO/RTPO: SCOG

co	G	Y Inside		N Outs	ide			
	A. PIN/Project No. C. Project Title D. Road Name or Number E. Begin & End Termini F. Project Description	G. S	B. STIP ID	Heari	Adopted	Amendment	Resolution No.	
			WA-01237					Γ
	SCHOOL SAFETY EMERGENT PROJECTS							
	Various Locations							

[									
Funding	unding								
Status	Phase	Phase Start Year (YYYY)	Federal Fund Code	Federal Funds	State Fund Code	State Funds	Local Funds		
S	PE	2018		0		0	6,000		
			Totals	0		0	6,000		

Expenditure Schedule	xpenditure Schedule							
Phase	1st	2nd	3rd	4th	5th & 6th			
PE	1,000	1,000	1,000	1,000	2,000			
Totals	1,000	1,000	1,000	1,000	2,000			





Agency: Skagit Co.

County: Skagit

MPO/RTPO: SCOG

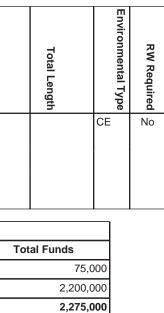
Y Inside

N Outside

	Functional Class	y Numt	A. PIN/Project No. C. Project Title D. Road Name or Number E. Begin & End Termini F. Project Description	B. STIP ID G. Structure ID	Hearii	Adopted	Amendment	Resolution No.	Improvement Type	Utility Codes
Γ	00			WA-01246					44	
			SINCLAIR ISLAND MARINE ACCESS							
			to							
			Determine Replacement of Dock Facility							

Funding	unding								
Status	Phase	Phase Start Year (YYYY)	Federal Fund Code	Federal Funds	State Fund Code	State Funds	Local Funds		
S	PE	2018		0		0	75,000		
Р	CN	2019		0	OTHER	2,000,000	200,000		
			Totals	0		2,000,000	275,000		

Expenditure Schedule							
Phase	1st	2nd	3rd	4th	5th & 6th		
PE	75,000	0	0	0	0		
CN	0	2,200,000	0	0	0		
Totals	75,000	2,200,000	0	0	0		



Page 33



Agency: Skagit Co.

County: Skagit

MPO/RTPO: SCOG

Y Inside

le

N Outside
-----------

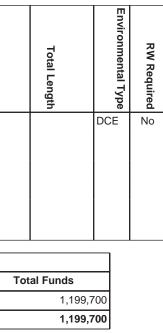
Functional Class	y Numb	A. PIN/Project No. C. Project Title D. Road Name or Number E. Begin & End Termini F. Project Description	B. STIP ID G. Structure ID	Hearii	Adopted	Amendment	Resolution No.	Improvement Type	Utility Codes
11		/ 2029(040)	WA-01247					03	
	1	SKAGIT RIVER BRIDGE MODIFICATION & I-5 INTERSTATE PROTECTION PROJECT							
		na to na							
		Skagit County staff have initiated planning and preliminary engineering on flood risk reduction projects that complement levee improvements in the project area, including outreach, mapping, surveying, design, and engineering.							

#### Funding

	Status	Phase	Phase Start Year (YYYY)	Federal Fund Code	Federal Funds	State Fund Code	State Funds	Local Funds	
	S	CN	2019	DEMO	1,199,700		0	0	
				Totals	1,199,700		0	0	

Expenditure Schedule

Experialitate Schedule					
Phase	1st	2nd	3rd	4th	5th & 6th
CN	0	699,700	500,000	0	0
Totals	0	699,700	500,000	0	0



Page 34



A. PIN/Project No. C. Project Title D. Road Name or Number

E. Begin & End Termini F. Project Description

Various Locations

SLOPE STABILIZATION - EMERGENT PROJECTS

#### Six Year Transportation Improvement Program From 2018 to 2023

**Resolution No.** 

Improvement Type

44

Utility Codes

Agency: Skagit Co.

County: Skagit

Priority Num

Functional Class

00

MPO/RTPO: SCOG

Y Inside

N Outside									
B. STIP ID	Hearin	Adop	Amendm						
Structure ID	'n	te	ē						

Hearing

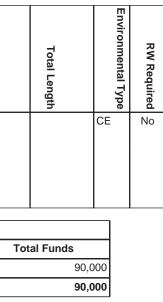
G. Structure ID

WA-01248

Adopted

		various to various							
		Various slope lo	ocations						
1	F								
	Funding								
	Status	Phase	Phase Start Year (YYYY)	Federal Fund Code	Federal Funds	State Fund Code	State Funds	Local Funds	٦
	S	PE	2018		0		0	90,000	)
				Totals	0		0	90,000	)

Expenditure Schedule									
Phase	1st	2nd	3rd	4th	5th & 6th				
PE	15,000	15,000	15,000	15,000	30,000				
Totals	15,000	15,000	15,000	15,000	30,000				



Page 35



Agency: Skagit Co.

County: Skagit

MPO/RTPO: SCOG

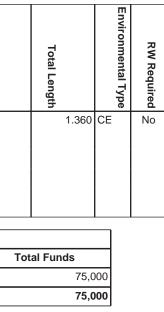
Y Inside

N Outside

Functional Class	A. PIN/Project No. C. Project Title D. Road Name or Number E. Begin & End Termini F. Project Description	B. STIP ID G. Structure ID	Hearii	Adopted	Amendment	Resolution No.	Improvement Type	Utility Codes
08		WA-01254					15	
	SOUTH SHORE ROAD (GUEMES ISLAND) PE							
	19000							
	0.20 to 1.56							
	Preliminary Engineering to relocate/reconstruct due to bluff erosion at numerous locations along the bluff.							

Funding								
Status	Phase	Phase Start Year (YYYY)	Federal Fund Code	Federal Funds	State Fund Code	State Funds	Local Funds	
Р	PE	2018		0		0	75,000	
Totals				0		0	75,000	

Expenditure Schedule									
Phase	1st	2nd	3rd	4th	5th & 6th				
PE	75,000	0	0	0	0				
Totals	75,000	0	0	0	0				



Page 36



Agency: Skagit Co.

County: Skagit

Priority Number

MPO/RTPO: SCOG

co	G Y Inside		N Outs	ide				
	A. PIN/Project No. C. Project Title D. Road Name or Number E. Begin & End Termini F. Project Description	B. STIP ID G. Structure ID	Hearing	Adopted	Amendment	Resolution No.	Improvement Type	
	SOUTH SKAGIT HIGHWAY (Fish Habitat Improvement)	WA-06298					01	
	17.00 to 20.00							
	Study to determine the feasibility to realign South Skagit Highway to improve fish habitat and improve bridge maintenance issues at Mill Creek Bridge. PE/Planning started in 2014 with SRFB funding by Seattle City Light - \$248,200							

Funding
Funding

Functional Class

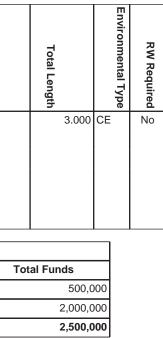
07

F	unding								
	Status	Phase	Phase Start Year (YYYY)	Federal Fund Code	Federal Funds	State Fund Code	State Funds	Local Funds	
	Р	RW	2019		0	OTHER	500,000	0	
	Р	CN	2021		0	OTHER	2,000,000	0	
Γ				Totals	0		2,500,000	0	1

#### **Expenditure Schedule**

Phase	1st	2nd	3rd	4th	5th & 6th		
RW	0	500,000	0	0	0		
CN	0	0	0	2,500,000	0		
Totals	0	500,000	0	2,500,000	0		

Report Date: August 21, 2017



Utility Codes

Page 37



Agency: Skagit Co.

County: Skagit

MPO/RTPO: SCOG

Y Inside

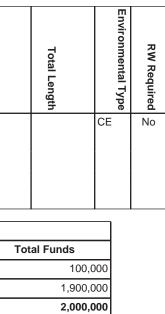
N Outside

Functional Class	y Numb	A. PIN/Project No. C. Project Title D. Road Name or Number E. Begin & End Termini F. Project Description G		Hearing	Adopted	Amendment	Resolution No.	Improvement Type	Utility Codes
07			WA-01225					08	
		THOMAS CREEK BRIDGE (OLD HWY 99 N)							
		50510							
		2.90 to 2.95							
		Replace Thomas Creek Bridge	40113						

Funding	funding									
Status	Phase	Phase Start Year (YYYY)	Federal Fund Code	Federal Funds	State Fund Code	State Funds	Local Funds			
Р	PE	2019	BR	90,000		0	10,000			
Р	CN	2020	BR	1,500,000		0	400,000			
			Totals	1,590,000		0	410,000			

#### Expenditure Schedule

			-		
Phase	1st	2nd	3rd	4th	5th & 6th
PE	0	100,000	0	0	0
CN	0	0	1,900,000	0	0
Totals	0	100,000	1,900,000	0	0



Page 38



**Resolution No.** 

Improvement Type

13

Utility Codes

Agency: Skagit Co.

County: Skagit

Priority

MPO/RTPO: SCOG

Functional 09

Y Inside

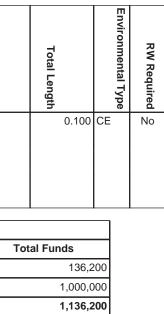
	N Outs	ide		
B. STIP ID	Hearii	Adopte	Amendmen	

ority Number	A. PIN/Project No. C. Project Title D. Road Name or Number E. Begin & End Termini F. Project Description	B. STIP ID G. Structure ID	Hearing	Adopted	Amendment	
		WA-08577				Γ
	UPPER FINNEY CREEK BRIDGE (Strengthening)					
	06120					
	4.60 to 4.70					
	Strengthen the Bridge to add "Load Capacity".	08050200				

Funding								
Status	Phase	Phase Start Year (YYYY)	Federal Fund Code	Federal Funds	State Fund Code	State Funds	Local Funds	
Р	PE	2018	Discretionary - PLH	120,000		0	16,200	
Р	CN	2019	Discretionary - PLH	865,000		0	135,000	
			Totals	985,000		0	151,200	

	Expenditure	Schedule
--	-------------	----------

•					
Phase	1st	2nd	3rd	4th	5th & 6th
PE	136,200	0	0	0	0
CN	0	1,000,000	0	0	0
Totals	136,200	1,000,000	0	0	0



Page 39



Agency: Skagit Co.

County: Skagit

MPO/RTPO: SCOG

Y Inside

Ν	Outside		

Functional Class	y Numb	A. PIN/Project No. C. Project Title D. Road Name or Number E. Begin & End Termini F. Project Description	B. STIP ID G. Structure ID	Hearii	Adopted	Amendment	Resolution No.	Improvement Type	Utility Codes
00	71		WA-01265					26	
		GUEMES FERRY BOAT REPLACEMENT OR OVERHAUL/MODIFICATIONS							
		NA							
		NA to NA							
		Replace the current Guemes Island Ferry or overhaul/modify as needed to meet present and future needs of the ferry service.							

Funding								
Status	Phase	Phase Start Year (YYYY)	Federal Fund Code	Federal Funds	State Fund Code	State Funds	Local Funds	
S	PE	2018	FBP	798,588		0	1,201,412	
Р	CN	2019	Discretionary	7,000,000	CRAB	10,000,000	1,000,000	
			Totals	7,798,588		10,000,000	2,201,412	

Expenditure Schedule										
Phase	1st	2nd	3rd	4th	5th & 6th					
PE	780,000	821,000	0	0	0					
CN	0	4,420,815	13,262,443	0	0					
Totals	780,000	5,241,815	13,262,443	0	0					

	Federal Funds	State Funds	Local Funds	Total Funds
Grand Totals for Skagit Co.	52,506,315	44,961,422	19,673,546	117,141,283

Report Date: August 21, 2017

